PLANNING SUB COMMITTEE

Tuesday, 8th June, 2021, 7.00 pm - Tottenham Green Leisure Centre, 1 Philip Lane, Tottenham N15 4JA

The meeting will also be live streamed – to watch, click here

Members: Councillors Sarah Williams (Chair), Sheila Peacock (Vice-Chair), Gina Adamou, Dhiren Basu, Luke Cawley-Harrison, Peter Mitchell, Reg Rice, Viv Ross, Yvonne Say, Emine Ibrahim and Liz Morris

Quorum: 3

1. FILMING AT MEETINGS

Please note this meeting may be filmed or recorded by the Council for live or subsequent broadcast via the Council's internet site or by anyone attending the meeting using any communication method. Although we ask members of the public recording, filming or reporting on the meeting not to include the public seating areas, members of the public attending the meeting should be aware that we cannot guarantee that they will not be filmed or recorded by others attending the meeting. Members of the public participating in the meeting (e.g. making deputations, asking questions, making oral protests) should be aware that they are likely to be filmed, recorded or reported on. By entering the meeting room and using the public seating area, you are consenting to being filmed and to the possible use of those images and sound recordings.

The Chair of the meeting has the discretion to terminate or suspend filming or recording, if in his or her opinion continuation of the filming, recording or reporting would disrupt or prejudice the proceedings, infringe the rights of any individual, or may lead to the breach of a legal obligation by the Council.

2. PLANNING PROTOCOL

The Planning Committee abides by the Council's Planning Protocol 2017. A factsheet covering some of the key points within the protocol as well as some of the context for Haringey's planning process is provided alongside the agenda pack available to the public at each meeting as well as on the Haringey Planning Committee webpage.

The planning system manages the use and development of land and buildings. The overall aim of the system is to ensure a balance between enabling development to take place and conserving and protecting the environment and local amenities. Planning can also help tackle climate change and overall seeks to create better public places for people to live,



work and play. It is important that the public understand that the committee makes planning decisions in this context. These decisions are rarely simple and often involve balancing competing priorities. Councillors and officers have a duty to ensure that the public are consulted, involved and where possible, understand the decisions being made.

Neither the number of objectors or supporters nor the extent of their opposition or support are of themselves material planning considerations.

The Planning Committee is held as a meeting in public and not a public meeting. The right to speak from the floor is agreed beforehand in consultation with officers and the Chair. Any interruptions from the public may mean that the Chamber needs to be cleared.

3. APOLOGIES

4. URGENT BUSINESS

The Chair will consider the admission of any late items of urgent business. Late items will be considered under the agenda item where they appear. New items will be dealt with at item 13 below.

5. DECLARATIONS OF INTEREST

A member with a disclosable pecuniary interest or a prejudicial interest in a matter who attends a meeting of the authority at which the matter is considered:

(i) must disclose the interest at the start of the meeting or when the interest becomes apparent, and

(ii) may not participate in any discussion or vote on the matter and must withdraw from the meeting room.

A member who discloses at a meeting a disclosable pecuniary interest which is not registered in the Register of Members' Interests or the subject of a pending notification must notify the Monitoring Officer of the interest within 28 days of the disclosure.

Disclosable pecuniary interests, personal interests and prejudicial interests are defined at Paragraphs 5-7 and Appendix A of the Members' Code of Conduct

6. MINUTES

To confirm and sign the minutes of the Planning Sub Committee held on 19 April 2021.

Minutes to follow

7. PLANNING APPLICATIONS

In accordance with the Sub Committee's protocol for hearing representations; when the recommendation is to grant planning permission, two objectors may be given up to 6 minutes (divided between them) to make representations. Where the recommendation is to refuse planning permission, the applicant and supporters will be allowed to address the Committee. For items considered previously by the Committee and deferred, where the recommendation is to grant permission, one objector may be given up to 3 minutes to make representations.

8. HGY/2021/1043 - TOTTENHAM HOTSPUR FOOTBALL CLUB, 748 HIGH ROAD N17 0AP - THE COMMUNITY HEALTH BUILDING (PAGES 1 - 40)

Proposal: Application for the approval of reserved matters relating to the scale of Plot 6 'The Community Health Building' of planning permission HGY/2015/3000 granted on 15.04.2016 for the demolition of the existing stadium and the phased redevelopment of the site to provide a new stadium, hotel, Tottenham Experience; sports centre ('The Extreme Sports Building'); community and / or office uses; housing; health centre ('The Community Health Building'); and associated works.

Recommendation: GRANT

9. HGY/2021/1039 - TOTTENHAM HOTSPUR FOOTBALL CLUB, 748 HIGH ROAD N17 0AP - 'THE EXTREME SPORTS BUILDING' (PAGES 41 - 80)

Proposal: Application for the approval of reserved matters relating to the scale of Plot 4 'The Extreme Sports Building' of planning permission HGY/2015/3000 granted on 15.04.2016 for the demolition of the existing stadium and the phased redevelopment of the site to provide a new stadium, hotel, Tottenham Experience; sports centre ('The Extreme Sports Building'); community and / or office uses; housing; health centre ('The Community Health Building'); and associated works.

Recommendation: GRANT

10. HGY/2021/0723 - 551B HIGH ROAD N17 6SB - CAFE/COMMUNITY HUB (PAGES 81 - 164)

Proposal: Proposed part-demolition of, and first floor extension to the existing building (551B High Road) and erection part 3 and 4 storey extensions to deliver flexible workspaces (Use Class E(g)(i) above a new ground floor café/community hub (Use Class E(b) F1(a) and F2(b)) with creation of two new community yard spaces and associated cycle storage.

Recommendation: GRANT

11. UPDATE ON MAJOR PROPOSALS (PAGES 165 - 178)

To advise of major proposals in the pipeline including those awaiting the issue of the decision notice following a committee resolution and subsequent signature of the section 106 agreement; applications submitted and awaiting determination; and proposals being discussed at the pre-application stage.

12. APPLICATIONS DETERMINED UNDER DELEGATED POWERS (PAGES 179 - 234)

To advise the Planning Committee of decisions on planning applications taken under delegated powers for the period 05/04/2021 and 21/05/2021.

13. NEW ITEMS OF URGENT BUSINESS

To consider any items admitted at item 4 above.

14. DATE OF NEXT MEETING

5 July 2021

Emma Perry, Principal Committee Co-ordinator Tel – 020 84893427 Fax – 020 8881 5218 Email: emma.perry@haringey.gov.uk

Fiona Alderman Head of Legal & Governance (Monitoring Officer) River Park House, 225 High Road, Wood Green, N22 8HQ

Friday, 28 May 2021

Page 1

Agenda Item 8

Planning Sub Committee - 8 June 2021

REPORT FOR CONSIDERATION AT PLANNING SUB-COMMITTEE

1. APPLICATION DETAILS

Reference No: HGY/2021/1043 Ward: Northumberland Park

Address: Tottenham Hotspur Football Club 748 High Road N17 0AP

Proposal: Application for the approval of reserved matters relating to the scale of Plot 6 'The Community Health Building' of planning permission HGY/2015/3000 granted on 15.04.2016 for the demolition of the existing stadium and the phased redevelopment of the site to provide a new stadium, hotel, Tottenham Experience; sports centre ('The Extreme Sports Building'); community and / or office uses; housing; health centre ('The Community Health Building'); and associated works.

Applicant: Mr Richard Serra, Meldene Ltd

Ownership: Private

Case Officer Contact: Neil McClellan

Date received: 09/04/2021

Plans and documents: See Appendix 1(List of plans and application documents).

2. SUMMARY OF KEY REASONS FOR RECOMMENDATION

The application site forms part of the ongoing phased redevelopment of the former White Hart Lane Stadium and the land around it, granted planning permission by Haringey in 2016.

The current reserved matters application forms an important phase of the ongoing redevelopment of the stadium site and will contribute to the regeneration of the wider area. It will provide a 2500 m² new health care facility for the local community. This will help secure the additional health care provision needed to support the area's planned growth in population.

3. RECOMMENDATION

- 3.1 That the Committee resolve to GRANT planning permission and that the Head of Development Management or the Assistant Director Planning, Building Standards and Sustainability is authorised to issue the planning permission and impose conditions and informatives.
- 3.2 Conditions Summary (the full text of recommended conditions is contained in Section 13 of this report):
 - 1. Approved Drawings
 - 2. Reserved Matters Time Limit
 - 3. Construction Environmental Management Plan
 - 4. Air Quality Dust Management Plan
 - 5. Construction Waste Management Plan
 - 6. Construction Hours
 - 7. Lighting
 - 8. Waste and Refuse
 - 9. Green/Brown Roof
 - 10. Cooling Demand
 - 11. Business and Community Liaison Construction Group
 - 12. Conformity with Environmental Statement
 - 13. Materials Boards
 - 14. Flood Risk Management
 - 15. Drainage
 - 16. Plant Noise
 - 17. Plant and Machinery
 - 18. Carbon Savings
- 3.3 Informatives Summary (the full text of recommended conditions is contained in Section 12 of this report).
 - 1. Original Planning Permission
 - 2. Co-operation
 - 3. Numbering and naming of new development
 - 4. Sprinkler installation
 - 5. Community Infrastructure Levy

CONTENTS

- 4. PROPOSED DEVELOPMENT AND SITE LOCATION DETAILS
- 5. RELEVANT PLANNING HISTORY
- 6. PLANNING BACKGROUND
- 7. CONSULTATION RESPONSE
- 8. LOCAL REPRESENTATIONS
- 9. MATERIAL PLANNING CONSIDERATIONS
- 10. OTHER MATTERS
- 11. CONCLUSIONS
- 12. COMMUNITY INFRASTRUCTURE LEVY
- 13. RECOMMENDATION

APPENDICES:

- Appendix 1 List of plans and application documents
- Appendix 2 Neighbour, internal and external consultation responses
- Appendix 3 Plans and images

4. PROPOSED DEVELOPMENT AND LOCATION DETAILS

4.1 **Proposed development**

- 4.1.1 The National Planning Practice Guidance (NPPG) states that Reserved Matters are those aspects of a proposed development which an applicant can choose not to submit with an outline planning application, (i.e. they can be 'reserved' for later determination). These are 'Access', 'Appearance', 'Landscaping', 'Layout' and 'Scale'.
- 4.1.2 The proposal seeks approval of reserved matters relating to the 'appearance' of Plot 6 'The Community Health Building', a structure with a maximum height of 21.0 m, over three floors, providing up to 2500 m² of health care use (formerly the D1 Use Class but now part of the new E Use Class), pursuant to the hybrid planning permission (Ref. HGY/2015/3000) for the redevelopment approved on 15th April 2016 for the demolition of the existing stadium and the phased redevelopment of the site to provide a new stadium, hotel, Tottenham Experience; sports centre ('The Extreme Sports Building'); community and / or office uses; housing; health centre ('The Community Health Building'); and associated works.
- 4.1.3 This reserved matters application does not seek permission in respect to the principle of development, the land use, the scale of the building, the amount of floor space, layout, access arrangements or landscaping which were all approved as part of the outline planning permission granted for Plot 6 under HGY/2015/3000. Under that permission only appearance was reserved for later consideration. It must be in accordance with the outline consent to which it relates including any indicative masterplan, parameter plans, design guidance, conditions and s.106 obligations.
- 4.1.4 This reserved matters application has been informed by the development specification, the indicative masterplan, the parameter plans and design codes established by the hybrid consent and its outline planning requirements.

Proposal Location

4.1.5 The proposed development is for Plot 6 of the approved masterplan, which is located in the north eastern corner of the wider masterplan site, with a frontage onto Worcester Avenue. The site currently acts as the delivery and service yard for the stadium, with access via Sainsbury's service yard. It will continue to do so

with the 2 floors of the health centre being built over the yard. Vehicle access to the yard will continue to be via Sainsbury's service yard.

Compliance with Hybrid Consent – Reference HGY/2015/3000

4.1.6 The Health Centre Building development complies fully with the outline requirements of the Hybrid consent – HGY/2015/3000 including the approved parameter plans and design guidance. The appearance of the development under consideration is consistent with these requirements.

4.2 Site and Surroundings

Application site

4.2.1 Plot 6 of the indicative masterplan approved as part of the hybrid consent – HGY/2015/3000 is located to the north east of the new stadium. It will have a frontage on to Worcester Avenue and an additional entrance onto the north podium and Lilywhite. It will be located next to the terraced housing at the northern end of Worcester Avenue.

Wider development site

- 4.2.2 The wider development site consists of approximately 8.97 hectares of land located around the new Tottenham Stadium. The site is bounded by Park Lane to the south, Tottenham High Road, to the west, Worcester Avenue to the east and Lilywhite House to the north.
- 4.2.3 The Public Transport Accessibility Level (PTAL) for the site ranges from 3 (moderate accessibility) on the eastern side to 5 (good accessibility). Bus service No's 149, 259, 279, 349 and W3 pass the site frontage along the High Road. The site lies within the Tottenham North CPZ and the much larger the Tottenham Event Day CPZ. Sainsbury operate a large customer car park on Northumberland Avenue. Northumberland Park station is approximately 750m east of the site and White Hart Lane station is approximately 200m west of the site.
- 4.2.4 Immediately to the east of Worcester Avenue is Northumberland Park Community Secondary School and Saint Paul and All Hallows Church of England Infant and Junior Schools. Immediately to the west of High Road lies St Francis

de Sales Roman Catholic infant and junior school and further west is the Lancastrian Primary School.

4.2.5 The area to the west of the Stadium forms part of the proposed NT5 High Road West site allocation in the emerging Tottenham Area Action Plan DPD.

5. RELEVANT PLANNING HISTORY

5.1 Stadium redevelopment scheme

- 5.1.1 The current stadium redevelopment scheme, reference HGY/2015/3000 was granted hybrid planning permission on the 15 April 2016 it comprises the now completed new 61,000 seat stadium and Tottenham Experience and the as yet unbuilt phases Plots 3 to 6. This current application is for the reserved matters relating to Plot 4 'The Extreme Sports Building'.
- 5.1.2 Listed building consent was also granted, reference HGY/2015/3001, for works to the Grade II Listed Warmington House to allow it to be incorporated into the Tottenham Experience building.
- 5.1.3 All conditions relevant to the completed elements of the hybrid permission have been complied with.

6. PLANNING BACKGROUND

6.1 Planning designations

- 6.1.1 The site forms part of the wider strategic regeneration area designated in the new 2021 London Plan as the Upper Lee Valley Opportunity Area. It is designated a Growth Area in the Haringey Local Plan: Strategic Policies 2013-2026 (with Alterations 2017).
- 6.1.2 The application site also has a site allocation (NT7) in Haringey's Tottenham Area Action Plan DPD (adopted 2017). The proposed allocation is for the redevelopment of the existing stadium (completed), and the introduction of residential, commercial, education, community, leisure and hotel uses, and improved public realm across the site. It states the Council will support a mix of leisure uses around Tottenham Stadium to ensure it is a destination on match and non-match days.

Page 7

- 6.1.3 At the time of the original hybrid application, the western edge of the wider development site was located in the North Tottenham/Tottenham High Road Conservation Area. Since that application was granted this stretch of the conservation area has been de-designated. The Grade II Listed Building located on the site's High Road frontage has been retained and incorporated into the Tottenham Experience development.
- 6.1.4 Local and strategic planning policy supports the regeneration of the wider development site for the creation of employment, residential, retail, educational, community, leisure and hotel uses. It promotes development that will contribute to making the area a wider commercial and visitor destination.

6.2 Hybrid Planning Permission

- 6.2.1 The detailed element of the hybrid consent granted permission in full for the demolition of the existing stadium and club shop, three locally listed buildings (746, 748 and 750 High Road), and a terrace of seven houses (20 to 32 (evens) Worcester Avenue and the construction of the following:
- 6.2.2 The detailed element of the hybrid consent granted permission in full for the demolition of the existing stadium and club shop, three locally listed buildings (746, 748 and 750 High Road), and a terrace of seven houses (20 to 32 (evens) Worcester Avenue and the construction of the following:
 - Plot 1 A new 61,000 seat stadium and surrounding public realm works.
 - Plot 2 'The Tottenham Experience', a multi-use building incorporating the Grade II Listed Warmington House and comprising the club megastore, stadium ticket office, museum, club cinema, café, stadium tour and 'Skywalk' reception area.
 - Plot 3 A 22-storey hotel comprising 180 bedrooms and 49 serviced apartments.
- 6.2.3 Outline planning permission was granted for the following:
 - Plot 4 The Extreme Sports building (Class D2) providing up to 2500 m² of floor space in a structure up to a maximum height of 51.2 metres. Detailed approval was granted for matters relating to "access" and "layout", with matters relating to "appearance" and "scale" reserved. (Application relating to "scale" submitted concurrently with this application Ref HGY/2021/1039)

- Plot 5 Residential development and flexible community/office space (Class D1/B1) comprising 4 residential towers (2 blocks up to 16 storeys (69m) in height above podium level; 1 block up to 24 storeys (96m) in height above podium level; and 1 block up to 32 storeys (123m) in height above podium level) providing a maximum residential floor space of 49,000 m² or a maximum of 585 units, and the construction of 4,000 m² flexible community (Class D1)/office (Class B1) floorspace in the lower floors of the podium below the residential blocks in the SE corner of the site. Detailed approval was granted for matters relating to "access", "layout" and "scale", with matters relating to "appearance" and "landscape" reserved.
- Plot 6 The Community Health Building (Class D1). Detailed approval was granted for matters relating to "access", "layout" and "scale" with only matters relating to "appearance" reserved. (The subject of this application)
- 6.2.4 The application was accompanied by an Environmental Impact Assessment.
- 6.2.4 The permission is subject to a Section 106 Agreement and a series of planning conditions including parameter plans and design codes which control the form and implementation of the redevelopment of the site, including the outline components, a part of which is under consideration.

Section 106 provisions

- 6.2.5 The key Section 106 obligations relevant to the Health Centre Development include:
 - Travel Plan and Cycling Strategy.
 - Required to submit and have approved by the Council a travel plan and a cycling strategy prior to the occupation of the Health Centre and not to occupy or permit occupation of the centre other than in compliance with the approved travel plan and cycling strategy.
 - Energy.
 - To work with the Council in exploring the feasibility of creating a district energy network to serve the Health Centre.
 - Ensure the centre is capable of being connected to a district energy network and that its heating and hot water requirements are capable of being met by that connection.
 - Subject to technical and financial feasibility to connect the Health Centre to the energy network.

- Prior to the commencement of the Health Centre Development, to submit an energy statement for the centre.
- If the wider development implements its own energy centre and heat distribution network, the Health Centre is required to connect to it.
- Employment & Training.
 - Prior to the start of construction of the Health Centre the developer is required to submit to the Council for its approval an employment and skills strategy for the construction phase of the Health Centre, and to carry out the development in accordance with the approved strategy.
 - Prior to the occupation of the Health Centre the developer is required to submit to the Council for its approval an employment and skills strategy for the occupation phase of the Extreme Sports Centre, and not to occupy or allow occupation of the centre other than in accordance with the approved strategy.
- Business Opportunities.
 - To work with the Council in supporting and promoting local business and attracting new business to Tottenham.
 - To advertise supply chain opportunities arising from the Health Centre development to local businesses in the boroughs of Haringey and Enfield.
 - To hold four workshops per year for three years from the commencement of the Health Centre development in accordance with a programme to be agree with the Council to advertise and inform local businesses on how to obtain contracts arising from the centre's development.
- Service and Delivery Plan.
 - Prior to the occupation of the Health Centre the developer is required to submit to the Council for its approval a service and delivery plan, and not to occupy or allow occupation of the centre other than in accordance with the approved plan.
- Considerate Constructors.

6.3 Matters already approved

6.3.1 In relation to Plot 6, the principle of development, the land use, the amount of floor space, the scale of the building, its layout, access arrangements and landscaping have all been approved as part of the outline planning permission granted for Plot 6 under HGY/2015/3000.

6.4 Matters to be approved

Page 10

6.4.1 Under the outline permission for Plot 6 appearance was reserved for later consideration. The current application seeks consent for scale only. The final appearance of the building will be the subject of a separate further reserved matters application.

7. CONSULTATION RESPONSE

7.1 The following were consulted regarding the application:

Internal:

- LBH Design Officer
- LBH Conservation Officer
- LBH Regeneration
- LBH Transportation
- LBH Health in all Policies
- LBH NHS

External:

- Greater London Authority
- Environment Agency
- Historic England
- Tottenham Conservation Area Advisory Committee
- Tottenham Civic Society
- 7.2 The following responses were received:

Internal:

- LBH Transportation Group The proposal is acceptable in transport terms, providing all relevant planning obligations and conditions relating to transport remain binding as part of any planning consent.
- LBH Design Officer Supportive of proposals.
- LBH Regeneration No objections received.
- LBH Conservation No objection received.

External:

- Historic England No objection.
- Environment Agency No objection.
- 7.3. A summary of comments from internal and external consultees responding to the consultation exercise is contained in Appendix 2.

8. LOCAL REPRESENTATIONS

- 8.1 The following were consulted:
 - 450 neighbouring properties
 - 1 site notice erected close to the site
 - Press notice
- 8.2. The number of representations received from neighbours, local groups etc in response to notification and publicity of the application were as follows:
 - No of individual responses: 1 (which include a petition see below)
 - Objecting: 0
 - Supporting: 0
 - Others: 1
- 8.3. The main issues raised in representations from adjoining occupiers are summarised below:

Other:

- A petition from the Worcester Avenue Residents Association signed by the occupiers of 11 properties has been received stating that while they do not object to the proposal they would like to express the following comments:
- No construction traffic should use Worcester Avenue at any time.
- Construction work should take place between 08:00 and 18:00 Monday to Saturday and between 10:00 and 18:00 on Sundays.
- No vehicles to be left overnight in Worcester Avenue.
- The barriers between Worcester Avenue and Paxton Lane to be kept closed at all times. No traffic (other than emergency vehicles should be allowed to pass through the gates to access Northumberland Avenue or vice versa. This should apply not just to construction traffic but also to deliveries to the stadium.
- The stadium's coach park should be accessed from Park Lane and not Worcester Avenue.
- The comments state that the residents of Worcester Avenue suffered from heavy traffic during and after the construction of the stadium. It wasn't until they approached THFC directly that the problem stopped. They do not wish this to change as a result of any new construction.

Planning Sub-Committee Report

8.4 Officer comments in response the matters raised by neighbouring occupiers can be found in Appendix 2.

9. MATERIAL PLANNING CONSIDERATIONS

9.1. Background

9.1.1. As has already been stated the Hybrid Planning consent – HGY/2015/3000 granted outline planning permission for the development of Plot 6 of the indicative masterplan to provide the 'Community Health Centre', a building providing up to 2500 m² of health care use (now E Use Class). Permission was granted for a structure up to a maximum height of 21 metres above ground level. Detailed approval was granted for matters relating to "scale", "access", "layout" and "landscaping" with matters relating to "appearance" reserved. All matters relating to the use, the maximum amount of floor space, the scale of the building, its transport impacts, energy and sustainability, drainage, noise, pollution and air quality in relation to Plot 6 have been approved at outline stage subject to any relevant conditions and s106 obligations. These requirements of the outline permission will continue to apply to this phase of the development. They have been listed at the beginning of this report and set out in full in Section 13.

9.2 Appearance

Hybrid planning consents requirements

9.2.1 As indicated previously, the hybrid consent granted outline planning permission for the quantum of development to be delivered by Plot 6. The detailed and outline elements of the scheme set out the amount of floor space, its use and the maximum height of the building. The scale of the building – its exact shape, size and massing in relation to the site boundaries were also approved at outline stage. All the remains to be considered is the exterior treatment of the building's envelope.

Proposals

9.2.2 The Health Centre building will sit within an unusual context between a 1930's residential terrace, Lilywhite House and the new stadium. It will sit within the streetscape as an intermediary between the terrace and the stadium.

- 9.2.3 The building will be sited above the stadium service and delivery yard. Vehicle access to the goods yard will continue to be via Sainsbury's good yard. The Health Centre building will conceal the back of house facilities of Sainsbury's, the stadium goods yard and the back door to the stadium. This will provide a more attractive frontage to the street and to the podium public realm.
- 9.2.4 Most of the street level element of the building will be a screen in front of the yard. However, a lift and stair core to serve the health centre will drop down from above providing a visitor entrance onto Worcester Avenue and some activity at street level. At podium level a second entrance and reception to the health centre will be provided to allow stair and lift access offering an alternative for visitors arriving to the health centre from the High Road.
- 9.2.5 The building steps up in scale from the neighbouring two storey terrace. Its front façade facing Worcester Avenue holds the street frontage of the adjoining residential terrace before curving away to reveal the sweep of steps that link the street level to the stadium podium.
- 9.2.6 The outer skin is a powder coated, louvered metal exoskeleton. At street level the slatted treatment allows for ventilation to the service yard while providing visual screening. At the upper levels this external screen will offer a buffer of privacy to the offices and treatment rooms while still allowing natural light to penetrate. At roof level the screen will wrap over the rooftop plant to help to conceal the plant while still allowing adequate ventilation.
- 9.2.7 The slatted screen will be white to link to Lilywhite House, and the white render of the terraced houses. It will give the surface of the building visual depth, light and shadow, giving it a façade similar manner to the perforated metal skin of the stadium. The roof, which will be visible from the adjacent building, will have a combination of the slatted louvres to screen the plant areas, ecological green roof and accessible terraces from the accommodation below.
- 9.2.8 The details presented in this reserved matter application in relation to the proposed appearance of the development are acceptable and comply with the design principles and design codes established by the hybrid consent. The proposed building will deliver a high-quality and attractive piece of townscape in this prominent part of the masterplan.
- 9.2.9 The proposed building is therefore considered to meet the requirements of DMDPD Policy (2015) DM1 'Delivering High Quality Design' which states that

development proposals should relate positively to their locality. The final appearance of the building is also considered to comply with Local Plan (2017) Policy SP11 that requires development to be of the highest standard of design that respects its local context and to contribute to the creation and enhancement of Haringey's sense of place and identity, requirements echoed by Policies D3 'Optimising site capacity through the design-led approach' and D4 'Delivering good design' of the London Plan (2021).

- 9.2.10 The details presented in the reserved matters submission relating to the appearance of the Health Centre building are acceptable and compliant with the parameters established by the hybrid consent.
- 9.2.11 The Quality Review Panel's response to the hybrid application were taken into account when granting outline planning permission for Plot 6 and the Health Centre building. Following its final review on 21 October 2015, the panel had the following comments to make with respect to the appearance of the building:
 - Careful consideration of the entrances is required as the use of the building is public facing. The panel would welcome a more visible and accessible entrance at street level.
 - The panel supports the scale of the community health building, and welcomes the stepping-down of the massing to the neighbouring buildings.
 - The panel understands that more detailed design will be undertaken when a specific user for the building has been found, and would welcome the opportunity to comment on the detailed proposals.
- 9.2.12 The Quality Review Panel's response to the hybrid application with respect to the appearance of the ere taken into account when granting outline planning permission for Plot 6. Their concerns regarding creating a more active frontage onto Worcester Avenue by creating a visitor entrance at street level were taken into account through revisions to the Hybrid Scheme which are carried through in to this proposal. Given that most matters relating to the Community Health building were approved at outline stage, officers did not feel the exterior treatment of the building under consideration in this application would benefit from further input from the QRP.

10. Other matters

10.1 Petition from Worcester Avenue Resdients Association.

Page 15

- 10.1.1 A petition from the Worcester Avenue Residents Association signed by the occupiers of 11 properties has been received stating that while they do not object to the proposal they would like to express the following comments:
 - No construction traffic should use Worcester Avenue at any time.
 - Construction work should take place between 08:00 and 18:00 Monday to Saturday and between 10:00 and 18:00 on Sundays.
 - No vehicles to be left overnight in Worcester Avenue.
 - The barriers between Worcester Avenue and Paxton Lane to be kept closed at all times. No traffic (other than emergency vehicles should be allowed to pass through the gates to access Northumberland Avenue or vice versa. This should apply not just to construction traffic but also to deliveries to the stadium.
 - The stadium's coach park should be accessed from Park Lane and not Worcester Avenue.
 - The comments state that the residents of Worcester Avenue suffered from heavy traffic during and after the construction of the stadium. It wasn't until they approached THFC directly that the problem stopped. They do not wish this to change as a result of any new construction.
- 10.1.2 The transport and construction impacts of the development were assessed and considered acceptable within the limitations of the indicative masterplan, the parameter plans and design codes established by the hybrid consent and its outline planning requirements. That permission includes a number of conditions and legal obligations to mitigate the transport impacts during the construction and eventual occupation of each phase of the development. These conditions and obligations will apply to Plot 6 and are set out in this report. They include the following conditions:
 - Submission of an Air Quality and Dust Management Plan for Plot 6 to protect the environment and amenities of the locality. (Condition 4, in Section 13 of this report).
 - A condition on construction hours restricting all demolition, deliveries and building works associated with the development construction of the Plot 6 development to be carried out only between the hours of 08:00-20:00 unless otherwise agreed in writing by the Council. (Condition 6, in Section 13 of this report).

- Page 16
- A condition requiring that for the duration of the construction phase of development and for five years after the first occupation of the Stadium whichever is the later the Applicant will establish and maintain a Business and Community Liaison Construction Group to meet every 2 months for the duration of development works. Officers will expect the liaison group to resume prior to any new contraction work taking place. (Condition 11, in Section 13 of this report).
- 10.1.3 In addition, the following s106 obligations will apply to all future phases of construction:
 - Prior to the occupation of the Community Health Centre the developer is required to submit to the Council for its approval a service and delivery plan, and not to occupy or allow occupation of the centre other than in accordance with the approved plan.
 - Submission of a Construction Environmental Management Plan for Plot 6 to ensure there are no adverse impacts on the free flow of traffic on local roads and to safeguard the amenities of the area. (Condition 3, in Section 13 of this report).
- 10.1.4 Given the scale and complexity of the development that has already been carried out the, officers feel that in the main these measures have proved successful in mitigating the environmental and amenity impacts of the works. It is regrettable that these measures were not able to prevent the problems experienced by the Worcester Avenue residents. It is noted that since the residents approached the club these problems have been resolved. Officers are confident that with the conditions and obligations summarised above there will be no repeat of these issues.

10.2 Conservation Area

10.2.1 The impacts of the masterplan development on the Tottenham High Road Conservation and other heritage assets within or close to the site were assessed as being acceptable in granting the hybrid consent. The proposed scale of the building under consideration complies with the limitations and parameters approved at outline stage and as such the impact of the Community Health Centre remains acceptable in terms of its impact on local heritage assets.

- 10.2.2 In approving the hybrid consent, the Council's overall assessment was that the masterplan development as a whole would cause substantial harm to the setting of the Tottenham High Road Conservation Area, but this harm was outweighed substantial public benefits of the scheme. In making this assessment, great weight was given to the preservation or enhancement of affected heritage assets as per the Council's statutory requirement.
- 10.2.3 With the demolition of the locally listed buildings within the masterplan site, the incorporation of the Grade II listed Warmington House into the Tottenham Experience and the de-designation of the North Tottenham/Tottenham High Road Conservation Area in front of the completed Stadium Phase of the development, the area has already absorbed the majority of the negative impact on heritage assets arising from the scheme set out in the report. Give these changes to the site and surrounding area, any remaining impact on heritage from the implementation of the remaining phases of the masterplan development would be minor in nature and the harm less than substantial and more than outweighed by the overall public benefit of the masterplan development.

10.3 Climate Change

10.3.1 A number of conditions and section 106 obligations relating to climate change mitigation and adaptation strategies were attached to the Hybrid consent. They include:

S106 Legal Obligations

- To work with the Council in exploring the feasibility of creating a district energy network to serve the Health Centre.
- Ensure the centre is capable of being connected to a district energy network and that it's heating and hot water requirements are capable of being met by that connection.
- Subject to technical and financial feasibility to connect the Health Centre to the energy network.
- Prior to the commencement of the Health Centre Development, to submit an energy statement for the centre.
- If the wider development implements its own energy centre and heat distribution network, the Health Centre is required to connect to it.

Conditions

- Page 18
- **Cooling Demand:** Further information shall be provided on the cooling demand together with an overheating strategy (complying with CIBSE TH49) and the submission of detailed thermal modelling for Plot 6 shall be submitted and approved by the Council prior to the commencement of development on Plot 6. (Condition 10, in Section 13 of this report).
- **Carbon Savings:** Further details of how the carbon savings for the development have been calculated shall be submitted to and approved by the Council prior to the submission of the final reserved matters application. (Condition 19, in Section 13 of this report).
- 10.3.2 The above conditions and obligations are to ensure that the carbon saving targets set out in the Energy Strategy approved for the development as a whole as part of the Hybrid consent are achieved. The strategy proposes, connection of the development into the Haringey district heating network and the employment of sustainable design practices and strategies to reduce cooling demand and overheating risk. The 22% CO2 reduction compared to a Part L 2013 gas-boiler TER baseline that the strategy is estimated to achieve was considered the greatest result feasible within the context of the development.

11. CONCLUSIONS

- 11.1 The proposed development presented in this reserved matters application complies with the approved development specification, parameter plans and necessary elements of the design codes established by the hybrid consent.
- 11.2 The height and extent of the proposed building falls within the parameters defined by the hybrid scheme.
- 11.3 The reserved matter associated with the appearance of the Plot 6 building is therefore considered acceptable.
- 11.4 In determining this planning application, the Council is required to have regard to its obligations under equalities legislation including obligations under the Equality Act 2010. In carrying out the Council's functions due regard must be had, firstly to the need to eliminate unlawful discrimination, and secondly to the need to promote equality of opportunity and to foster good relations between persons who share a protected characteristic and persons who do not share it. Members must have regard to these duties in taking a decision on this application.

11.5 As discussed above, the proposed development of the Community Health Centre on Plot 6 forms an important phase of the ongoing redevelopment of the stadium site and will contribute to the regeneration of the wider area. It will provide a 2500 m² new health care facility for the local community. This will help secure the additional health care provision needed to support the area's planned growth in population. Local residents and businesses will also be able to benefit from employment and commercial opportunities arising from this phase of the development. The nature and scale of the proposed development is strongly supported by its location within a major regeneration and growth areas as identified by local and strategic planning policy.

12. COMMUNITY INFRASTRUCTURE LEVY (CIL)

- 12.1 With Outline permissions, the CIL liability for each phase is calculated at reserved matters stage for that phase. In this case the proposed is liable to the Mayoral CIL only.
- 12.2 Based on the information given on the plans, the Mayor's CIL charge will be £151,375.00 (2500.0 sqm x £60.55) (Indexation included)). This will be collected by Haringey after the scheme is implemented and could be subject to surcharges for failure to assume liability, for failure to submit a commencement notice and/or for late payment, and subject to indexation in line with the construction costs index. An informative will be attached advising the applicant of this charge.

13. **RECOMMENDATION**

- 13.1 **GRANT PLANNING PERMISSION** subject to conditions and informatives.
- 13.2 Conditions and Informatives:

Conditions

1. (G1) Consented Drawings

The development of Plot 6 shall be constructed in accordance with the plans listed under "Plot 6" in condition A4.

Plot 6 Drawings	
POP_4494_PLN_GA_0119 - REV 00	POP_4494_PLN_GA_0522 - REV 01
POP_4494_PLN_GA_0120 - REV 00	POP_4494_PLN_GA_0523 - REV 01

POP_4494_PLN_GA_0501 - REV 01	POP_4494_PLN_EL_0530 - REV 01
POP_4494_PLN_GA_0502 - REV 01	POP_4494_PLN_EL_0531 – REV 01
POP_4494_PLN_GA_0510 - REV 01	POP_4494_PLN_EL_0532 - REV 01
POP_4494_PLN_GA_0511 - REV 01	POP_4494_PLN_SC_0540 - REV 01
POP_4494_PLN_GA_0512 - REV 01	POP_4494_PLN_SC_0541- REV 01
POP_4494_PLN_GA_0513 - REV 01	POP_4494_PLN_EL_0542 - REV 01
POP_4494_PLN_GA_0520 - REV 01	POP_4494_PLN_EL_0543 – REV 01
POP_4494_PLN_GA_0521 - REV 01	

Reason: In order to avoid doubt and in the interests of good planning.

2. (G2) Reserved Matters

The development on Plot 6 hereby permitted shall be begun before the expiration of seven years from the date of the original permission (15.04.2016), or before the expiration of two years from the date of the approval of the last reserved matters application, whichever is the later.

Reason: This condition is imposed by virtue of the provisions of the Planning & Compulsory Purchase Act 2004 and to prevent the accumulation of unimplemented planning permissions.

3. (G3) Construction Environmental Management Plan

The construction of the Plot 6 development above ground (excluding temporary landscape works or works associated with the Stadium) shall not commence until a CEMP in relation to the construction works for the Plot 6 development have been submitted to and approved by the Council and construction of the development shall be carried out in accordance with the approved plan.

Reasons: To ensure there are no adverse impacts on the free flow of traffic on local roads and to safeguard the amenities of the area consistent with Policies T4, T7 and D14 of the London Plan 2021, Policies SP0 of the Haringey Local Plan 2017 and with Policy DM1 of The Development Management DPD 2017.

4. (G4) Air Quality Dust Management Plan

The construction of the Plot 6 development above ground (excluding temporary landscape works or works associated with the Stadium) shall not commence until an Air Quality and Dust Management Plan in relation to the construction works for the Plot 6

development have been submitted to and approved by the Council and construction of the development shall be carried out in accordance with the approved plan.

Reason: To protect the environment and amenities of the locality as required by Policy SI1 of the London Plan (2021).

5. (G5) Construction Waste Management Plan

The construction of the Plot 6 development above ground (excluding temporary landscape works or works associated with the Stadium) shall not commence until a Construction Waste Management Plan in relation to the construction works for the Plot 6 development have been submitted to and approved by the Council and construction of the development shall be carried out in accordance with the approved plan.

Reason: To promote a sustainable development consistent with Policies SP0, SP4 and SP6 of the Haringey Local Plan 2017.

6. (G6) Construction Hours

No demolition, deliveries or construction or building works associated with the construction of the Plot 6 development to be carried out outside the hours of 08:00-20:00 unless otherwise agreed in writing with the Council.

Reason: In order to ensure that the proposal does not prejudice the enjoyment of neighbouring occupiers of their properties consistent with Policy DM1 of The Development Management DPD 2017.

7. (G7) Lighting

Prior to the first occupation of the Plot 6 development an external lighting strategy for the Plot 6 development shall be submitted to and approved in writing by the Council and the development shall be implemented in accordance with the approved strategy.

Reason: To protect public safety and the amenities of neighbouring residents.

8. (G8) Waste and Refuse

A waste and refuse strategy for the Plot 6 development to be submitted and approved by the Council prior to occupation of the Plot 6 development and the development shall be implemented in accordance with the approved strategy. Page 22

Reason: In order to protect the amenities of the locality and to comply with Policy DM4 of The Development Management DPD 2017 and Policies SI7 and SI8 of the London Plan 2021.

9. (G9) Green/Brown Roof

Prior to installation of the roof a scheme for green or brown roofs on the Plot 6 development shall be submitted to and approved by the Council. The scheme shall be implemented in accordance with the approved details.

Reason: To ensure a satisfactory setting for the proposed development in the interests of the visual amenity of the area consistent with Policy G7 of the London Local Plan 2021, Policy SP11 of the Haringey Local Plan 2017 and Policy DM1 of The Development Management DPD 2017.

10. G10 Cooling Demand

Further information shall be provided on the cooling demand together with an overheating strategy (complying with CIBSE TH49) and the submission of detailed thermal modelling for Plot 6 shall be submitted and approved by the Council prior to the commencement of development on Plot 6.

Reason: To ensure that a proportion of the energy requirement of the development is produced by on-site renewable energy sources to comply with Policy SI4 of the London Plan 2021 and Policies SP0 and SP4 of the Haringey Local Plan 2017 and Policy DM21 of The Development Management DPD 2017.

11. (A5) Business and Community Liaison Construction Group

For the duration of the construction phase of development and for five years after the first occupation of the Stadium whichever is the later the Applicant will establish and maintain a Liaison Group having the purpose of:

- a) informing local residents and businesses of the design and development proposals;
- b) informing local residents and businesses of progress of preconstruction and construction activities;
- c) considering methods of working such as hours and site traffic;
- d) providing local residents and businesses with an initial contact for information relating to the development and for comments or complaints regarding the development with the view of resolving any concerns that might arise;

- e) producing a leaflet prior to commencement of demolition for distribution to local residents and businesses identifying progress of the Development and which shall include an invitation to register an interest in the Liaison Group;
- f) providing advanced notice of exceptional works or deliveries;
- g) providing telephone contacts for resident's advice and concerns.

The terms of reference for the Liaison Group should be submitted to the Council for approval prior to commencement of the development. The Liaison Group will meet at least once every month with the first meeting taking place one month prior to the commencement of development and the meetings shall become bimonthly after the expiry of a period of four (4) months thereafter or at such longer period as the Liaison Group shall agree.

Reason: In order to ensure satisfactory communication with residents, businesses and local stakeholders throughout the construction of the development.

12. (A6) Conformity with Environmental Statement

The development is to be constructed in accordance with the standards etc. set out in the Environmental Statement accompanying the planning application.

Reason: To ensure the development complies with the Town and Country Planning (Environmental Impact Assessment) Regulations 2011 as amended and that it has an acceptable impact on the environment.

13. (A8) Materials

Full details of the development, including samples of all materials to be used for the external surfaces of each phase of the development as set out in the agreed phasing plan included in the section 106 agreement shall be submitted to, and approved in writing by, the Council prior to the relevant material being installed into the relevant phase of development. Samples shall include sample panels, glazing and a roofing material sample combined with a schedule of the exact product references.

Reason: In order for the Local Planning Authority to retain control over the exact materials to be used for the proposed development and to assess the suitability of the samples submitted in the interests of visual amenity consistent with Policy D3 of the London Plan 2021, Policy SP11 of the Haringey Local Plan 2017 and Policy DM1 of The Development Management DPD 2017.

14. (A9) Materials Boards

All approved materials for each Plot shall be erected in the form of a samples board to be retained on the site of each Plot throughout the works period for the Plot concerned and the relevant parts of the works shall not be carried out otherwise than in accordance with the approved details.

Reason: In order for the Local Planning Authority to retain control over the exact materials to be used for the proposed development and to assess the suitability of the samples submitted in the interests of visual amenity consistent with Policy D3 of the London Plan 2021, Policy SP11 of the Haringey Local Plan 2017 and Policy DM1 of The Development Management DPD 2017.

15. (A10) Flood Risk Management

The development shall only be carried out in accordance with the approved Flood Risk Assessment (FRA).

Reason: To promote a sustainable development consistent with Policy SI2 of the London Plan 2021 and Policies SP0, SP4 and SP6 of the Haringey Local Plan 2017.

16. (A11) Drainage

The development shall be carried out in accordance with the Drainage Strategy and the details for the drainage of each Plot shall be submitted to and approved by the Council in advance of commencement of development for that phase (excepting any works of demolition or piling).

Reason: To promote a sustainable development consistent with Policy SI13 of the London Plan 2021, Policies SP0, SP4 and SP6 of the Haringey Local Plan 2017 and Policy DM24 of The Development Management DPD 2017.

17. (A13) Plant Noise

No plant or machinery in operation shall omit noise that exceeds the maximum noise levels set out in Table 13.19 of the Environmental Statement September 2015 (noise levels to be confirmed).

Reason: In order to protect the amenities of nearby residential occupiers consistent with Policy D14 of the London Plan 2021 and Policies DM1 and DM23 of The Development Management DPD 2017.

18. (A14) Plant and Machinery

All plant and machinery shall meet Stage IIIA of EU Directive 97/68/ EC for both NOx and PM and all Non-Road Mobile Machinery (NRMM) and plant to be used on the site of net power between 37kW and 560 kW shall be registered at <u>http://nrmm.london/</u>.

Reason: To protect local air quality and comply with SI1 of the London Plan and the GLA Non Road Mobile Machinery (NRMM) Low Emission Zone.

19. (A17) Carbon Savings

Further details of how the carbon savings for the development have been calculated shall be submitted to and approved by the Council prior to the submission of the final reserved matters application.

Reason: In order to ensure an appropriate level of energy efficiency and sustainability is provided by the development consistent with Policies SI2, SI3 and SI4 of the London Plan 2021 and Policies SP0 and SP4 of the Haringey Local Plan 2017.

Informatives

Original Planning Permission

The original planning permission HGY/2015/3000 still stands and all its conditions and informatives still apply, in particular materials, landscaping, bio-diversity play space, lighting, wheelchair units and SuDS conditions include ongoing requirements. This approval and that permission should be read together.

Working with the applicant (LBH Development Management)

INFORMATIVE: In dealing with this application, Haringey Council has implemented the requirements of the National Planning Policy Framework and of the Town and Country Planning (Development Management Procedure) (England) Order 2015 (as amended) to foster the delivery of sustainable development in a positive and proactive manner.

Numbering and naming of new development (LBH Street Naming and Numbering)

INFORMATIVE: The new development will require naming. The applicant should contact the Local Land Charges at least six weeks before the development is occupied (020 8489 5573) to arrange for the allocation of a suitable address.

Sprinkler installation (London Fire Brigade)

INFORMATIVE: The authority strongly recommends that sprinklers are considered for new development and major alterations to existing premises particularly where the proposals relate to schools and care homes. Sprinklers systems installed in buildings can significantly reduce the damage caused by fire and the consequential costs to businesses and housing providers and can reduce the risk to like. The Brigade opinion is that there are opportunities for developers and building owners to install sprinklers systems in order to save money save property and protect the lives of the occupier. Please note that it is our policy to regularly advise our elected members about this issue.

Community Infrastructure Levy

INFORMATIVE: Based on the information given on the plans, the Mayor's CIL charge will be £151,375.00 (2500.0 sqm x £60.55) (Indexation included)). This will be collected by Haringey after the scheme is implemented and could be subject to surcharges for failure to assume liability, for failure to submit a commencement notice and/or for late payment, and subject to indexation in line with the construction costs index.

APPENDIX 1 – List of plans and application documents

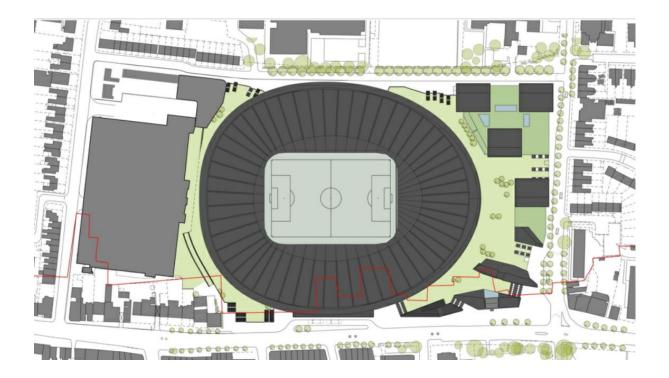
POP_4494_PLN_GA_0119 - REV 00 POP_4494_PLN_GA_0120 - REV 00 POP_4494_PLN_GA_0501 - REV 01 POP_4494_PLN_GA_0502 - REV 01 POP_4494_PLN_GA_0510 - REV 01 POP_4494_PLN_GA_0511 - REV 01 POP_4494_PLN_GA_0512 - REV 01 POP_4494_PLN_GA_0513 - REV 01 POP_4494_PLN_GA_0520 - REV 01 POP_4494_PLN_GA_0521 - REV 01 POP_4494_PLN_GA_0522 - REV 01 POP_4494_PLN_GA_0523 - REV 01 POP_4494_PLN_EL_0530 - REV 01 POP_4494_PLN_EL_0531 - REV 01 POP_4494_PLN_EL_0532 - REV 01 POP_4494_PLN_SC_0540 - REV 01 POP_4494_PLN_SC_0541 - REV 01 POP_4494_PLN_EL_0542 - REV 01 POP_4494_PLN_EL_0543 - REV 01 POP_4494_PLN_EL_0543 - REV 01

Appendix 2 – Summary of consultation responses	Appendix 2 – Su	immary of cons	sultation responses
--	-----------------	----------------	---------------------

Stakeholder	Representations	Officer comments
INTERNAL		
Design Officer	Impressed at the design quality and architectural ingenuity of those proposals, and am entirely happy to commend those proposals as an excellent piece of design. The principle, including its bulk and height, were established at the time of the original Reserved Mattes Approval, with a promise that the detailed design would be along the lines now detailed, with an abstract rock-like quality appropriate for its intended use, distinctive and different, forming a family with the other individual and distinctive buildings in this distinctive landscape of the raised podium around the much greater scale of the stadium itself, whilst at the same time this proposal will have a rational and humane relationship to the more traditional street frontage to Park Lane on its south side, with a clearly identifiable entrance in a spacious, handsomely paved frontage.	- Age
Transportation	The proposal is acceptable in transport terms, providing all relevant planning obligations and conditions relating to transport remain binding as part of any planning consent.	Noted. All relevant obligations and conditions relating to transport imposed on the original hybrid permission remain in place.
Conservation Officer	No objection.	Noted.
EXTERNAL		
Environment Agency	We have no comments on the RMA.	Noted.
Historic England	On the basis of the information available to date, we do not wish to offer any comments. It is not necessary for us to be consulted on this application again, unless there	Noted.

Stakeholder	Representations	Officer comments
	are material changes to the proposals.	
Design Officer	Impressed at the design quality and architectural ingenuity of those proposals, and am entirely happy to commend those proposals as an excellent piece of design. The principle, including its bulk and height, were established at the time of the original Reserved Mattes Approval, with a promise that the detailed design would be along the lines now detailed, with an abstract rock-like quality appropriate for its intended use, distinctive and different, forming a family with the other individual and distinctive buildings in this distinctive landscape of the raised podium around the much greater scale of the stadium itself, whilst at the same time this proposal will have a rational and humane relationship to the more traditional street frontage to Park Lane on its south side, with a clearly identifiable entrance in a spacious, handsomely paved frontage.	
Transportation	The proposal is acceptable in transport terms, providing all relevant planning obligations and conditions relating to transport remain binding as part of any planning consent.	Noted. All relevant obligations and conditions relating to transport imposed on the original hybrid permission remain in place.
Conservation Officer	No objection.	Noted.
NEIGHBOURING PROPERTIES		
Worcester Avenue Residents Association.	Submitted an 11 signature petition.	The contents of the petition and the officers response are set out in detail in Section 10.1 of the report.

Appendix 3 - Plans and Images




Site Plan of the whole stadium redevelopment site.



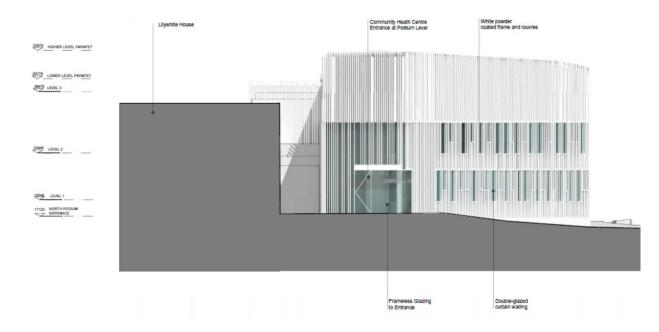
View of the Health Centre building from the end of Worcester Avenue




Worcester Avenue Elevation



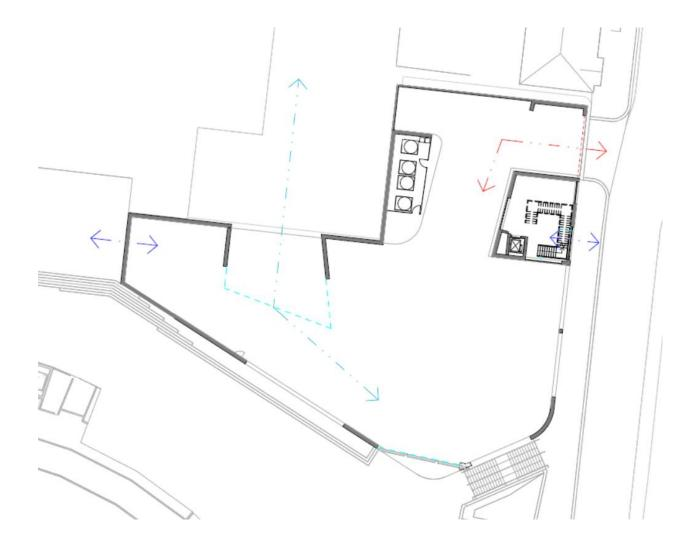
Elevation from the Podium.



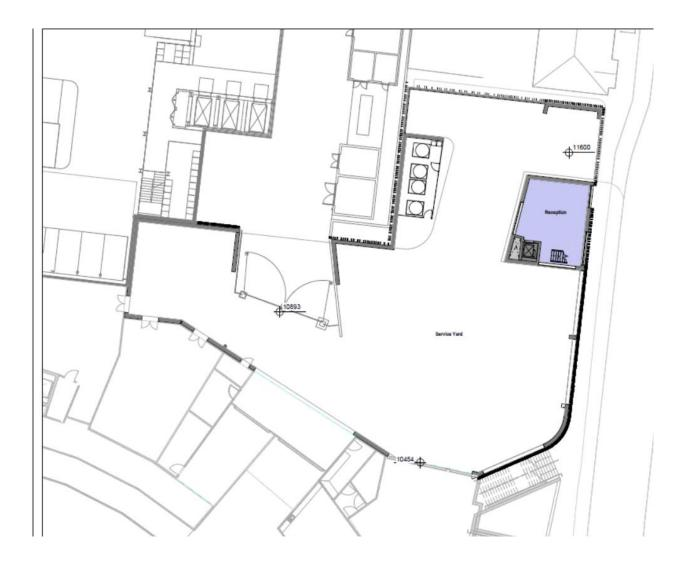
East Elevation



North Elevation



Ground floor service yard level.



First floor health centre.



Second floor health centre.



Third floor health centre.



Roof Plan

Agenda Item 9

Planning Sub Committee – 8 June 2021

REPORT FOR CONSIDERATION AT PLANNING SUB-COMMITTEE

1. APPLICATION DETAILS

Reference No: HGY/2021/1039 Ward: Northumberland Park

Address: Tottenham Hotspur Football Club 748 High Road N17 0AP

Proposal: Application for the approval of reserved matters relating to the scale of Plot 4 'The Extreme Sports Building' of planning permission HGY/2015/3000 granted on 15.04.2016 for the demolition of the existing stadium and the phased redevelopment of the site to provide a new stadium, hotel, Tottenham Experience; sports centre ('The Extreme Sports Building'); community and / or office uses; housing; health centre ('The Community Health Building'); and associated works.

Applicant: Mr Richard Serra, Meldene Ltd

Ownership: Private

Case Officer Contact: Neil McClellan

Date received: 09/04/2021

Plans and documents: See Appendix 1(List of application documents).

2. SUMMARY OF KEY REASONS FOR RECOMMENDATION

The application site forms part of the ongoing phased redevelopment of the former White Hart Lane Stadium and the land around it, granted planning permission by Haringey in 2016.

The current reserved matters application forms an important phase of the ongoing redevelopment of the stadium site and will contribute to the regeneration of the wider area. It will deliver a unique leisure facility that is expected to draw 'extreme sport' enthusiasts from far afield as well as providing a major indoor sporting facility for the local community.

3. RECOMMENDATION

- 3.1 That the Committee resolve to GRANT planning permission and that the Head of Development Management or the Assistant Director Planning, Building Standards and Sustainability is authorised to issue the planning permission and impose conditions and informatives.
- 3.2 Conditions Summary (the full text of recommended conditions is contained in Section 13 of this report):
 - 1. Approved Drawings
 - 2. Reserved Matters Time Limit
 - 3. Construction Environmental Management Plan
 - 4. Air Quality and Dust Management Plan
 - 5. Construction Waste Management Plan
 - 6. Construction Hours
 - 7. Piling Method Statement
 - 8. Lighting
 - 9. Waste and Refuse
 - 10. Landscape Management
 - 11. External Climbing Wall
 - 12. Contamination
 - 13. Contamination Remediation
 - 14. Energy Centre Flues
 - 15. Cooling Demand
 - 16. Telecommunications
 - 17. Business and Community Liaison Construction Group
 - 18. Conformity with Environmental Statement
 - 19. Materials Boards
 - 20. Flood Risk Management
 - 21. Drainage
 - 22. Plant Noise
 - 23. Plant and Machinery
 - 24. Carbon Savings
- 3.3 Informatives Summary (the full text of recommended conditions is contained in Section 13 of this report).
 - 1. Original Planning Permission
 - 2. Co-operation

- 3. Numbering and naming of new development
- 4. Sprinkler installation
- 5. Community Infrastructure Levy

CONTENTS

- 4. PROPOSED DEVELOPMENT AND SITE LOCATION DETAILS
- 5. RELEVANT PLANNING HISTORY
- 6. PLANNING BACKGROUND
- 7. CONSULTATION RESPONSE
- 8. LOCAL REPRESENTATIONS
- 9. MATERIAL PLANNING CONSIDERATIONS
- 10. OTHER MATTERS
- 11. CONCLUSIONS
- 12. COMMUNITY INFRASTRUCTURE LEVY
- 13. RECOMMENDATION

APPENDICES:

- Appendix 1 List of application documents
- Appendix 2 Neighbour, internal and external consultation responses
- Appendix 3 Plans and images

4. PROPOSED DEVELOPMENT AND LOCATION DETAILS

4.1 **Proposed development**

- 4.1.1 The National Planning Practice Guidance (NPPG) states that Reserved Matters are those aspects of a proposed development which an applicant can choose not to submit with an outline planning application, (i.e. they can be 'reserved' for later determination). These are 'Access', 'Appearance', 'Landscaping', 'Layout' and 'Scale'.
- 4.1.2 The proposal seeks approval of reserved matters relating to the scale of Plot 4 'The Extreme Sports Building', a structure with a maximum height of 51.2 m, providing up to 2500 m² of sports/leisure use (formerly the D2 Use Class but now part of the new E Use Class), pursuant to the hybrid planning permission (Ref. HGY/2015/3000) for the redevelopment approved on 15th April 2016 for the demolition of the existing stadium and the phased redevelopment of the site to provide a new stadium, hotel, Tottenham Experience; sports centre ('The Extreme Sports Building'); community and / or office uses; housing; health centre ('The Community Health Building'); and associated works.
- 4.1.3 Extreme sport is a broad term used to describe any action or adventure sport that include a high dosage of risk, height, speed, natural challenge, and physical struggle. Skateboarding, snowboarding, freestyle skiing, BMX and mountain biking are amongst the activities generally considered extreme sports, as are the climbing, bouldering and deep diving that will the form the core activities in the Tottenham Extreme Sports Centre.
- 4.1.4 This reserved matters application does not seek permission in respect to the principle of development, the land use, the amount of floor space, layout, access arrangements or landscaping which were all approved as part of the outline planning permission granted for Plot 4 under HGY/2015/3000. Under that permission only scale and appearance were reserved for later consideration. The current application seeks consent for scale only. The final appearance of the building will be the subject of a separate further reserved matters application. This and any subsequent application for reserved matters must be in accordance with the outline consent to which it relates including any indicative masterplan, parameter plans, design guidance, conditions and s.106 obligations.

4.1.5 This reserved matters application has been informed by the development specification, the indicative masterplan, the parameter plans and design codes established by the hybrid consent and its outline planning requirements.

Proposal Location

4.1.6 The proposed development is for Plot 4 of the approved masterplan, which is located on the Park Lane frontage between the site of the approved but as yet unbuilt hotel located on the corner of Park Lane and the High Road, and between the also unbuilt residential quarter occupying the corner of the masterplan site between Park Lane and Worcester Avenue.

Compliance with Hybrid Consent – Reference HGY/2015/3000

4.1.7 The Extreme Sports Building development complies fully with the outline requirements of the Hybrid consent – HGY/2015/3000 including the approved parameter plans and design guidance. The scale of the development under consideration is consistent with these requirements.

4.2 Site and Surroundings

Application site

- 4.2.1 Plot 4 of the indicative masterplan approved as part of the hybrid consent HGY/2015/3000 is located to the south of the new stadium on the site's Park Lane frontage. It will be located between Plot 3 (The Hotel) and Plot 5 (The Residential Development and Flexible Community/Business Space) on the south western and south eastern corners of the indicative masterplan area respectively.
- 4.2.2 Directly opposite Plot 4, on the other side of the Park Lane, are Concord House, a 3-storey block of flats, and the entrance to Lancaster Close, a cul-de-sac of 2-storey terraced houses.

Wider development site

4.2.3 The approved outline planning permission site consists of approximately 8.97 hectares of land located around the new Tottenham Stadium. The site is bounded by Park Lane to the south, Tottenham High Road, to the west, Worcester Avenue to the east and Lilywhite House to the north.

- 4.2.4 The Public Transport Accessibility Level (PTAL) for the site ranges from 3 (moderate accessibility) on the eastern side to 5 (good accessibility). Bus service Nos. 149, 259, 279, 349 and W3 pass the site frontage along the High Road. White Hart Lane station is approximately 200m west of the site. The site lies within the Tottenham North CPZ and the much larger the Tottenham Event Day CPZ.
- 4.2.5 Immediately to the east of Worcester Avenue is Northumberland Park Community Secondary School and Saint Paul and All Hallows Church of England Infant and Junior Schools. Immediately to the west of High Road lies St Francis de Sales Roman Catholic infant and junior school and further west is the Lancastrian Primary School.
- 4.2.6 The area to the west of the Stadium forms part of the proposed NT5 High Road West site allocation in the emerging Tottenham Area Action Plan DPD.

5. RELEVANT PLANNING HISTORY

5.1 Stadium redevelopment scheme

- 5.1.1 The current stadium redevelopment scheme, reference HGY/2015/3000 was granted hybrid planning permission on the 15 April 2016 it comprises the now completed new 61,000 seat stadium and Tottenham Experience and the as yet unbuilt phases Plots 3 to 6. This current application is for the reserved matters relating to Plot 4 'The Extreme Sports Building'.
- 5.1.2 Listed building consent was also granted, reference HGY/2015/3001, for works to the Grade II Listed Warmington House to allow it to be incorporated into the Tottenham Experience building.
- 5.1.3 All conditions relevant to the completed elements of the hybrid permission have been complied with.

6. PLANNING BACKGROUND

6.1 Planning designations

- 6.1.1 The site forms part of the wider strategic regeneration area designated in the new 2021 London Plan as the Upper Lee Valley Opportunity Area. It is designated a Growth Area in the Haringey Local Plan: Strategic Policies 2013-2026 (with Alterations 2017).
- 6.1.2 The application site also has a site allocation (NT7) in Haringey's Tottenham Area Action Plan DPD (adopted 2017). The proposed allocation is for the redevelopment of the existing stadium (completed), and the introduction of residential, commercial, education, community, leisure and hotel uses, and improved public realm across the site. It states the Council will support a mix of leisure uses around Tottenham Stadium to ensure it is a destination on match and non-match days.
- 6.1.3 At the time of the original hybrid application, the western edge of the wider development site was located in the North Tottenham/Tottenham High Road Conservation Area. Since that application was granted this stretch of the conservation area has been de-designated. The Grade II Listed Building located on the site's High Road frontage has been retained and incorporated into the Tottenham Experience development.
- 6.1.4 Local and strategic planning policy supports the regeneration of the wider development site for the creation of employment, residential, retail, educational, community, leisure and hotel uses. It promotes development that will contribute to making the area a wider commercial and visitor destination.

6.2 Hybrid Planning Permission

- 6.2.1 A hybrid planning permission (part outline, part detailed) was granted by Haringey's Planning Sub-Committee on 16th December 2015 under planning application reference HGY/2015/3000 for the demolition of the old White Hart Lane stadium and the phased redevelopment of the site to provide a new stadium, hotel, new club shop and museum; sports centre; community and / or office uses; housing; health centre; and associated works. The decsion notice was issued 15th April 2016 following completion of the Section 106 Agreement.
- 6.2.2 The detailed element of the hybrid consent granted permission in full for the demolition of the existing stadium and club shop, three locally listed buildings (746, 748 and 750 High Road), and a terrace of seven houses (20 to 32 (evens) Worcester Avenue and the construction of the following:

- Plot 1 A new 61,000 seat stadium and surrounding public realm works. (Completed)
- Plot 2 'The Tottenham Experience', a multi-use building incorporating the Grade II Listed Warmington House and comprising the club megastore, stadium ticket office, museum, club cinema, café, stadium tour and 'Skywalk' reception area. (Completed)
- Plot 3 A 22-storey hotel comprising 180 bedrooms and 49 serviced apartments. (Commenced to slab level but not yet completed)
- 6.2.3 Outline planning permission was granted for the following:
 - Plot 4 The Extreme Sports building (Class D2) providing up to 2500 m² of floor space in a structure up to a maximum height of 51.2 metres. Detailed approval was granted for matters relating to "access" and "layout", with matters relating to "appearance" and "scale" reserved. (This application seeks approval of matters relating to scale only).
 - Plot 5 Residential development and flexible community/office space (Class D1/B1) comprising 4 residential towers (2 blocks up to 16 storeys (69m) in height above podium level; 1 block up to 24 storeys (96m) in height above podium level; and 1 block up to 32 storeys (123m) in height above podium level) providing a maximum residential floor space of 49,000 m² or a maximum of 585 units, and the construction of 4,000 m² flexible community (Class D1)/office (Class B1) floorspace in the lower floors of the podium below the residential blocks in the SE corner of the site. Detailed approval was granted for matters relating to "access", "layout" and "scale", with matters relating to "appearance" and "landscape" reserved.
 - Plot 6 The Community Health Building (Class D1). Detailed approval was granted for matters relating to "access", "layout" and "scale" with matters relating to "appearance" reserved. (Application submitted concurrently with this application Ref HGY/2021/1043)
- 6.2.4 The application was accompanied by an Environmental Impact Assessment.
- 6.2.5 The permission is subject to a Section 106 Agreement and a series of planning conditions including parameter plans and design codes which control the form and implementation of the redevelopment of the site, including the outline components, a part of which is under consideration.

Section 106 provisions

- 6.2.6 The key Section 106 obligations relevant to the Extreme Sports Building include:
 - Travel Plan and Cycling Strategy.
 - Required to submit and have approved by the Council a travel plan and a cycling strategy prior to the occupation of the Extreme Sports Centre and not to occupy or permit occupation of the centre other than in compliance with the approved travel plan and cycling strategy.
 - Energy.
 - To work with the Council in exploring the feasibility of creating a district energy network to serve the Extreme Sports Centre.
 - Ensure the centre is capable of being connected to a district energy network and that its heating and hot water requirements are capable of being met by that connection.
 - Subject to technical and financial feasibility to connect the Extreme Sports Centre to the energy network.
 - At the same time as the submission of the first reserved matters application for the Extreme Sports Centre, to submit an energy statement for the centre.
 - Unless it is demonstrated to the satisfaction that it would render the Extreme Sports Centre finically unviable, the owner will pay the Extreme Sports Centre carbon off-setting contribution upon first occupation of the centre.
 - The wider development has its own energy centre and heat distribution network which the Extreme Sports Centre is required to connect to.
 - Employment & Training.
 - Prior to the start of construction of the Extreme Sports Centre the developer is required to submit to the Council for its approval an employment and skills strategy for the construction phase of the Extreme Sports Centre, and to carry out the development in accordance with the approved strategy.
 - Prior to the occupation of the Extreme Sports Centre the developer is required to submit to the Council for its approval an employment and skills strategy for the occupation phase of the Extreme Sports Centre, and not to occupy or allow occupation of the centre other than in accordance with the approved strategy.
 - Business Opportunities.
 - To work with the Council in supporting and promoting local business and attracting new business to Tottenham.

- To advertise supply chain opportunities arising from the Extreme Sports Centre development to local businesses in the boroughs of Haringey and Enfield.
- To hold four workshops per year for three years from the commencement of the Extreme Sports Centre development in accordance with a programme to be agree with the Council to advertise and inform local businesses on how to obtain contracts arising from the centre's development.
- Considerate Constructors.
- Electric Vehicle Charging Points.
 - To agree with the Council, the number of parking spaces associated with the Extreme Sports Centre that will have electric charging points.
- Television Reception Mitigation.
 - The developer is required to carry out a survey following completion of the Extreme Sports Centre to determine whether the development has had any adverse effect on local TV reception and to use any reasonable endeavours to mitigate any such adverse effects.
- Community Use Strategy.
 - Prior to the occupation of the Extreme Sports Centre the developer is required to submit to the Council for its approval a community use strategy, and not to occupy or allow occupation of the centre other than in accordance with the approved strategy.
- Service and Delivery Plan.
 - Prior to the occupation of the Extreme Sports Centre the developer is required to submit to the Council for its approval a service and delivery plan, and not to occupy or allow occupation of the centre other than in accordance with the approved plan.

6.3 Matters already approved

6.3.1 In relation to Plot 4, the principle of development, the land use, the amount of floor space, layout, access arrangements and landscaping have all been approved as part of the outline planning permission granted for Plot 4 under HGY/2015/3000.

6.4 Matters to be approved

6.4.1 Under the outline permission for Plot 4 scale and appearance were reserved for later consideration. The current application seeks consent for scale only. The

final appearance of the building will be the subject of a separate further reserved matters application.

7. CONSULTATION RESPONSE

7.1 The following were consulted regarding the application:

Internal:

- LBH Design Officer
- LBH Conservation Officer
- LBH Regeneration
- LBH Transportation

External:

- Greater London Authority
- Environment Agency
- Historic England
- L. B. Hackney
- L. B. Enfield
- L. B. Waltham Forest
- L. B. Barnet
- L. B. Camden
- Tottenham Conservation Area Advisory Committee
- Tottenham Civic Society
- 7.2 The following responses were received:

Internal:

- LBH Transportation Group The proposal is acceptable in transport terms, providing all relevant planning obligations and conditions relating to transport remain binding as part of any planning consent.
- LBH Design Officer Supportive of proposals.
- LBH Regeneration No objections received.
- LBH Conservation No objection received.

External:

- Historic England No objection.
- Environment Agency No objection.
- L. B. Waltham Forest No objection.

- L. B. Islington No objection.
- L.B. Barnet No Objection.
- 7.3. A summary of comments from internal and external consultees responding to the consultation exercise is contained in Appendix 2.

8. LOCAL REPRESENTATIONS

- 8.1 The following were consulted:
 - 1,182 neighbouring properties
 - 2 site notices were erected close to the site
 - Press notice
- 8.2. The number of representations received from neighbours, local groups etc in response to notification and publicity of the application were as follows:
 - No of individual responses: 6 (including support from a local ward councillor and a petition – see below)
 - Objecting: 2
 - Supporting: 2
 - Others: 1
- 8.3. The main issues raised in representations from adjoining occupiers are summarised below:

Objections:

- Site should be used for housing.
- The Council should put in full time residents parking before any building work takes place to stop builders/employees parking their cars in local residents' parking spaces.
- Noise and dust from the first phase of building work was damaging and stressful to mental health.
- The building doesn't seem to reflect any ambition with regard to its energy strategy or sustainability.

Support:

• While the proposal is not a particularly attractive building, given the backdrop of the stadium this is as good a location for what is very ambitious development that will bring much needed visitors, employment, money and amenity to the area as well as some positive news.

Other:

- A petition from the Worcester Avenue Residents Association signed by the occupiers of 11 properties has been received stating that while they do not object to the proposal they would like to express the following comments:
- No construction traffic should use Worcester Avenue at any time.
- Construction work should take place between 08:00 and 18:00 Monday to Saturday and between 10:00 and 18:00 on Sundays.
- No vehicles to be left overnight in Worcester Avenue.
- The barriers between Worcester Avenue and Paxton Lane to be kept closed at all times. No traffic (other than emergency vehicles should be allowed to pass through the gates to access Northumberland Avenue or vice versa. This should apply not just to construction traffic but also to deliveries to the stadium.
- The stadium's coach park should be accessed from Park Lane and not Worcester Avenue.
- The comments state that the residents of Worcester Avenue suffered from heavy traffic during and after the construction of the stadium. It wasn't until they approached THFC directly that the problem stopped. They do not wish this to change as a result of any new construction.
- 8.4 Officer comments in response the matters raised by neighbouring occupiers can be found in Appendix 2.

9. MATERIAL PLANNING CONSIDERATIONS

9.1. Background

9.1.1. As has already been stated, the Hybrid Planning consent – HGY/2015/3000 granted outline planning permission for the development of Plot 4 of the indicative masterplan to provide the 'Extreme Sports Centre', a building providing up to 2500 m² of floor space for sport and leisure use (Formerly D2 Use but now part of the new E Use Class) and some ancillary retail and café/restaurant space. Permission was granted for a structure up to a maximum height of 51.2 metres above ground level. Detailed approval was granted for matters relating to

"access", "layout" and "landscaping" with matters relating to "appearance" and "scale" reserved. All matters relating to the use, the maximum amount of floor space, transport impacts, energy and sustainability, drainage, noise, pollution and air quality in relation to Plot 4 have been approved at outline stage subject to any relevant conditions and S106 obligations. These requirements of the outline permission will continue to apply to this phase of the development. They have been listed at the beginning of this report and set out in full in Section 13.

9.2 Scale

Hybrid planning consents requirements – HGY/2015/3000

- 9.2.1 As indicated previously, the hybrid consent granted outline planning permission for the quantum of development to be delivered by Plot 4. The detailed and outline elements of the scheme set out the amount of floor space its use and the maximum height of the building. The outline consent went further with a set of parameter plans for Plot 4 setting the maximum extent of the envelope in which the building must fit.
- 9.2.2 The approved parameter plans confirm the maximum extent of the building, with a maximum height of +62.03m AOD, or 51.2m above ground level, taken as pavement level in Park Lane. The parameter plans provide for a tall tapered building with a shape best described as resembling an irregular obelisk. This tower element contains the main internal climbing walls and the proposed dive tank. The base of the building is a lower, broader rectangular structure with a height equivalent to approximately 2 storeys above podium level Other related activities take place within this lower part of the building and in parts of the podium level below it.

<u>Proposals</u>

- 9.2.3 The proposed Extreme Sports building conforms exactly to the limits established by outline permission for Plot 4. The proposed plans are identical to the approved parameter plans. The proposed height, scale and massing therefore complies with the scale permitted by the hybrid consent.
- 9.2.4 As was the case when granting outline permission for Plot 4 the scale of the building is considered appropriate to the area's changing context, located in front of the southern end of the new stadium, and sitting below the height of the hotel on Plot 3, granted full permission under the Hybrid consent but not yet started, and the four towers give outline permission on Plot 5.

- 9.2.5 The proposed building is therefore considered to meet the requirements of DMDPD Policy (2015) DM1 'Delivering High Quality Design' which states that development proposals should relate positively to their locality, having regard to, building heights, form, scale & massing prevailing around the site. The scale is also considered to comply with Local Plan (2017) Policy SP11 that requires development to be of the highest standard of design that respects its local context and to contribute to the creation and enhancement of Haringey's sense of place and identity, requirements echoed by Policies D3 'Optimising site capacity through the design-led approach', D4 'Delivering good design' and D9 'Tall buildings' of the London Plan (2021). The details presented in the reserved matters submission relating to the scale of the Extreme Sports building are acceptable and compliant with the parameters established by the hybrid consent.
- 9.2.6 The Quality Review Panel's response to the hybrid application was taken into account when granting outline planning permission for Plot 4 and the Extreme Sports building. Following its final review on 21st October 2015, the panel had the following comments on the proposed Extreme Sports Centre with respect to the building's scale:
 - The panel accepts the broad scale and design principles of the scheme, but feels that more detail is required to demonstrate the quality and viability of the extreme sports building.
- 9.2.7 The Quality Review Panel's response to the hybrid application was taken into account when granting outline planning permission for Plot 4. Officers are satisfied that the quality required will be assessed through approval of the final reserved matters application for the 'appearance' of the building. Officers will be seeking the same high quality of building and public realm that has already been delivered on site.

9.3 Daylight, sunlight and overshadowing

9.3.1 Haringey policy in the DM DPD DM1 requires that:

"Development proposals must ensure a high standard of privacy and amenity for the development's users and neighbours. The council will support proposals that:

- a. Provide appropriate sunlight, daylight and open aspects (including private amenity spaces where required) to all parts of the development and adjacent buildings and land;
- b. Provide an appropriate amount of privacy to their residents and neighbouring properties to avoid overlooking and loss of privacy detrimental to the amenity of neighbouring residents and residents of the development..."
- 9.3.2 London Plan (2021) 'Housing quality and standards' states that the design of development should provide sufficient daylight and sunlight to new and surrounding housing that is appropriate for its context, whilst avoiding overheating, minimising overshadowing and maximising the usability of outside amenity space.
- 9.3.3 The impact of a building of the size and shape as that proposed for Plot 4 on neighbouring dwellings was assessed and considered acceptable in the hybrid consent. In assessing the impact of all the detailed and outline elements of the approved masterplan it was concluded that while there would inevitably be some impact in terms of daylight, sunlight and overshadowing, these were considered acceptable based on the technical studies of the environmental statement submitted with the hybrid application and given the urban setting of the site. Nothing has changed in terms of the proposed development or the surrounding area that would lead to a different conclusion now.
- 9.3.4 The proposal is not considered to have a significant impact on local amenity and as such is in line with planning policy.

10. Other matters

10.1 Petition from Worcester Avenue Resdients Association.

- 10.1.1 A petition from the Worcester Avenue Residents Association signed by the occupiers of 11 properties has been received stating that while they do not object to the proposal they would like to express the following comments:
 - No construction traffic should use Worcester Avenue at any time.
 - Construction work should take place between 08:00 and 18:00 Monday to Saturday and between 10:00 and 18:00 on Sundays.
 - No vehicles to be left overnight in Worcester Avenue.

- The barriers between Worcester Avenue and Paxton Lane to be kept closed at all times. No traffic (other than emergency vehicles should be allowed to pass through the gates to access Northumberland Avenue or vice versa. This should apply not just to construction traffic but also to deliveries to the stadium.
- The stadium's coach park should be accessed from Park Lane and not Worcester Avenue.
- The comments state that the residents of Worcester Avenue suffered from heavy traffic during and after the construction of the stadium. It wasn't until they approached THFC directly that the problem stopped. They do not wish this to change as a result of any new construction.
- 10.1.2 The transport and construction impacts of the development were assessed and considered acceptable within the limitations of the indicative masterplan, the parameter plans and design codes established by the hybrid consent and its outline planning requirements. That permission includes a number of conditions and legal obligations to mitigate the transport impacts during the construction and eventual occupation of each phase of the development. These conditions and obligations will apply to Plot 4 and are set out in this report. They include the following conditions:
 - Submission of an Air Quality and Dust Management Plan for Plot 4 to protect the environment and amenities of the locality. (Condition 4, in Section 13 of this report).
 - A condition on construction hours restricting all demolition, deliveries and building works associated with the development construction of the Plot 4 development to be carried out only between the hours of 08:00-20:00 unless otherwise agreed in writing by the Council. (Condition 6, in Section 13 of this report).
 - A condition requiring that for the duration of the construction phase of development and for five years after the first occupation of the Stadium whichever is the later the Applicant will establish and maintain a Business and Community Liaison Construction Group to meet every 2 months for the duration of development works. Officers will expect the liaison group to resume prior to any new contraction work taking place. (Condition 17, in Section 13 of this report).

- 10.1.3 In addition, the following s106 obligations will apply to all future phases of construction:
 - Prior to the occupation of the Extreme Sports Centre the developer is required to submit to the Council for its approval a service and delivery plan, and not to occupy or allow occupation of the centre other than in accordance with the approved plan.
 - Submission of a Construction Environmental Management Plan for Plot 4 to ensure there are no adverse impacts on the free flow of traffic on local roads and to safeguard the amenities of the area. (Condition 3, in Section 13 of this report).
- 10.1.4 Given the scale and complexity of the development that has already been carried out the, officers feel that in the main these measures have proved successful in mitigating the environmental and amenity impacts of the works. It is regrettable that these measures were not able to prevent the problems experienced by the Worcester Avenue residents. It is noted that since the residents approached the club these problems have been resolved. Officers are confident that with the conditions and obligations summarised above there will be no repeat of these issues.

10.2 Conservation Area

- 10.2.1 The impacts of the masterplan development on the Tottenham High Road Conservation and other heritage assets within or close to the site were assessed as being acceptable in granting the hybrid consent. The proposed scale of the building under consideration complies with the limitations and parameters approved at outline stage and as such the impact of the Extreme Sports Centre remains acceptable in terms of its impact on local heritage assets.
- 10.2.2 In approving the hybrid consent, the Council's overall assessment was that the masterplan development as a whole would cause substantial harm to the setting of the Tottenham High Road Conservation Area, but this harm was outweighed substantial public benefits of the scheme. In making this assessment, great weight was given to the preservation or enhancement of affected heritage assets as per the Council's statutory requirement.
- 10.2.3 With the demolition of the locally listed buildings within the masterplan site, the incorporation of the Grade II listed Warmington House into the Tottenham

Experience and the de-designation of the North Tottenham/Tottenham High Road Conservation Area in front of the completed Stadium Phase of the development, the area has already absorbed the majority of the negative impact on heritage assets arising from the scheme set out in the report. Give these changes to the site and surrounding area, any remaining impact on heritage from the implementation of the remaining phases of the masterplan development would be minor in nature and the harm less than substantial and more than outweighed by the overall public benefit of the masterplan development.

10.3 Climate Change

10.3.1 A number of conditions and section 106 obligations relating to climate change mitigation and adaptation strategies were attached to the Hybrid consent. They include:

S106 Legal Obligations

- To work with the Council in exploring the feasibility of creating a district energy network to serve the Health Centre.
- Ensure the centre is capable of being connected to a district energy network and that it's heating and hot water requirements are capable of being met by that connection.
- Subject to technical and financial feasibility to connect the Health Centre to the energy network.
- Prior to the commencement of the Health Centre Development, to submit an energy statement for the centre.
- If the wider development implements its own energy centre and heat distribution network, the Health Centre is required to connect to it.

Conditions

- **Cooling Demand:** Further information shall be provided on the cooling demand together with an overheating strategy (complying with CIBSE TH49) and the submission of detailed thermal modelling for Plot 6 shall be submitted and approved by the Council prior to the commencement of development on Plot 6. (Condition 10, in Section 13 of this report).
- **Carbon Savings:** Further details of how the carbon savings for the development have been calculated shall be submitted to and approved by

the Council prior to the submission of the final reserved matters application. (Condition 19, in Section 13 of this report).

10.3.2 The above conditions and obligations are to ensure that the carbon saving targets set out in the Energy Strategy approved for the development as a whole as part of the Hybrid consent are achieved. The strategy proposes, connection of the development into the Haringey district heating network and the employment of sustainable design practices and strategies to reduce cooling demand and overheating risk. The 22% CO2 reduction compared to a Part L 2013 gas-boiler TER baseline that strategy is estimated to achieve was considered the greatest result feasible within the context of the development.

11. CONCLUSIONS

- 11.1 The proposed development of the Extreme Sports Building on Plot 4 will deliver a unique leisure facility that is expected to draw visitors from far afield as well as providing a major indoor sporting facility for the local community. Local residents and businesses will also be able to benefit from employment and commercial opportunities arising from this phase of the development. The nature and scale of the proposed development is strongly supported by its location within a major regeneration and growth areas as identified by local and strategic planning policy.
- 11.2 The proposed development presented in this reserved matters application complies with the approved development specification, parameter plans and necessary elements of the design codes established by the hybrid consent.
- 11.3 The height and extent of the proposed building falls within the parameters defined by the hybrid scheme.
- 11.4 The reserved matter associated with the scale of the Plot 4 building is therefore considered acceptable.
- 11.5 In determining this planning application, the Council is required to have regard to its obligations under equalities legislation including obligations under the Equality Act 2010. In carrying out the Council's functions due regard must be had, firstly to the need to eliminate unlawful discrimination, and secondly to the need to promote equality of opportunity and to foster good relations between persons

who share a protected characteristic and persons who do not share it. Members must have regard to these duties in taking a decision on this application.

12. COMMUNITY INFRASTRUCTURE LEVY (CIL)

- 12.1 With Outline permissions, the CIL liability for each phase is calculated at reserved matters stage for that phase. In this case the proposed is liable to the Mayoral CIL only.
- 12.2 Based on the information given on the plans, the Mayor's CIL charge will be £151,375.00 (2500.0 sqm x £60.55) (Indexation included)). This will be collected by Haringey after the scheme is implemented and could be subject to surcharges for failure to assume liability, for failure to submit a commencement notice and/or for late payment, and subject to indexation in line with the construction costs index. An informative will be attached advising the applicant of this charge.

13. **RECOMMENDATION**

- 13.1 **GRANT PLANNING PERMISSION** subject to conditions and informatives.
- 13.2 Conditions and Informatives:

Conditions

1. (E1) Consented Drawings

The development of Plot 4 shall be constructed in accordance with following approved plans:

Plot 4 Drawings	
POP-4494-PLN-GA-0119 – REV 00 POP-4494-PLN-GA-0120 – REV 00 POP-4494-PLN-PP-0400 – REV 01 POP-4494-PLN-PP-0401 – REV 01 POP-4494-PLN-PP-0402 – REV 01	POP-4494-PLN-PP-0418 – REV 01 POP-4494-PLN-PP-0419 – REV 01 POP-4494-PLN-IP-0420 – REV 01 POP-4494-PLN-IP-0421 – REV 01 POP-4494-PLN-IP-0422 – REV 01 POP-4494-PLN-IP-0423 – REV 01
POP-4494-PLN-PP-0404 – REV 01	POP-4494-PLN-IP-0424 – REV 01
POP-4494-PLN-PP-0405 – REV 01	POP-4494-PLN-IP-0425 – REV 01
POP-4494-PLN-PP-0406 – REV 01	POP-4494-PLN-IP-0426 – REV 01
POP-4494-PLN-PP-0407 – REV 01	POP-4494-PLN-IP-0427 – REV 01
POP-4494-PLN-PP-0408 – REV 01	POP-4494-PLN-IP-0428 – REV 01
POP-4494-PLN-PP-0410 – REV 01	POP-4494-PLN-IP-0429 – REV 01
POP-4494-PLN-PP-0411 – REV 01	POP-4494-PLN-EL-0430 – REV 01
POP-4494-PLN-PP-0412 – REV 01	POP-4494-PLN-EL-0431 – REV 01
POP-4494-PLN-PP-0413 – REV 01	POP-4494-PLN-EL-0432 – REV 01
POP-4494-PLN-PP-0414 – REV 01	POP-4494-PLN-EL-0433 – REV 01
POP-4494-PLN-PP-0415 – REV 01	POP-4494-PLN-SC-0440 – REV 01
POP-4494-PLN-PP-0416 – REV 01	POP-4494-PLN-SC-0441 – REV 01

The development shall be completed in accordance with the approved plans except where conditions attached to this planning permission indicate otherwise or where alternative details have been subsequently approved following an application for a nonmaterial amendment.

Reason: In order to ensure the development is carried out in accordance with the approved details and in the interests of amenity.

2. (E2) Reserved Matters Time Limit

The development on Plot 4 hereby permitted shall be begun before the expiration of seven years from the date of the original permission (15.04.2016), or before the expiration of two years from the date of the approval of the last reserved matters application, whichever is the later.

Reason: This condition is imposed by virtue of the provisions of the Planning & Compulsory Purchase Act 2004 and to prevent the accumulation of unimplemented planning permissions.

3. (E3) Construction Environmental Management Plan

The construction of the Plot 4 development above Podium level (and excluding any temporary landscaping proposals) shall not commence until a CEMP in relation to the construction works for the Plot 4 development have been submitted to and approved by the Council and construction of the development shall be carried out in accordance with the approved plan.

Reasons: To ensure there are no adverse impacts on the free flow of traffic on local roads and to safeguard the amenities of the area consistent with Policies T4, T7 and D14 of the London Plan 2021, Policies SP0 of the Haringey Local Plan 2017 and with Policy DM1 of The Development Management DPD 2017.

4. (E4) Air Quality and Dust Management Plan

The construction of the Plot 4 development above Podium level (and excluding any temporary landscaping proposals) shall not commence until an Air Quality and Dust Management Plan in relation to the construction works for the Plot 4 development have been submitted to and approved by the Council and construction of the development shall be carried out in accordance with the approved plan.

Reason: To protect the environment and amenities of the locality as required by Policy SI1 of the London Plan (2021).

5. (E5) Construction Waste Management Plan

The construction of the Plot 4 development above Podium level (and excluding any temporary landscaping proposals) shall not commence until a Construction Waste Management Plan in relation to the construction works for the Plot 4 development have been submitted to and approved by the Council and construction of the development shall be carried out in accordance with the approved plan.

Reason: To promote a sustainable development consistent with Policies SP0, SP4 and SP6 of the Haringey Local Plan 2017.

6. (E6) Construction Hours

No demolition, deliveries or construction or building works associated with the construction of the Plot 4 development to be carried out outside the hours of 08:00-20:00 unless otherwise agreed in writing by the Council.

Reason: In order to ensure that the proposal does not prejudice the enjoyment of neighbouring occupiers of their properties consistent with Policy DM1 of The Development Management DPD 2017.

7. (E7) Piling Method Statement

No piling shall take place during the construction phase of the Plot 4 development until a piling method statement (detailing the depth and type of piling to be undertaken and the methodology by which such piling will be carried out, including measures to prevent and minimise the potential for damage to subsurface sewerage infrastructure, and the programme for the works) has been submitted to and approved in writing by the Council in consultation with Thames Water. Any piling on Plot 4 must be undertaken in accordance with the terms of the approved piling method statement.

Reason: To prevent the contamination of the underlying aquifer and to protect REASON: The proposed works will be in close proximity to underground sewerage utility infrastructure. Piling has the potential to impact on local underground sewerage utility infrastructure.

8. (E8) Lighting

Prior to the first occupation of the Plot 4 development an external lighting strategy for the Plot 4 development shall be submitted to and approved in writing by the Council and the development shall be implemented in accordance with the approved strategy.

Reason: To protect public safety and the amenities of neighbouring residents.

9. (E9) Waste and Refuse

A waste and refuse strategy for the Plot 4 development to be submitted and approved by the Council prior to occupation of the Plot 4 development and the development shall be implemented in accordance with the approved strategy.

Reason: In order to protect the amenities of the locality and to comply with Policy DM4 of The Development Management DPD 2017 and Policies SI 7 and SI 8 of the London Plan 2021.

10. (E10) Landscape Management

Within 1 year of commencing the Plot 4 development the applicant shall submit a landscape maintenance scheme for the Plot 4 development for approval by the Council and the development shall be implemented in accordance with the approved scheme.

Reason: To ensure a satisfactory setting for the proposed development in the interests of the visual amenity of the area consistent with Policy G7 of the London Local Plan 2021, Policy SP11 of the Haringey Local Plan 2017 and Policy DM1 of The Development Management DPD 2017.

11. (E11) External Climbing Wall

The external climbing wall shall not be in use between the hours 23:00 – 07:00.

Reason: This permission is given to facilitate the beneficial use of the premises whilst ensuring that the amenities of adjacent residential properties are not diminished consistent with Policy DM1 of The Development Management DPD 2017.

12. (E12) Contamination

Prior to the commencement of development of sub structure works on Plot 4 development:

- a. A Desktop study shall be carried out which shall include the identification of previous uses, potential contaminants that might be expected, given those uses, and other relevant information. Using this information, a diagrammatical representation (Conceptual Model) for the site of all potential contaminant sources, pathways and receptors shall be produced. The desktop study and Conceptual Model shall be submitted to the Local Planning Authority. If the desktop study and Conceptual Model indicate no risk of harm, development shall not commence until approved in writing by the Local Planning Authority.
- b. If the desktop study and Conceptual Model indicate any risk of harm, a site investigation shall be designed for the site using information obtained from the desktop study and Conceptual Model. This shall be submitted to, and approved in writing by the Local Planning Authority prior to that investigation being carried out on site. The investigation must be comprehensive enough to enable:-
 - a risk assessment to be undertaken,
 - refinement of the Conceptual Model, and
 - the development of a Method Statement detailing the remediation requirements.

The risk assessment and refined Conceptual Model shall be submitted, along with the site investigation report, to the Local Planning Authority.

c. If the risk assessment and refined Conceptual Model indicate any risk of harm, a Method Statement detailing the remediation requirements, using the information obtained from the site investigation, and also detailing any post remedial monitoring shall be submitted to, and approved in writing by, the Local Planning Authority prior to that remediation being carried out on site.

Reason: To ensure the development can be implemented and occupied with adequate regard for environmental and public safety in accordance with Policy SI1 of the London Plan 2021 and Policy DM23 of The Development Management DPD 2017.

13. (E13) Contamination Remediation

Where remediation of contamination on the Plot 4 site is required completion of the remediation detailed in the method statement shall be carried out and a report that provides verification that the required works have been carried out, shall be submitted to, and approved in writing by the Local Planning Authority before the Plot 4 development is occupied.

Reason: To ensure the development can be implemented and occupied with adequate regard for environmental and public safety in accordance with Policy SI1 of the London Plan 2021 and Policy DM23 of The Development Management DPD 2017.

14. (E14) Energy Centre Flues

Full details of the location and appearance of the flues, including height, design, location and siting for the Plot 4 development shall be submitted and approved by the Council before installation of the flues on Plot 4.

Reason: To ensure the development can be implemented and occupied with adequate regard for environmental and public safety in accordance with Policy SI1 of the London Plan 2021 and Policy DM23 of The Development Management DPD 2017.

15. (E15) Cooling Demand

Further information shall be provided on the cooling demand together with an overheating strategy (complying with CIBSE TH49) and the submission of detailed thermal modelling for Plot 4 shall be submitted and approved by the Council prior to the commencement of work on Plot 4.

Reason: To ensure that a proportion of the energy requirement of the development is produced by on-site renewable energy sources to comply with Policy SI4 of the London Plan 2021 and Policies SP0 and SP4 of the Haringey Local Plan 2017 and Policy DM21 of The Development Management DPD 2017.

16. (E16) **Telecommunications**

Prior to construction of the of the Extreme Sports Building supper structure a Television Reception Mitigation scheme shall be submitted to and approved by the Council and the development shall be carried out in accordance with the approved scheme

Reason: In order to ensure that the proposal does not prejudice the enjoyment of neighbouring occupiers of their properties.

17. (A5) Business and Community Liaison Construction Group

For the duration of the construction phase of development and for five years after the first occupation of the Stadium whichever is the later the Applicant will establish and maintain a Liaison Group having the purpose of:

- a) informing local residents and businesses of the design and development proposals;
- b) informing local residents and businesses of progress of preconstruction and construction activities;
- c) considering methods of working such as hours and site traffic;
- d) providing local residents and businesses with an initial contact for information relating to the development and for comments or complaints regarding the development with the view of resolving any concerns that might arise;
- e) producing a leaflet prior to commencement of demolition for distribution to local residents and businesses identifying progress of the Development and which shall include an invitation to register an interest in the Liaison Group;
- f) providing advanced notice of exceptional works or deliveries;
- g) providing telephone contacts for resident's advice and concerns.

The terms of reference for the Liaison Group should be submitted to the Council for approval prior to commencement of the development. The Liaison Group will meet at least once every month with the first meeting taking place one month prior to the commencement of development and the meetings shall become bimonthly after the expiry of a period of four (4) months thereafter or at such longer period as the Liaison Group shall agree.

Reason: In order to ensure satisfactory communication with residents, businesses and local stakeholders throughout the construction of the development.

18. (A6) Conformity with Environmental Statement

The development is to be constructed in accordance with the standards etc. set out in the Environmental Statement accompanying the planning application.

Reason: To ensure the development complies with the Town and Country Planning (Environmental Impact Assessment) Regulations 2011 as amended and that it has an acceptable impact on the environment.

19. (A8) Materials

Full details of the development, including samples of all materials to be used for the external surfaces of each phase of the development as set out in the agreed phasing plan included in the section 106 agreement shall be submitted to, and approved in writing by, the Council prior to the relevant material being installed into the relevant phase of development. Samples shall include sample panels, glazing and a roofing material sample combined with a schedule of the exact product references.

Reason: In order for the Local Planning Authority to retain control over the exact materials to be used for the proposed development and to assess the suitability of the samples submitted in the interests of visual amenity consistent with Policy D3 of the London Plan 2021, Policy SP11 of the Haringey Local Plan 2017 and Policy DM1 of The Development Management DPD 2017.

20. (A9) Materials Boards

All approved materials for each Plot shall be erected in the form of a samples board to be retained on the site of each Plot throughout the works period for the Plot concerned and the relevant parts of the works shall not be carried out otherwise than in accordance with the approved details.

Reason: In order for the Local Planning Authority to retain control over the exact materials to be used for the proposed development and to assess the suitability of the samples submitted in the interests of visual amenity consistent with Policy D3 of the London Plan 2021, Policy SP11 of the Haringey Local Plan 2017 and Policy DM1 of The Development Management DPD 2017.

21. (A10) Flood Risk Management

The development shall only be carried out in accordance with the approved Flood Risk Assessment (FRA).

Reason: To promote a sustainable development consistent with Policy SI2 of the London Plan 2021 and Policies SP0, SP4 and SP6 of the Haringey Local Plan 2017.

22. (A11) Drainage

The development shall be carried out in accordance with the Drainage Strategy and the details for the drainage of each Plot shall be submitted to and approved by the Council in advance of commencement of development for that phase (excepting any works of demolition or piling).

Reason: To promote a sustainable development consistent with Policy SI13 of the London Plan 2021, Policies SP0, SP4 and SP6 of the Haringey Local Plan 2017 and Policy DM24 of The Development Management DPD 2017.

23. (A13) Plant Noise

No plant or machinery in operation shall omit noise that exceeds the maximum noise levels set out in Table 13.19 of the Environmental Statement September 2015 (noise levels to be confirmed).

Reason: In order to protect the amenities of nearby residential occupiers consistent with Policy D14 of the London Plan 2021 and Policies DM1 and DM23 of The Development Management DPD 2017.

24. (A14) Plant and Machinery

All plant and machinery shall meet Stage IIIA of EU Directive 97/68/ EC for both NOx and PM and all Non-Road Mobile Machinery (NRMM) and plant to be used on the site of net power between 37kW and 560 kW shall be registered at <u>http://nrmm.london/</u>.

Reason: To protect local air quality and comply with SI1 of the London Plan and the GLA Non Road Mobile Machinery (NRMM) Low Emission Zone.

25. (A17) Carbon Savings

Further details of how the carbon savings for the development have been calculated shall be submitted to and approved by the Council prior to the submission of the final reserved matters application.

Reason: In order to ensure an appropriate level of energy efficiency and sustainability is provided by the development consistent with Policies SI2, SI3 and SI4 of the London Plan 2021 and Policies SP0 and SP4 of the Haringey Local Plan 2017.

Informatives

Original Planning Permission

The original planning permission HGY/2015/3000 still stands and all its conditions and informatives still apply, in particular materials, landscaping, bio-diversity play space, lighting, wheelchair units and SuDS conditions include ongoing requirements. This approval and that permission should be read together.

Working with the applicant (LBH Development Management)

INFORMATIVE: In dealing with this application, Haringey Council has implemented the requirements of the National Planning Policy Framework and of the Town and Country Planning (Development Management Procedure) (England) Order 2015 (as amended) to foster the delivery of sustainable development in a positive and proactive manner.

Numbering and naming of new development (LBH Street Naming and Numbering)

INFORMATIVE: The new development will require naming. The applicant should contact the Local Land Charges and Street Naming and Numbering Team at least six weeks before the development is occupied (020 8489 5573) to arrange for the allocation of a suitable address.

Sprinkler installation (London Fire Brigade)

INFORMATIVE: The authority strongly recommends that sprinklers are considered for new development and major alterations to existing premises particularly where the proposals relate to schools and care homes. Sprinklers systems installed in buildings can significantly reduce the damage caused by fire and the consequential costs to businesses and housing providers and can reduce the risk to like. The Brigade opinion is that there are opportunities for developers and building owners to install sprinklers systems in order to save money save property and protect the lives of the occupier. Please note that it is our policy to regularly advise our elected members about this issue.

Community Infrastructure Levy

INFORMATIVE: Based on the information given on the plans, the Mayor's CIL charge will be \pounds 151,375.00 (2500.0 sqm x \pounds 60.55) (Indexation included)). This will be collected by Haringey after the scheme is implemented and could be subject to surcharges for failure to assume liability, for failure to submit a commencement notice and/or for late payment, and subject to indexation in line with the construction costs index.

Appendix 1 List of application documents

POP-4494-PLN-GA-0119 - REV 00
POP-4494-PLN-GA-0120 - REV 00
POP-4494-PLN-PP-0400 - REV 01
POP-4494-PLN-PP-0401 - REV 01
POP-4494-PLN-PP-0402 - REV 01
POP-4494-PLN-PP-0403 - REV 01
POP-4494-PLN-PP-0404 - REV 01
POP-4494-PLN-PP-0405 – REV 01
POP-4494-PLN-PP-0406 - REV 01
POP-4494-PLN-PP-0407 - REV 01
POP-4494-PLN-PP-0408 - REV 01
POP-4494-PLN-PP-0410 - REV 01
POP-4494-PLN-PP-0411 – REV 01
POP-4494-PLN-PP-0412 - REV 01
POP-4494-PLN-PP-0413 - REV 01
POP-4494-PLN-PP-0414 - REV 01
POP-4494-PLN-PP-0415 – REV 01
POP-4494-PLN-PP-0416 - REV 01
POP-4494-PLN-PP-0417 – REV 01

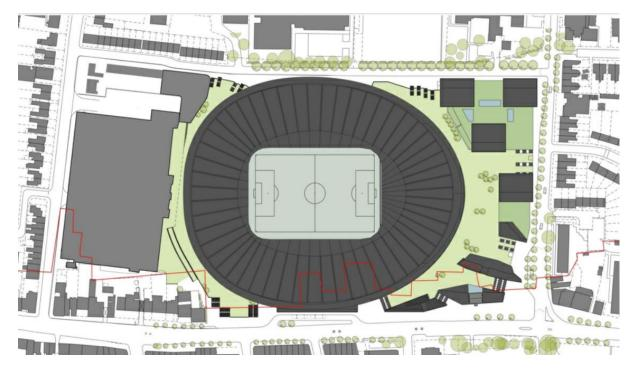
POP-4494-PLN-PP-0418 - REV 01 POP-4494-PLN-PP-0419 - REV 01 POP-4494-PLN-IP-0420 - REV 01 POP-4494-PLN-IP-0421 - REV 01 POP-4494-PLN-IP-0422 - REV 01 POP-4494-PLN-IP-0423 - REV 01 POP-4494-PLN-IP-0424 - REV 01 POP-4494-PLN-IP-0425 - REV 01 POP-4494-PLN-IP-0426 - REV 01 POP-4494-PLN-IP-0427 - REV 01 POP-4494-PLN-IP-0428 - REV 01 POP-4494-PLN-IP-0429 - REV 01 POP-4494-PLN-EL-0430 - REV 01 POP-4494-PLN-EL-0431 - REV 01 POP-4494-PLN-EL-0432 - REV 01 POP-4494-PLN-EL-0433 - REV 01 POP-4494-PLN-SC-0440 - REV 01 POP-4494-PLN-SC-0441 - REV 01

Design and Access Statement S10 Extract (April 2021)

Appendix 2 – Summary of consultation responses

Stakeholder	Representations	Officer comments
INTERNAL		
Design Officer	Impressed at the design quality and architectural ingenuity of those proposals, and am entirely happy to commend those proposals as an excellent piece of design. The principle, including its bulk and height, were established at the time of the original Reserved Mattes Approval, with a promise that the detailed design would be along the lines now detailed, with an abstract rock-like quality appropriate for its intended use, distinctive and different, forming a family with the other individual and distinctive buildings in this distinctive landscape of the raised podium around the much greater scale of the stadium itself, whilst at the same time this proposal will have a rational and humane relationship to the more traditional street frontage to Park Lane on its south side, with a clearly identifiable entrance in a spacious, handsomely paved frontage.	
Transportation	The proposal is acceptable in transport terms, providing all relevant planning obligations and conditions relating to transport remain binding as part of any planning consent.	Noted. All relevant obligations and conditions relating to transport imposed on the original hybrid permission remain in place.
Conservation Officer	No objection.	Noted.
EXTERNAL		
Environment Agency	We have no comments on the RMA.	Noted.
Historic England	On the basis of the information available to date, we do	Noted.
	not wish to offer any comments. It is not necessary for us to be consulted on this application again, unless there are material changes to the proposals.	

Stakeholder	Representations	Officer comments
London Borough of Waltham Forest	The London Borough of Waltham Forest (Planning) does not wish to make any comments in relation to this application.	Noted.
London Borough of Barnet	Raises no objection.	Noted.
London Borough of Islington	Raises no objection.	Noted.
NEIGHBOURING PROPERTIES		
Neighbouring occupier	Objects – the site should be used for housing.	Noted. The proposed use was agreed in granting the hybrid consent. The sue is supported by policy including the NT7 Site Allocation in the Tottenham AAP
Neighbouring occupier	The Council should put in full time residents parking before any building work takes place to stop builders/employees parking their cars in local residents parking spaces.	Noted. Transport impacts considered acceptable in granting Hybrid consent. Conditions in place to mitigate such matters.
	Noise and dust from the first phase of building work was damaging and stressful to mental health.	Noted. Conditions in place to mitigate this.
Neighbouring occupier	The building doesn't seem to reflect any ambition with regard to its energy strategy or sustainability.	The scheme achieves an highest level of sustainability and carbon reduction feasible.
Neighbouring occupier	Support - I would like the project to go ahead.	Noted.



APPENDIX 3 – Plans and Images

Site Plan of the whole stadium redevelopment site.




Indicative view of Extreme Sports Centre, situated between the hotel and residential quarter.



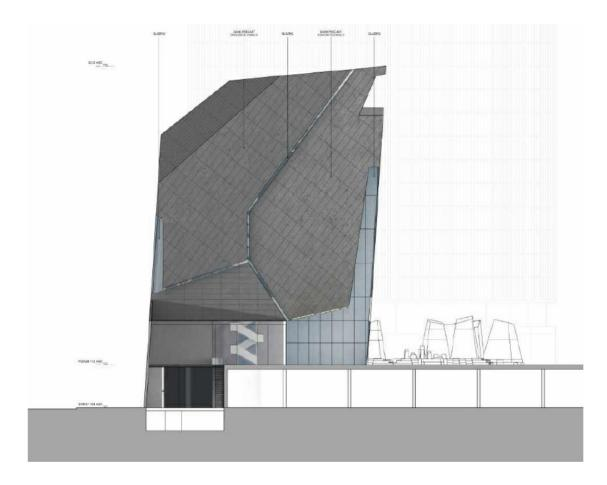
Indicative view of the Extreme Sports Centre from the podium south of the Stadium.

Page 77



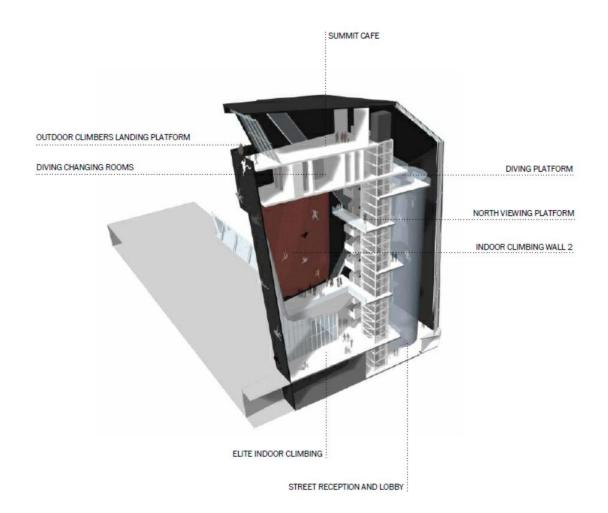
South Elevation

Page 78



East Elevation





Internal view showing how the Extreme Sports Centre would work.

Agenda Item 10

Planning Sub Committee – 8 June 2021

REPORT FOR CONSIDERATION AT PLANNING SUB-COMMITTEE

1. APPLICATION DETAILS

Reference No: HGY/2021/0723 Ward: Bruce Grove

Address: 551B High Road N17 6SB

Proposal: Proposed part-demolition of, and first floor extension to the existing building (551B High Road) and erection part 3 and 4 storey extensions to deliver flexible workspaces (Use Class E(g)(i) above a new ground floor café/community hub (Use Class E(b) F1(a) and F2(b)) with creation of two new community yard spaces and associated cycle storage.

Applicant: Haringey Council

Ownership: Council

Case Officer Contact: Roland Sheldon

Site Visit Date: 06/05/2021

Date received: 02/03/2021 Last amended date: 19/05/2021

1.1 This application is being considered at Planning Sub-Committee, as the Council is the applicant.

1.2 SUMMARY OF KEY REASONS FOR RECOMMENDATION

- The principle of providing additional employment floor space and a community café in a sustainable town centre location is welcomed
- The innovative and contemporary design would complement and enhance the existing locally listed building and preserve the character and appearance of the Bruce Grove Conservation Area
- The loss of trees would be compensated by the introduction of well-landscaped courtyards and an improved public realm
- The impact on neighbouring amenity is considered to be acceptable

2. **RECOMMENDATION**

2.1 That the Committee resolve to GRANT planning permission and that the Head of Development Management or Assistant Director for Planning, Building Standards and Sustainability (PBSS) is authorised to issue the planning permission and impose conditions and informatives.

2.2 That delegated authority be granted to the Head of Development Management or the Assistant Director PBSS to make any alterations, additions or deletions to the recommended conditions as set out in this report and to further delegate this power provided this authority shall be exercised in consultation with the Chair (or in their absence the Vice-Chair) of the Sub-Committee.

Conditions (the full text of recommended conditions is contained in part 9 of this report).

- 1) Development begun no later than three years from date of decision
- 2) In accordance with approved plans
- 3) Further details of materials and design submitted for approval
- 4) Renovation of existing façade statement
- 5) Building management plan
- 6) Soft and hard landscaping scheme and details of boundary treatment
- 7) Arboricultural Method Statement and Tree Protection Method Statement
- 8) Restriction on use class
- 9) Waste and recycling storage and collection management plan
- 10) Contamination I
- 11) Contamination II
- 12) Cycle parking
- 13) Delivery and servicing plan
- 14) Construction management plan
- 15) Wheelchair accessible parking
- 16) Details of lighting
- 17) Designing out crime
- 18) Piling
- 19) Energy Statement
- 20) Details of green / living roof
- 21) Ecology details
- 22) Details of SUDS

Informatives

- 1) Co-operation
- 2) CIL liable
- 3) Hours of construction
- 4) Party Wall Act
- 5) Street Numbering
- 6) London Fire Brigade
- 7) Thames Water informative (groundwater risk management permit)
- 8) Thames Water informative (discharge to public sewer)
- 9) Thames Water informative (water pressure)

- 10) Network Rail informatives
- 11) Asbestos clearance
- 12)
- Avoid clearance works during bird breeding season In the event that members choose to make a decision contrary to officers' 2.3 recommendation members will need to state their reasons.

CONTENTS

- 3. PROPOSED DEVELOPMENT AND SITE LOCATION DETAILS
- 4. CONSULATION RESPONSE
- 5. LOCAL REPRESENTATIONS
- 6. MATERIAL PLANNING CONSIDERATIONS
- 7. COMMUNITY INFRASTRUCTURE LEVY
- 8. RECOMMENDATION
- 9. PLANNING CONDITIONS & INFORMATIVES

APPENDICES:

- Appendix 1 Consultation Responses Internal and External Consultees
- Appendix 2 Plans & Images
- Appendix 3 QRP Reports

3.0 PROPOSED DEVELOPMENT AND SITE LOCATION DETAILS

Proposed development

3.1 This is a proposal for the part-demolition of, and first floor extension to the existing building (551B High Road) and erection part 3 and 4 storey extensions to deliver flexible workspaces (Use Class E(g)(i) above a new ground floor café/community hub (Use Class E(b) F1(a) and F2(b)) with creation of two new community yard spaces and associated cycle storage.

Site and Surroundings

- 3.2 The application site contains land to the rear of 547-557 Tottenham High Road, N17. The site boundary stretches from the High Road up to the existing building on site, from where it tapers to the north and south. The site currently contains a single storey building no. 551b High Road, which has been in use most recently as a church. The building is Locally Listed. To the north of the site is the locally listed historic former brewery building, accessed via Morrison Yard. The west of the site is bound by the embankment of the overground rail track under Network Rail ownership. This embankment is an ecological corridor as designated in the Local Plan.
- 3.3 The rear of adjacent 3-storey properties on the western side of Tottenham High Road form the eastern boundary of the site. In close proximity to no. 551B itself is the rear of no. 549 High Road, which is in use as a café at ground floor level with residential use at upper floor levels. The south of the site is a largely disused section of car park.
- 3.4 There is a cluster of Locally Listed buildings both within and surrounding the site, with nos. 551, 551a, 551b and 549 all being Locally Listed. Across the street from the site on the eastern side of Tottenham High Road, nos. 554 to 538 form a terrace of locally listed buildings. The site is located within the Bruce Grove Conservation Area and is also located to the rear of the Bruce Grove/Tottenham High Road Primary Shopping Area.

Relevant Planning and Enforcement history

551b High Road, London, N17

OLD/1986/0546: 17/7/86 Change of use of single storey building from office to church and day nursery – Granted

4.0 CONSULTATION RESPONSE (SUMMARY)

Internal:

- 1) LBH Pollution: No objections subject to conditions
- 2) LBH Carbon Management: No objections subject to conditions
- 3) LBH Thames Water: No objection subject to conditions and informatives
- LBH Conservation: No objections subject to conditions requiring further details of materials and detailing
- 5) LBH Transportation: No objection subject to conditions
- 6) LBH Lighting: No information was submitted regarding lighting

External:

- 1) TFL: Transport for London: Following the submission of additional information from the applicant, if the Council are satisfied that a delivery servicing plan can be handled by condition, no objection to the proposal.
- 2) Network Rail: The applicant has been engaging in discussions with Network Rail. No objections to the development.
- 3) Thames Water: No objection subject to recommended condition and informatives

Quality Review Panel

- 4.1 The scheme has evolved through the pre-application process in conjunction with the Quality Review Panel (QRP). It has been presented at 2 QRP meetings, the first in July 2019 and the second in December 2020.
- 4.2 The QRP commended the overall initiative to exploit the potential of the Gatehouse (The Locally Listed Building) and whilst some concern was raised with regards to number of contrasting materials, the broad approach to the massing, with a more informal, lighter-weight structure above the solid base of the existing building was supported, with the garden areas likely to provide a great asset for the development and local community. The amended massing allows views of the tree line to the rear of the site to be retained and was supported.
- 4.3 The notes from the QRP are set out in Appendix 3.

5. LOCAL REPRESENTATIONS

- 5.1 The following were consulted:
 - 182 neighbouring properties
 - Bruce Grove Residents Network
 - Tottenham CAAC
 - 2 x site notices were erected close to the site
 - Press notice published

5.2 The number of representations received from neighbours, local groups etc in response to notification and publicity of the application were as follows:

No of individual responses: Objecting: 0 Supporting: 2 Others: 1

- 5.3 The issues raised in representations that are material to the determination of the application are set out in Appendix 2 and summarised as follows:
 - Overall support for the scheme
 - Support for scheme, but suggestions put forward for how they considered the design could be improved

6 MATERIAL PLANNING CONSIDERATIONS

- 6.1 The main planning issues raised by the proposed development are:
 - 1. Principle of development;
 - 2. Design and heritage;
 - 3. Inclusive access;
 - 4. Impact on the amenity of adjoining occupiers;
 - 5. Parking and highway safety;
 - 6. Trees, ecology and landscaping;
 - 7. Energy and sustainability;
 - 8. Flood risk and drainage; and
 - 9. Waste and recycling.

Principle of the development

New employment facility

- 6.2 Paragraph 80 of the National Planning Policy Framework (NPPF) states that planning policies and decisions should help create the conditions in which businesses can invest, expand and adapt. Significant weight should be placed on the need to support economic growth and productivity, taking into account both local business needs and wider opportunities for development.
- 6.3 London Plan 2021 (LP) Policy GG2 outlines that those involved in planning and development must enable the development of brownfield land, particularly in Opportunity Areas, on surplus public sector land, and sites within and on the edge of town centres, as well as utilising small sites. They should also prioritise sites which are well-connected by existing or planned public transport, and proactively explore the potential to intensify the use of land to support additional homes and workspaces, promoting higher density development, particularly in

locations that are well-connected to jobs, services, infrastructure and amenities by public transport, walking and cycling. The site is public sector land and a 'small site'.

- 6.4 LP policy E1 (Offices) states that improvements to the quality, flexibility and adaptability of office space of different sizes (for micro, small, medium-sized and larger enterprises) should be supported by new office provision, refurbishment and mixed-use development. The diverse office markets of inner and outer London should be consolidated and where viable extended, focusing new development in town centres and other existing office clusters supported by improvements to walking, cycling and public transport connectivity, including amongst others in locally-orientated, town centre office provision to meet local needs.
- 6.5 LP policy GG5 requires those involved in planning and development to plan for sufficient employment and industrial space in the right locations to support economic development and regeneration.
- 6.6 LP Policy D6 seeks to optimise the potential of sites, having regard to local context, design principles, public transport accessibility and capacity of existing and future transport services.
- 6.7 Policy SP8 of Haringey Local Plan states that it is an aspiration of the Council to provide an additional 23,800m2 of Class B floor space within the Borough by 2026. The policy states this can be achieved through the provision of B1(a)/(b) floorspace as part of mixed-use development on suitable sites, including town centre sites. Policy SP8 also states that the provision of new and improved Class B floor space can support the Council's local employment and regeneration aims.
- 6.8 Part A of DM policy DM40 states that on non-designated employment sites within highly accessible or otherwise sustainable locations, the Council will support proposals for mixed-use, employment-led development.
- 6.9 The proposed development would provide approximately 700m2 of useable office space over 4 floors, with a community café/hub located on the ground floor with flexible workspaces above. At ground level, 2 landscaped courtyards are proposed to the north and south providing amenity and service spaces. The proposal would provide rental rates for the café and offices set below market rates, which is aimed to encourage local businesses to stay in the area. Whilst this would not be controlled through the planning permission, it is understood the grant funding for the scheme will require this. The scheme will specifically target small and new businesses with its accessible workspace.
- 6.10 The principle of the proposed development would comply with the above policy objectives, as it would serve to exploit the potential of the site to support regeneration and diversify the local economy of Bruce Grove, introducing flexible

employment workspace to the area, in addition to introducing appropriate ancillary uses to the site and improvements to the public realm.

6.11 The project is jointly funded by the Mayor of London's Good Growth Fund and Haringey Council. It has also been conditionally funded by Future High Streets Fund on behalf of the Department for Digital, Culture, Media & Sport to support the regeneration of high streets.

Loss of existing community facility

6.12 DM policy DM49 states that the Council will seek to protect existing social and community facilities unless a replacement facility is provided which meets the needs of the community. The Council will consider supporting the consolidation of equal or enhanced provision to meet an identified need. Whilst the existing community facility – most recently used as a place of worship – would be lost as part of the proposal, it would be replaced by a community café/hub. The community café/hub would be available at a discounted rate that would serve to provide employment opportunities for local residents. A community exhibition space/gallery is envisaged as being provided on the ground floor which could be used for co-working during the day and community activities in the evening. As such, officers consider that the development is in general compliance with DM49 in delivering a replacement facility of significant community value.

Design and heritage

- 6.13 The site is located within the Bruce Grove Conservation Area. When considering the impact of a proposed development on the significance of a designated heritage asset (in this case the conservation area and locally listed buildings), great weight should be given to the asset's conservation. London Plan (2021) policies emphasise the importance of high-quality and seek to optimise site capacity through a design-led approach. Policy D3 'Delivering good design' states that development proposals should enhance local context by delivering buildings and spaces that positively respond to local distinctiveness through their layout, orientation, scale, appearance and shape, with due regard to street hierarchy, building types, forms and proportions.
- 6.14 Local Plan Policy SP11 (2017) and Development Management Development Plan Document (DPD) Policy DM1 seek to secure the highest standard of design which respects local context and character to contribute to the creation and enhancement of Haringey's sense of place and identity. DPD Policy DM1 'Delivering High Quality Design' requires development proposals to meet a range of criteria having regard to the following: building heights; form, scale and massing prevailing around the site; urban grain; sense of enclosure and where appropriate following existing building lines; rhythm of neighbouring or local regular plot and building widths; active, lively frontages to public realm; and distinctive local architectural styles, detailing and materials.

- 6.15 London Plan Policy HC1 seeks to ensure that development proposals affecting heritage assets and their settings, should conserve their significance. This policy applies to designated and non-designated heritage assets. Local Plan Policy SP12 and DPD Policy DM9 set out the Council's approach to the management, conservation and enhancement of the Borough's historic environment.
- 6.16 DPD Policy DM9 states that proposals affecting a designated or non-designated heritage asset will be assessed against the significance of the asset and its setting, and the impact of the proposals on that significance; setting out a range of issues which will be taken into account.

Massing and design

- 6.17 As noted above, Haringey's QRP supported the scheme and stated that the broad approach to the massing, with a more informal, lighter-weight structure above the solid base of the existing building was supported.
- 6.18 The proposed development would see a part single, 2, 3 and 4 storey building introduced to the site that incorporates the existing historic façade of the locally listed building. The scale, massing and design of the development results from a detailed analysis of the constraints of the site and attempts to respond sympathetically to the heritage assets within and surrounding the site and the wider conservation area. A small recessed single storey element would be erected above the retained historic building with two primary 4 and 3 storey volumes placed at the southern and northern end of it. To respect the neoclassical façade, the first floor element would be set back 3 metres with a lightweight glazed frontage. The two larger elements would be clad in a bronzed anodised mesh. The ground floor of the extensions would have a light lime washed brickwork which would blend harmoniously with the historic façade of the retained building.
- 6.19 The division of massing of the building would ensure the existing historic building would not be overwhelmed by the extensions when viewed from the High Road entrance to the site, and are sufficiently set-back to ensure that their bulk, massing and height would not result in them having a visually dominant appearance when viewed from the High Road or other wider surrounding vantage points, and would not exceed the height of the adjacent Tottenham Brewery building to the north of the site.
- 6.20 Further details of the specific materials to be used for the development in addition to further details, including detailed sectional drawings showing junctions between the existing and proposed building and fenestration detailing will be required by condition, in order to ensure that a satisfactory standard of design is achieved. A method statement for the renovation of the retained façade will also be conditioned.

6.21 Subject to compliance with these conditions, the development would introduce an innovative contemporary development that imaginatively responds to the constraints of the site and its surroundings, that would respect the heritage assets within and surrounding the site and would preserve the character and appearance of the conservation area and have minimal adverse impacts on locally listed buildings. The NPPF para 200 advises that proposals that preserve those elements of the setting that make a positive contribution to the asset (or which better reveal its significance) should be treated favourably.

Layout and access

- 6.22 The layout seeks to balance the semi-public and private nature of the development. Entrance into the ground floor would be into the café space. Co-working workspace alongside meetings rooms would also be provided at ground floor level, with access to the upper floors provided by a central lift and staircases located at the northern and southern wings of the building.
- 6.23 The public realm around the building would be improved with 2 landscaped courtyards. One would be available for users of the community café/hub to the north. The southern courtyard would have restricted access to be used in conjunction with the office space within the development.
- 6.24 Responsibility for security and access within the site would be the responsibility of the eventual occupiers of the development. Full compliance and accreditation with Secured By Design Standards will be required to be confirmed by condition prior to first occupation of the development.

Inclusive access

- 6.25 London Plan Policy D5 requires all new development to achieve the highest standard of accessible and inclusive design, seeking to ensure new development can be used easily and with dignity by all. DPD Policy DM2 also requires new developments to be designed so that they can be used safely, easily and with dignity by all.
- 6.26 Level sheltered access would be provided via the northern ground floor entrance with the provision of a lift to all upper floors from the central area of the ground floor. A fully accessible toilet with shower facility would also be provided on the ground and first floor, with a wheelchair access toilet also provided on the third floor. The proposed development would provide an acceptably inclusive development for all future users and visitors.

Impact on the amenity of adjoining occupiers

- 6.27 London Plan Policy D6 outlines that design must not be detrimental to the amenity of surrounding housing, in specific stating that proposals should provide sufficient daylight and sunlight to surrounding housing that is appropriate for its context, while also minimising overshadowing. London Plan Policy D14 requires development proposals to reduce, manage and mitigate noise impacts.
- 6.28 DPD Policy DM1 'Delivering High Quality Design' states that development proposals must ensure a high standard of privacy and amenity for a development's users and neighbours. Specifically, proposals are required to provide appropriate sunlight, daylight and aspects to adjacent buildings and land, and to provide an appropriate amount of privacy to neighbouring properties to avoid overlooking and loss of privacy and detriment to amenity of neighbouring resident.
- 6.29 The residential properties in closest proximity to the proposed development are the first and second floor rear flats in no. 549 High Road, that have rear facing kitchen windows. The kitchen windows would be within close proximity to the proposed 4-storey extension and outlook and light from them would inevitably be reduced by the introduction of the new building. Whilst it is acknowledged that there would be a reduction in daylight and outlook received in these kitchens, the outlook from the primary living spaces are within the living rooms which have windows orientated towards the north and therefore would be largely unaffected by the proposal. As such a satisfactory outlook would be maintained from the principal habitable room of each of these flats.
- 6.30 In terms of privacy these first and second floor windows would also be in close proximity to a first floor window serving part of the open plan first floor office. However, these windows would not be directly aligned with the windows of the new development and mesh panelling would be affixed to the first floor window of the office to limit views between the affected windows. The floor plans of these 2 flats show that a stairwell obscures approximately half the width of these windows, and therefore views out of the windows for users of the flats are already restricted. Taking into consideration that the windows are not directly aligned with each other, the application of mesh panelling, the limited views from these neighbouring windows, officers do not consider the development would result in an unacceptable impact on privacy levels of these neighbouring occupants.
- 6.31 In terms of the impact on other buildings the proposed 4 storey element to the south would not interfere with outlook of the residential occupants of no. 545 High Road, which are located further south of this part of the proposed building. No. 547 High Road to the south does not contain residential accommodation so there would be no impact on residential amenity at this property.
- 6.32 The narrow scale, siting and massing of the 3-storey element of the building is set an adequate distance away to ensure that its bulk, massing and scale would

not result in an unacceptable loss of light, outlook or create visually overbearing impact on the occupants of flats within the upper floors of nos. 551-557 High Road.

- 6.33 In terms of shading, given the 3-storey L-shape massing and scale of no. 549 High Road, the west and north facing windows serving the residential units within this property are already overshadowed by no. 549 itself throughout the day as evidenced by the shadow analysis provided within the design and access statement submitted with the application. The submitted shading study demonstrates that the development would have a limited impact on overshadowing of adjacent buildings on the High Road itself.
- 6.34 As such, while accepting that the development would have some impact on the outlook, aspect, light and shading of the rear facing units of no. 549 High Road and to a lesser degree other flats set further away from the development, officers do not consider that it would have a significant adverse impact so as to warrant refusal.
- 6.35 The proposal would also provide scope to hold community events and activities in the evening. A restriction on the hours of use of the building, including the courtyards and roof terrace, will be imposed by a management plan condition, to ensure that any events or functions that may be proposed to take place in the café, ground floor courtyards or upper floor terrace can be undertaken without giving rise to unacceptable levels of noise or general disturbance on neighbouring occupants.
- 6.36 While the proposed development would be located close to a number of existing residential units, which would have an impact on residential amenity, officers consider that due to orientation and design of the building, this would be limited and is considered acceptable in amenity terms.

Parking and highway safety

- 6.37 London Plan Policy T1 requires all development to make the most effective use of land, reflecting its connectivity and accessibility by existing and future public transport, walking and cycling routes, and to ensure that any impacts on London's transport networks and supporting infrastructure are mitigated. Policies T4, T5 and T6 set out key principles for the assessment of development impacts on the highway network in terms of trip generation, parking demand and cycling provision.
- 6.38 Local Plan Policy SP7 'Transport' states that the Council aims to tackle climate change, improve local place shaping and public realm, and environmental and transport quality and safety by promoting public transport, walking and cycling and seeking to locate major trip generating developments in locations with good

access to public transport. This is supported by DPD Policy DM31 'Sustainable Transport'.

- 6.39 The site is located within an area with excellent public transport accessibility (PTAL) with a PTAL level of 6a, with 1 being the lowest level and 6b being the highest. Vehicular and footpath access to the site is via an adopted access road off the High Road. According to the submitted transportation statement, there are 5 spaces currently within the red line of the site within the southern courtyard, plus 3 in the access area, with a further 28 spaces located within the wider Morrison Yard itself outside of the site. Parking in the yard is controlled with permits. Deliveries and servicing of the site are understood to be currently undertaken from within Morrison Yard, although there is scope to make deliveries from the loading bay outside the site on the High Road.
- 6.40 A Transport Statement by Lillington Consultancy Ltd has been submitted as part of the submission which outlines that a parking survey was commissioned at 551b High Road during May 2019 which recorded parking levels within the site and in Morrison Yard. The survey found that the South Yard spaces had the lowest levels of parking within the site and wider Morrison Yard, with only 2 cars regularly present and the remaining spaces not used. The 3 parking spaces within the access road area were in regular use throughout the time of the survey.
- 6.41 Vehicular access into the site and into Morrison Yard would be unaffected by the development, and the existing 3 parking spaces in the site adjacent to the access road would be retained for existing leaseholders. 3 of the 5 parking spaces within the southern yard would be lost to make way for the landscaped southern courtyard, but the spaces that were in regular use during the parking survey period would be retained. Taking the results of the parking survey into account, the retention of all parking spaces that were in regular use within the site, and the fact that the development is car free, the proposal would not give rise to an adverse impact on parking conditions within the site or wider locality.
- 6.42 No additional off-street parking is proposed in association with the development, which given the excellent PTAL of the locality and the relatively small scale of the development is considered to be appropriate to be a car-free scheme. 24 cycle parking spaces are proposed which would be divided with 12 allocated for short-stay and 12 for long-stay users of the development. The level of provision comfortably exceeds minimum London Plan cycle parking requirements when applied to the development. A condition will be imposed that requires full details of secure and covered cycle parking spaces in accordance with London Cycling Design Guidelines being approved by the Local Planning Authority, prior to occupation of the development.
- 6.43 Conditions will also be imposed on the development that require the submission of a delivery and servicing plan and a construction management plan. The

conditions will be required in order to demonstrate that delivery and servicing activities and the construction process are adequately managed to minimise disruption to the local community, the pedestrian, cycle and highway networks and that other highway users experience minimal disruption and disturbance.

- 6.44 The constraints of the site have not allowed for a wheelchair-accessible parking bay to be provided within the red line boundary. The submitted Transport Statement indicates that disabled parking bay provision would be negotiated and provided within the 28-space car park of Morrison Yard.
- 6.45 Transportation officers have recommended that a Grampian condition is applied that requires an agreement to be made to accommodate a wheelchair-accessible parking bay elsewhere within Morrison Yard given the constraints of the site itself do not allow for one to be provided within the red line of the site.
- 6.46 Subject to conditions, the development is considered to be acceptable with regards to parking and highway safety considerations.

Trees, ecology and landscaping

Trees and landscaping

- 6.47 London Plan Policy G7 requires existing trees of value to be retained, and any removal to be compensated by adequate replacement. This policy further sets out that planting of new trees, especially those with large canopies, should be included within development proposals.
- 6.48 DPD Policy DM1 requires proposals demonstrate how landscaping and planting are integrated into a development as a whole, responding to trees on and close to the site.
- 6.49 In support of the application, an Arboricultural Implications Assessment produced by ROAVR Environmental has been submitted. The report identifies 20 individual trees within or surrounding the site. The majority of these trees are located within or along the Network Rail embankment to the immediate west of the site. This embankment is densely populated with trees, with trees adjacent to the development largely categorised as Category C (low quality) specimens.
- 6.50 The report highlights that it would be necessary to remove 4 trees and 2 small groups of trees in order to allow the development to be carried out. These trees are largely located on the western boundary of the site and have been subject to mechanical damage (being within Network Rail land) and the health has been impacted. An ornamental palm tree within the northern courtyard and further north a category U Poplar, require removal. The trees that are proposed to be removed, individually (with the exception of the Palm tree), are of limited amenity value, and the group value of the trees along the embankment would still be

retained following the development and continue to provide a verdant relief from their otherwise built up surroundings. Works to raise or reduce the crowns of some surrounding trees would also be required in order to allow the development to be carried out.

- 6.51 The loss of trees is considered to be offset by significant improvements to the landscape and public realm. At present, the site and the wider surroundings of the yard are largely tarmac hard surfacing. The proposal would see the introduction of two landscaped courtyards at ground level, to the north and south of the building and a café visible from the High Road that would serve to attract more passing trade and bring more activity within the yard.
- 6.52 The north and south yards would see the introduction of a detailed soft landscaping scheme that would screen the existing Network Rail fencing as well as hard surfacing improvements to replace the existing tarmac treatment. In addition to this, a landscaped terrace at first floor level is proposed, alongside green roof treatments. Taking the landscaping and public realm improvements that are proposed into consideration, officers consider that the loss of the existing trees can be mitigated. A detailed soft and hard landscaping scheme will be imposed on the development that requires details of porous hard surfacing, soft landscaping within the site and details of boundary treatments to be submitted to and approved by the Local Planning Authority (LPA).
- 6.53 A condition will also be imposed on the development that requires details of the method of construction to be set out within an Arboricultural Method Statement alongside a tree protection plan, which will set out how trees will be protected during the construction period.
- 6.54 Overall the proposal is considered to be acceptable with regards to trees and landscaping considerations.

Ecology

- 6.54 London Plan Policy G1 states London's network of green and open spaces/green features should be protected and enhanced. Policy G6 states development proposals should manage impacts on biodiversity and aim to secure net biodiversity gain.
- 6.55 DM19 states that development that has a direct or indirect adverse impact upon important ecological assets will only be permitted where the harm cannot be reasonably avoided and it has been demonstrated that appropriate mitigation can address the harm caused.
- 6.56 A Preliminary Ecological Assessment Report produced by ROAVR Environmental has been submitted as part of the planning application.

- 6.57 As part of the submitted report, a site specific survey was carried out in February 2021. The report found no evidence of protected species on site, with the potential for any protected species to be present on site or to provide a suitable habitat to be negligible to moderate. The report concludes that the site has a low nature conservation interest.
- 6.58 The report did however find the site to have moderate potential for the nesting of birds, and therefore it recommends that any such clearance works should be undertaken outside of the breeding season, generally outside of March October. An informative shall be included to this effect to advise that clearance works are carried outside this period if possible, to avoid impact on any potential nesting birds. Taking the above into consideration, the proposal would not have an unacceptable impact on the ecology value of the site.

Energy and sustainability

- 6.59 The NPPF and London Plan Policies GG6, SI2 and SI3, and Local Plan Policy SP4 sets out the approach to energy and climate change and requires developments to meet the highest standards of sustainable design, including the conservation of energy and water; ensuring designs make the most of natural systems and the conserving and enhancing the natural environment.
- 6.60 The London Plan also sets a target of 25% of the heat and power used in London to be generated through the use of localised decentralised energy systems by 2025. Where an identified future decentralised energy network exists in close proximity to a site it will be expected that the site is designed so that is can easily be connected to the future network when it is delivered. The Council's Planning Obligations SPD (October 2014) requires obligations to futureproof a potential connection to the district energy network by way of a planning obligations agreement pursuant to S106 of the TCPA 1990.
- 6.61 New development is expected to achieve the necessary energy and CO2 requirements within the London Plan and Haringey Council's Local Plan or pay an offset payment. The applicant has submitted an Energy Assessment by EDP Environmental, a Sustainability Strategy with Passive House Principles, additional details of solar PV panels on the roof of the development.
- 6.62 The proposal has been assessed by a Council Carbon Management Officer who has found it to make a 76% predicted reduction in CO2 emissions. The development will incorporate a number of sustainability measures including the use of solar PV roof panels, an air source heat pump, and the application of green roofs on different sections of the building. Conditions will be imposed that require further refining of the Energy Strategy details and details of the green roof. Subject to compliance with these conditions, the proposal development is acceptable with regards to energy and sustainability considerations.

Flood Risk and Drainage

- 6.63 Policy S1 13 (Sustainable Drainage) states that development proposals should aim to achieve greenfield run-off rates and ensure that surface water run-off is managed as close to its source as possible. Policy SP5 (Water Management and Flooding) requires developments to utilise Sustainable Urban Drainage Systems (SUDS) unless there are practical reasons for not doing so, and aim to achieve greenfield run-off rates and ensure that surface water run-off is managed as close to its source as possible in line with the drainage hierarchy. This policy also requires drainage to be designed and implemented in ways that deliver other policy objectives, including water use efficiency and quality, biodiversity, amenity and recreation. Further guidance on implementing Policy 5.13 is provided in the Mayor's Sustainable Design and Construction SPG (2014) including the design of a suitable SUDS scheme. The site is located within Flood Zone 1 and is therefore considered to have a low probability of flooding.
- 6.64 The applicant has submitted a Planning Drainage/SUDS Strategy Statement alongside the submission, produced by Haswell Associated Limited, which suggests potential sustainable drainage system (SUDs) components that may be suitable for the site. The development will incorporate features to minimise flood risk from drainage, including the application of permeable hard surfacing, green roofs and additional soft landscaping within the courtyards. A detailed SUDS strategy shall be required to be submitted to and approved by the Local Planning Authority prior to the commencement of works on site.

Waste and Recycling

- 6.65 Local Plan Policy SP6 Waste and Recycling and DPD Policy DM4 requires development proposals make adequate provision for waste and recycling storage and collection.
- 6.66 The waste storage will be located towards the northern boundary of the site, where waste for Morrison Yard is currently understood to be collected from. Further details of waste and recycling storage and the management of refuse/recycling collections for the development shall be required to be submitted to and approved by the LPA by condition.

Conclusion

6.67 The proposed development would provide additional flexible employment floor space and a community café/hub at discounted rates for future occupants, that would serve to benefit the local community and diversify employment in the area. The building would have an innovative and contemporary design with a number of sustainable features that works within the constraints of the site, that would respect the character and appearance of the locally listed building and would preserve the character and appearance of the Bruce Grove Conservation Area.

The development would not result in unacceptable harm to neighbouring amenity or parking, highway or transportation conditions within the locality.

- 6.68 All other relevant policies and considerations, including equalities, have been taken into account. Planning permission should be granted for the reasons set out above. The details of the decision are set out in the RECOMMENDATION.
- 7. CIL
- 7.1 Based on the information given on the plans, the Mayoral CIL charge will be £30,759.4 (508sqm x £60.55). The Haringey CIL charge is £0, as the type of floorspace proposed carries a Nil rate. This will be collected by Haringey after/should the scheme is/be implemented and could be subject to surcharges for failure to assume liability, for failure to submit a commencement notice and/or for late payment, and subject to indexation in line with the construction costs index. An informative will be attached advising the applicant of this charge.

8.0 **RECOMMENDATION**

GRANT PERMISSION subject to conditions as per below

9.0 CONDITIONS

1. The development hereby authorised must be begun not later than the expiration of 3 years from the date of this permission, failing which the permission shall be of no effect.

Reason: This condition is imposed by virtue of the provisions of the Planning & Compulsory Purchase Act 2004 and to prevent the accumulation of unimplemented planning permissions.

- 2. The development hereby authorised shall be carried out in accordance with the following approved plans and specifications:
 - Built Heritage Statement by rpsgroup JCH01306

- Planning Drainage/SUDS Strategy Statement by Haswell Associates Limited Ref SH/2106/Rev P01

- Phase 1 Contaminated Land Assessment report reference 74355R1 prepared by EnviroSmart Ltd dated February 2021

- Energy Assessment Issue 3 by EDP Environmental 5185-EDP-RP-EN-4000-2 19.05.21

- Mixed-Use Development Desktop Noise Impact Assessment by Nova Acoustics 10/02/2021

- Framework Travel Plan by Entran Ltd May 2021

- Transport Statement by Lillington Consultancy Ltd ID03 May 2021

- Arboricultural Implications Assessment by ROAVR Environmental 20_5837_12_24

- Design and Access Statement by IF_DO March 1st 2021

- Sustainability and Passive House Principles by IF_DO 13th May 2021

Demolition and existing:

DM_01, DM_05, DM_06, DM_07, DM_09, DM_10, S_01, S_02, EX_01, EX_05, EX_06, EX_07, EX_08, EX_09, EX_10, EX_12

Proposed:

PL_01, PL_02, PL_03, PL_04, PL_05 A, PL_06, PL_07 A, PL_08, PL_09, PL_10, PL_11, PL_12, S_03, S_04

Reason: In order to avoid doubt and in the interests of good planning.

3. Prior to commencement of all above ground works on site, further details of the materials to be used for the proposed development and design detailing shall be submitted to and approved in writing by the Local Planning Authority. The development shall be carried out in accordance with the approved details.

Details shall include:

A full schedule of exact product references for all external materials for the proposed development, including the mesh cover, cladding material beneath the mesh cover, bricks, metal cladding, windows and door frames and safety railings.
A material samples palette board shall also be provided for review on site with a Council Design Officer.

- Cross-sectional drawings detailing the proposed junctions between the new and existing buildings' façade, windows and door reveals within the proposed development and details of roof package.

Reason: In order for the Local Planning Authority to retain control over the exact materials to be used and finish of the proposed development and to assess the suitability of the samples submitted in the interests of visual amenity consistent with Policy D3 of the London Plan 2021, Policy SP11 of the Haringey Local Plan 2017 and Policy DM1 of The Development Management DPD 2017.Policy D3 of the London Plan 2021, Policy SP11 of the Haringey Local Plan 2017 and Policy DM1 of The Development Management DPD 2017 and Policy DM1 of The Development Management DPD 2017 and Policy DM1 of The Development Management DPD 2017.

4. Prior to commencement of all above ground works on site, a materials specification and a method statement for the renovation of the existing façade shall be submitted to and approved in writing by the Local Planning Authority. The development shall be carried out in accordance with the approved details.

Reason: In order for the Local Planning Authority to ensure a satisfactory standard of development in the interests of visual amenity consistent with Policy D3 of the London Plan 2021, Policy SP11 of the Haringey Local Plan 2017 and Policy DM1 of The Development Management DPD 2017.

5. Prior to the first occupation of the development hereby approved, a management plan for the building shall be submitted to and approved in writing by the Local Planning Authority. The development shall be carried out in accordance with the approved details. The management plan shall include hours of use for the community/hub and an event management plan for events held in association with the community café/hub facility.

Reason: To ensure that use of the facility can be controlled, in the interests of protecting the amenities of neighbouring residential occupants, in accordance with policy DM1 of the Haringey Development Management Plan DPD

6. Prior to commencement of all above ground works, full details of both hard and soft landscaping, including access into the site, the north and south courtyards and the second-floor roof terrace, shall be submitted to and approved in writing by the local planning authority.

Soft landscape works shall include planting plans of plants, shrubs and trees, that include species, plant sizes and proposed numbers/densities where appropriate with an implementation programme.

These hard and soft landscaping works shall be carried out and implemented in strict accordance with the approved details in the first planting and seeding season following the occupation of the building or the completion of development (whichever is sooner). Any trees or plants, either existing or proposed, which, within a period of five years from the completion of the development die, are removed, become damaged or diseased shall be replaced in the next planting season with a similar size and species. The landscaping scheme, once implemented, is to be retained thereafter.

Reason: In order for the Local Planning Authority to assess the acceptability of any landscaping scheme in relation to the site itself, thereby ensuring a satisfactory setting for the proposed development in the interests of the visual amenity of the area consistent with Policy G7 of the London Local Plan 2021, Policy SP11 of the Haringey Local Plan 2017 and Policy DM1 of The Development Management DPD 2017.

7. Prior to the commencement of any development hereby approved and before any equipment, machinery or materials are brought onto the site for the purposes of the development hereby approved, an arboricultural method statement and a Tree Protection method statement shall be submitted to and approved in writing by the Local Planning Authority. The works shall be carried out as approved and

the protection shall be maintained until all equipment, machinery and surplus materials have been removed from the site.

Reason: In order to ensure the safety and wellbeing of the trees adjacent to the site during constructional works that are to remain after works are completed consistent with Policy G7 of the London Plan 2021, Policy SP11 of the Haringey Local Plan 2017 and Policy DM1 of The Development Management DPD 2017.

8. Notwithstanding the provisions of the Town & Country Planning (Use Classes) Order 1987, or any provision equivalent to that Class in any statutory instrument revoking and re-enacting that Order, the premises shall be used as a café/community hub (Use Class E(b), F1(a) and F2(b)) and offices (Use Class E (g)(i)) as set out in the plans and information hereby approved only, and shall not be used for any other purpose unless approval is obtained to a variation of this condition through the submission of a planning application.

Reason: In order to restrict the use of the premises to one compatible with the surrounding area because other uses within the same Use Class or another Use Class are not necessarily considered to be acceptable consistent with Policy DM1 of The Development Management DPD 2017.

9. Details of a scheme for the storage and collection of refuse from the premises shall be submitted to and approved by the Local Planning Authority prior to the commencement of the use. The approved scheme shall be implemented and permanently retained to the satisfaction of the Local Planning Authority.

Reason: In order to protect the amenities of the locality and to comply with Policy DM4 of The Development Management DPD 2017 and Policies SI 7 and SI 8 of the London Plan 2021.

10. Before development commences other than for investigative work:

a. Using the information already submitted in Phase 1 Contaminated Land Assessment report with reference 74355R1 prepared by EnviroSmart Ltd dated February 2021, an intrusive site investigation shall be conducted for the site using information obtained from the desktop study and Conceptual Model. The site investigation must be comprehensive enough to enable; a risk assessment to be undertaken, refinement of the Conceptual Model, and the development of a Method Statement detailing the remediation requirements.

b. The risk assessment and refined Conceptual Model shall be submitted, along with the site investigation report, to the Local Planning Authority which shall be submitted to, and approved in writing by, the Local Planning Authority prior to that remediation being carried out on site.

c. Where remediation of contamination on the site is required, completion of the remediation detailed in the method statement shall be carried out and;

d. A report that provides verification that the required works have been carried out, shall be submitted to, and approved in writing by the Local Planning Authority before the development is occupied.

Reason: To ensure the development can be implemented and occupied with adequate regard for environmental and public safety.

11. If, during development, contamination not previously identified is found to be present at the site then no further development (unless otherwise agreed in writing with the Local Planning Authority) shall be carried out until a remediation strategy detailing how this contamination will be dealt with has been submitted to and approved in writing by the Local Planning Authority. The remediation strategy shall be implemented as approved.

Reasons: To ensure that the development is not put at unacceptable risk from, or adversely affected by, unacceptable levels water pollution from previously unidentified contamination sources at the development site in line with paragraph 109 of the National Planning Policy Framework.

12. No development shall take place until scaled drawings with details of the location and dimensions of secure and covered cycle parking facilities have been submitted to and approved in writing by the Local Planning Authority. The proposed development shall not be occupied until a minimum of 12 long-stay and 12 short-stay cycle parking spaces for the users of the proposed development have been installed in accordance with the approved details and the London Cycling Design Standards. Such spaces shall be retained thereafter for this use only.

Reason: To promote travel by sustainable modes of transport and to comply with the London Plan (2021) minimum cycle parking standards and the London Cycling Design Standards.

13. Prior to the first occupation of the development, a Delivery and Servicing Plan shall be submitted to and approved in writing by the Local Planning Authority. The document shall include the following matters:

a) Identifying where safe and legal loading and unloading can take place;

b) Ensuring delivery activities do not hinder the flow of traffic on the public highway and do not come into conflict with legally parked vehicles;

c) Managing deliveries to reduce the number of trips, particularly during peak hours;

d) Minimising vehicles waiting or parking at loading areas so that there would be a continuous availability for approaching vehicles; and

e) Using delivery companies who can demonstrate their commitment to best practice through the Fleet Operator Recognition Scheme (FORS).

Reason: To set out the proposed delivery and servicing strategy for the development, including the predicted impact of the development upon the local highway network and both physical infrastructure and day-to-day policy and management mitigation measures. To ensure that delivery and servicing activities are adequately managed such that the local community, the pedestrian, cycle and highway networks and other highway users experience minimal disruption and disturbance. To enable safe, clean and efficient deliveries and servicing.

14. No development shall take place, including any works of demolition, until a Method of Construction Statement, to include details of:

a) parking and management of vehicles of site personnel, operatives and visitors

b) loading and unloading of plant and materials

c) storage of plant and materials

d) programme of works (including measures for traffic management)

e) provision of boundary hoarding behind any visibility zones

f) wheel washing facilities:

have been submitted to and approved in writing by the Local Planning Authority. Only the approved details shall be implemented and retained during the demolition and construction period.

Reasons: To ensure there are no adverse impacts on the free flow of traffic on local roads and to safeguard the amenities of the area consistent with Policies T4, T7 and D14 of the London Plan 2021, Policies SP0 of the Haringey Local Plan 2017 and with Policy DM1 of The Development Management DPD 2017.

15. Prior to the first occupation of the development, details of the wheelchairaccessible parking space within the adjacent Morrison Yard car park, as well as scaled drawings showing the location and dimensions of said parking space, shall be submitted to and approved in writing by the Local Planning Authority. The proposed development shall not be occupied until signing and lining works have been undertaken.

Reason: To ensure that the development proposals provide car parking for disabled users, in line with London Plan (2021) policy and parking standards, as well as Policy DM32 of the Council's Development Management DPD.

16. Prior to first occupation of the development hereby approved, details of any external lighting shall be submitted to and approved in writing by the local planning authority. The details shall include location, design, levels of brightness and beam orientation, together with measures to minimise overspill and light pollution and minimise impacts to foraging bats. The lighting scheme shall thereafter be carried out in accordance with the approved details and the measures to reduce overspill and light pollution retained for the lifetime of the development unless otherwise agreed in writing by the local planning authority.

Reason: In the interests of protecting the amenities of neighbouring residential occupants, in accordance with policy D6 of the London Plan 2021 and policy DM1 of the Haringey Development Management DPD 2017

17. Prior to occupation of the development hereby approved, details of full Secured by Design' Accreditation shall be submitted in writing to and for approval by the Local Planning Authority. The details shall demonstrate consultation with the Metropolitan Police Designing Out Crime Officers. The development shall be carried out in accordance with the approved details and maintained thereafter.

Reason: To ensure safe and secure development and reduce crime.

18. No piling shall take place until a piling method statement (detailing the depth and type of piling to be undertaken and the methodology by which such piling will be carried out, including measures to prevent and minimise the potential for damage to subsurface sewerage infrastructure, and the programme for the works) has been submitted to and approved in writing by the local planning authority in consultation with Thames Water. Any piling must be undertaken in accordance with the terms of the approved piling method statement.

REASON: The proposed works will be in close proximity to underground sewerage utility infrastructure. Piling has the potential to impact on local underground sewerage utility infrastructure.

19. The development hereby approved shall be constructed in accordance with the Energy Assessment (Issue 3, dated 19 May 2021), prepared by EDP Environmental, delivering a minimum 76% improvement on carbon emissions over 2013 Building Regulations Part L, with SAP10 emission factors, high fabric efficiencies (min. 17% reduction), air source heat pumps and minimum 9.6kWp solar photovoltaic (PV) energy generation. The development will adhere to the passive house principles as set out in the Sustainability Strategy with Passive House Principles (Rev A, dated 13 May 2021), prepared by IF_DO, with u-values between 0.10-0.15W/m2K, a combination of natural ventilation and mechanical ventilation with heat recovery (MVHR).

(a) Prior to above ground construction, an Updated Energy Strategy shall be submitted to and approved by the Local Planning Authority. This must include:

- Design Stage calculations of carbon reduction in line with the Energy Hierarchy and the shortfall in emissions with the calculation of the carbon offset contribution due and a copy of the Passive House Planning Package spreadsheet;
- The ventilation strategy, setting out how and where natural ventilation will be utilised, where MVHR will be utilised, the location of the MVHR units and their rigid or semi-rigid pipework, and the specification and efficiency of the MVHR units;
- Confirmation of the proposed u-values and g-value of building elements, and air tightness levels in line with passive house principles;

- Calculation of thermal bridges in PHPP and show how thermal bridging has been reduced for a set of typical junction details;

Page 106

- Specification and efficiency of the proposed ASHP (Coefficient of Performance, Seasonal Coefficient of Performance, and the Seasonal Performance Factor), with plans showing the ASHP units and pipework and proposed noise and visual mitigation measures;
- Maximum possible solar energy to be generated on the roof, with a minimum of 9.6kWp; with details including: a roof plan; the number, angle, orientation, type, and efficiency level of the PVs; how overheating of the panels will be minimised; their peak output (kWp) and the final carbon reduction at the Be Green stage of the energy hierarchy if this has increased;
- A metering strategy.

(b) Prior to the occupation of development, confirmation that the development has been built in accordance with the details as approved shall be submitted and approved by the LPA:

- evidence to demonstrate the solar PV array, its monitoring equipment and the ASHPs have been installed correctly and in line with Microgeneration Certification Scheme Requirements;
- evidence to demonstrate the approved air tightness levels have been achieved with an air tightness test;
- confirmation of the achieved Energy Use Intensity and space heating/cooling demand.

(c) Within six months of first occupation, evidence shall be submitted to the Local Planning Authority that the development has been registered on the GLA's Be Seen energy monitoring platform.

The final agreed energy strategy shall be installed and operation prior to the first occupation of the development. The development shall be carried out strictly in accordance with the details so approved and shall be operated and maintained as such thereafter. The PV array shall be maintained for the lifetime of the development.

Reason: To ensure the development reduces its impact on climate change by reducing carbon emissions on site in compliance with the Energy Hierarchy, and in line with London Plan (2021) Policy SI2, and Local Plan Policy SP4 and DM22.

20. Prior to the commencement of development, details of the living roofs must be submitted to and approved in writing by the Local Planning Authority. Living roofs must be planted with native flowering species that provide amenity and biodiversity value at different times of year. Plants must be grown and sourced from the UK and all soils and compost used must be peat-free, to reduce the impact on climate change. The submission shall include:

i) A roof plan identifying where the living roofs will be located;

ii) A section demonstrating substrate levels of no less than 120mm for extensive living roofs, and no less than 250mm for intensive living roofs;

ii) A plan showing details of the diversity of substrate depths and types across the roof to provide contours of substrate, such as substrate mounds in areas with the greatest structural support to provide a variation in habitat;

iv) Details of the location of log piles / flat stones for invertebrates;

v) Details on the range of native species of (wild)flowers and herbs planted to benefit native wildlife. The living roof will not rely on one species of plant life such as Sedum (which are not native);

vi) Relationship with photovoltaic array; and

vii) Management and maintenance plan, including frequency of watering arrangements.

The approved living roofs shall be provided before the development is first occupied and shall be retained thereafter for the lifetime of the development in accordance with the approved management arrangements.

Reason: To ensure that the development provides the maximum provision towards the creation of habitats for biodiversity and supports the water retention on site during rainfall. In accordance with Policies G1, G5, G6, SI1 and SI2 of the London Plan (2021) and Policies SP4, SP5, SP11 and SP13 of the Haringey Local Plan (2017).

- 21. (a) Prior to the commencement of development, details of ecological enhancement measures and ecological protection measures in relation to the Ecological Corridor shall be submitted to and approved in writing by the Council. This shall detail the biodiversity net gain, plans showing the proposed location of ecological enhancement measures, a sensitive lighting scheme, justification for the location and type of enhancement measures by a qualified ecologist, and how the development will support and protect local wildlife and natural habitats.
- (b) Prior to the occupation of development, photographic evidence and a postdevelopment ecological field survey and impact assessment shall be submitted to and approved by the Local Planning Authority to demonstrate the delivery of the ecological enhancement and protection measures is in accordance with the approved measures and in accordance with CIEEM standards.

Development shall accord with the details as approved and retained for the lifetime of the development.

Reason: To ensure that the development provides the maximum provision towards the creation of habitats for biodiversity and the mitigation and adaptation of climate change. In accordance with Policies G1, G5, G6, SI1 and SI2 of the London Plan (2021) and Policies SP4, SP5, SP11 and SP13 of the Haringey Local Plan (2017).

22. No development shall commence until a scheme of surface water drainage works including an appropriate maintenance regime have been submitted to and approved in writing by the Local Planning Authority. The sustainable drainage scheme shall be constructed in accordance with the approved details and thereafter retained.

Reason: To promote a sustainable development consistent with London Plan Policy SI 13, Policies SP0, SP4 and SP6 of the Haringey Local Plan 2017 and Policy DM24 of The Development Management DPD 2017.

Informatives:

INFORMATIVE : In dealing with this application, Haringey Council has implemented the requirements of the National Planning Policy Framework and of the Town and Country Planning (Development Management Procedure) (England) (Amendment No.2) Order 2012 to foster the delivery of sustainable development in a positive and proactive manner.

INFORMATIVE : Community Infrastructure Levy

The applicant is advised that the proposed development will be liable for the Mayor of London CIL. Based on the information given on the plans, the Mayoral CIL charge will be $\pm 30,759.4$ (508sqm x ± 60.55). This will be collected by Haringey after the scheme is implemented and could be subject to surcharges for failure to assume liability, for failure to submit a commencement notice and/or for late payment, and subject to indexation in line with the construction costs index.

Note: The CIL rates published by the Mayor and Haringey in their respective Charging Schedules have been inflated in accordance with the CIL regulations by the inflation factor within the table below

INFORMATIVE :

Hours of Construction Work: The applicant is advised that under the Control of Pollution Act 1974, construction work which will be audible at the site boundary will be restricted to the following hours:-

- 8.00am 6.00pm Monday to Friday
- 8.00am 1.00pm Saturday
- and not at all on Sundays and Bank Holidays.

INFORMATIVE : Party Wall Act: The applicant's attention is drawn to the Party Wall Act 1996 which sets out requirements for notice to be given to relevant adjoining owners of intended works on a shared wall, on a boundary or if excavations are to be carried out near a neighbouring building.

INFORMATIVE : The new development will require numbering. The applicant should contact the Local Land Charges at least six weeks before the development is occupied (tel. 020 8489 5573) to arrange for the allocation of a suitable address.

INFORMATIVE : The London Fire Brigade strongly recommends that sprinklers are considered for new developments and major alterations to existing premises, particularly where the proposals relate to schools and care homes. Sprinkler systems installed in buildings can significantly reduce the damage caused by fire and the consequential cost to businesses and housing providers, and can reduce the risk to life. The Brigade opinion is that there are opportunities for developers and building owners to install sprinkler systems in order to save money, save property and protect the lives of occupier.

INFORMATIVE : A Groundwater Risk Management Permit from Thames Water will be required for discharging groundwater into a public sewer. Any discharge made without a permit is deemed illegal and may result in prosecution under the provisions of the Water Industry Act 1991. We would expect the developer to demonstrate what measures he will undertake to minimise groundwater discharges into the public sewer. Permit enquiries

should be directed to Thames Water's Risk Management Team by telephoning 020 3577 9483 or by emailing trade.effluent@thameswater.co.uk . Application forms should be completed on line via www.thameswater.co.uk. Please refer to the Wholsesale; Business customers; Groundwater discharges section.

INFORMATIVE : Where the developer proposes to discharge to a public sewer, prior approval from Thames Water Developer Services will be required. Should you require further information please refer to our website. https://developers.thameswater.co.uk/Developing-a-large-site/Apply-and-pay-for-services/Wastewaterservices

INFORMATIVE: Thames Water will aim to provide customers with a minimum pressure of 10m head (approximately 1 bar) and a flow rate of 9 litres/minute at the point where it leaves Thames Waters pipes. The developer should take account of this minimum pressure in the design of the proposed development.

INFORMATIVE:

Network Rail

Scaffolding

Any scaffold which is to be constructed within 10 metres of the railway boundary fence must be erected in such a manner that at no time will any poles over-sail the railway and protective netting around such scaffold must be installed. The applicant/applicant's contractor must consider if they can undertake the works and associated scaffold/access for working at height within the footprint of their property boundary.

Overhead Line Equipment

No works may be carried out where there is a risk of any plant or element, temporary or permanent, coming within 3.5m of the Overhead Live Electricity. Please also note that the 'track support zone' is defined in NR standard NR/L2/CIV/177 and any proposal which may require works to be conducted within this zone must be identified by the outside party and subsequent consultation with NR must take place. Should criteria be met within this standard, a track monitoring plan will have to be agreed with NR.

Future maintenance

The applicant must ensure that any construction and subsequent maintenance can be carried out to any proposed buildings or structures without adversely affecting the safety of/or encroaching upon NR's adjacent land and airspace. Therefore, any buildings are required to be situated at least 2 metres (3m for overhead lines and third rail) from NR's boundary. This requirement will allow for the construction and future maintenance of a building without the need to access the operational railway environment. Any less than 2m (3m for overhead lines and third rail) and there is a strong possibility that the applicant (and any future resident) will need to utilize NR land and air-space to facilitate works as well as adversely impact upon NR's maintenance teams' ability to maintain our boundary fencing and boundary treatments. Access to NR's land may not always be granted and if granted may be subject to railway site safety requirements and special provisions with all associated railway costs charged to the applicant. As mentioned above, any works within Network Rail's land would need approval from the NR Asset Protection Engineer. This request should be submitted at least 20 weeks before any works are due to commence on site and the applicant is liable for all associated costs (e.g. all possession, site safety, asset protection presence costs). However, NR is not required to grant permission for any third-party access to its land.

INFORMATIVE: Prior to demolition or any construction work of the existing buildings, an asbestos survey should be carried out to identify the location and type of asbestos containing materials. Any asbestos containing materials must be removed and disposed of in accordance with the correct procedure prior to any demolition or construction works carried out.

INFORMATIVE: The applicant is advised that in the interests of the avoidance the potential for interference with any birds nesting within or adjacent to the site, it would be beneficial to avoid any clearance works occurring during the breeding season between March and October.

Appendix 1	Consultation	Responses	from interna	al and	external	agencies
,	oonoanaanon				0/110/11/04	agenere

Stakeholder	Question/Comment	Response
INTERNAL		
Transportation	The applicant submitted a Transport Statement and Framework Travel Plan, which were subsequently revised to take account of initial comments made by the Council's transport planning team in relation to trip generation methodologies, cycle parking and car parking provisions, Travel Plan mode share targets and proposed delivery, and servicing and refuse collection arrangements. At the Council's request, additional information was submitted, included vehicle tracking and details of the proposed cycle parking on site.	recommended.
	The revisions and additional material submitted have largely responded to the queries raised by the Council and made the scheme overall acceptable on transport grounds. On that basis a number of planning conditions have been set out, which are detailed below.	
	There however remains uncertainty around the feasibility of accommodating one wheelchair-accessible car parking space outside the application site, in the adjacent Morrison Yard car park, which is private land but on which the Council has a leasehold. The applicant has indicated that no provision could be accommodated on site due to the constrained footprint of the proposed development, and has suggested that two existing spaces within that car park could be converted into a single disabled persons' parking space, due to sufficient spare capacity in the car park. It has been suggested that early negotiation discussions had taken place to deliver it. As a result, it is proposed to use a Grampian condition to secure the off-site works on land not controlled by the applicant in order to ensure the space is provided.	

Stakeholder	Question/Comment	Response
	Planning conditions:	•
	1) Cycle Parking	
	No development shall take place until scaled drawings with details of the location and dimensions of secure and covered cycle parking facilities have been submitted to and approved in writing by the Local Planning Authority. The proposed development shall not be occupied until a minimum of 12 long-stay and 12 short-stay cycle parking spaces for the users of the proposed development have been installed in accordance with the approved details and the London Cycling Design Standards. Such spaces shall be retained thereafter for this use only.	
	<u>Reason</u> : To promote travel by sustainable modes of transport and to comply with the London Plan (2021) minimum cycle parking standards and the London Cycling Design Standards.	
	2) Delivery and Servicing Plan	C
	Prior to the first occupation of the development, a Delivery and Servicing Plan shall be submitted to and approved in writing by the Local Planning Authority. The document shall include the following matters:	
	 a) Identifying where safe and legal loading and unloading can take place; b) Ensuring delivery activities do not hinder the flow of traffic on the public highway and do not come into conflict with legally parked vehicles; 	
	 c) Managing deliveries to reduce the number of trips, particularly during peak hours; d) Minimising vehicles waiting or parking at loading areas so that there would be a continuous availability for approaching vehicles; and 	

Stakeholder	Question/Comment	Response
	e) Using delivery companies who can demonstrate their commitment to best practice through the Fleet Operator Recognition Scheme (FORS).	
	<u>Reason</u> : To set out the proposed delivery and servicing strategy for the development, including the predicted impact of the development upon the local highway network and both physical infrastructure and day-to-day policy and management mitigation measures. To ensure that delivery and servicing activities are adequately managed such that the local community, the pedestrian, cycle and highway networks and other highway users experience minimal disruption and disturbance. To enable safe, clean and efficient deliveries and servicing.	
	3) Wheelchair-Accessible Parking (Grampian condition)	
	No development shall take place until details of the successful negotiation to secure sufficient space within the adjacent Morrison Yard car park to accommodate a wheelchair- accessible parking space, as well as scaled drawings showing the location and dimensions of said parking space, have been submitted to and approved in writing by the Local Planning Authority. The proposed development shall not be occupied until signing and lining works have been undertaken.	
	<u>Reason</u> : To ensure that the development proposals provide car parking for disabled users, in line with London Plan (2021) policy and parking standards, as well as Policy DM32 of the Council's Development Management DPD.	
	4) Interim Travel Plan	
	The owner shall no later than three months prior to occupation submit to the Council for approval an Interim Travel Plan for	

Stakeholder	Question/Comment	Response
	the employees of the office and café elements of the scheme, based on the principles set out in the Framework Travel Plan. Without the prior agreement of the Council, the owner shall not occupy the development until the Interim Travel Plan has been approved by the Council.	
	Following approval of the Interim Travel Plan, the owner and all tenants and occupiers of the development shall comply with the approved Interim Travel Plan.	
	<u>Reason</u> : To ensure the Travel Plan is appropriately implemented, reviewed and monitored, to maximise its benefits for the users of the development and minimise any adverse impacts of the development upon the local transport networks.	
	5) <u>Full Travel Plans</u>	Page 114
	Following approval of the Interim Travel Plan, unless otherwise agreed with the Council, the owner shall submit to the Council Full Travel Plans for the employees of the office and café elements of the scheme respectively (including a baseline staff travel survey and updates to the mode share targets) no later than six months after first occupation.	
	Following approval of the Full Travel Plans, the owner and all tenants and occupiers of the development shall comply with the approved Full Travel Plans.	
	The owner shall undertake a review of the Full Travel Plans annually to be submitted to the Council no later than the anniversary of the approval of the Full Travel Plans or on a reasonable alternative date requested or approved by the Council and notified to the owner.	

Stakeholder	Question/Comment	Response
	The owner shall have regard to any reasonable recommendations made by the Council upon the operation of the Travel Plan following each annual review and discussion of the same with the Council.	
	The review and monitoring of the implementation of the Travel Plan will span over a period of five years starting from the submission of the Full Travel Plans (including the baseline staff travel survey).	
	<u>Reason</u> : To ensure the Travel Plan is appropriately implemented, reviewed and monitored, to maximise its benefits for the users of the development and minimise any adverse impacts of the development upon the local transport networks.	
Carbon Management		Hage
Pollution	Having considered all the supportive information especially the Design and Access Statement dated 1 st March 2021 and Phase 1 Contaminated Land Assessment report with reference 74355R1 prepared by EnviroSmart Ltd dated February 2021 taken note of sections 2.5 (Preliminary Risk Assessment) and 2.6 (Recommendation/Next Steps), please be advise that we have no objection to the proposed development but planning conditions concerning land contamination, plant and machinery and demolition/construction Environmental Management Plans should be included if planning permission is granted.	Conditions have been added as recommended
Conservation	There is no objection to the proposed development which has been sensitively designed through an extensive design exploration carefully discussed with the council officers. The scheme has been informed by sound conservation-led approach and imaginatively developed in full respect and with maximum enhancement of the heritage assets involved.	Conditions have been included regarding the materials and detailing as recommended by the Conservation Officer.

Stakeholder	Question/Comment	Response
	 This development proposal provides a bespoke, harmonious and very positive design response to a unique and very special part of the Bruce Grove Conservation Area. It would be useful to see at condition stage full material specification, two cross sectional detail drawings showing the proposed junctions between new and existing buildings' façade, at least to scale 1:20, details of roof package, fenestration, finishes. 	
	It would also be useful to approve at condition stage a material sample board on site, to include all the finishing materials of the proposed new building and paving materials for the surrounding courtyard. Material specification and method statements for proposed improvements to the retained façade should also be submitted at condition stage.	Tage -
Lighting	There was no information concerning lighting on this application.	No details of lighting was provided, but a condition requiring full details of lighting for the development is included, requiring details to be approved and installed in accordance with approved details prior to occupation.
Carbon Management	Carbon Management Response 12/05/2021 In preparing this consultation response, we have reviewed the Energy and Sustainability Statement Issue 3 (dated 24 February 2021), prepared by EDP Environmental and relevant supporting documents.	Conditions have been included as recommended by the Carbon Management Officer
	Summary The development achieves a reduction of 62% carbon dioxide emissions on site. The remaining emissions need to be offset to comply with Policy SI2 and Policy SP4. Some clarifications must be provided with regard to the Energy Strategy. Appropriate planning conditions will be recommended once	

Stakeholder	Question/Comment	Response
	this information has been provided.	
	Energy – Overall Policy SP4 of the Local Plan Strategic Policies, requires all new development to be zero carbon (i.e. a 100% improvement beyond Part L (2013)). The London Plan (2021) further confirms this in Policy SI2.	
	The overall predicted reduction in CO_2 emissions for the development shows an improvement of approximately 62% in carbon emissions with SAP10 carbon factors, from the Baseline development model (which is Part L 2013 compliant). This represents an annual saving of approximately 8 tonnes of CO_2 from a baseline of 13 t CO_2 /year.	
	The reduction in emissions is 33% when based on SAP2012 carbon factors.	_ ي س
	Action: - Please submit BRUKL sheets for Baseline, Be Lean, Be Clean and Be Green stages as evidence behind the modelled carbon reductions.	
	Energy – Lean The applicant has proposed a saving of 6 tCO ₂ in carbon emissions (51%) through improved energy efficiency standards in key elements of the build with SAP10 carbon factors, and 12% under SAP2012 carbon factors. This goes beyond the minimum 15% reduction set in London Plan Policy SI2, but it is unclear how such a high reduction can be achieved. During pre-application discussions, it was mentioned that the Passive House standard would be sought, but no evidence to this effect has been provided.	
	Actions:	

Stakeholder	Question/Comment	Response
	 Demonstrate how a 51% reduction in emissions can be achieved. Please report on the % improvement in the fabric energy efficiency (FEE), and the space heating requirement in kWh/m²/year. Report details of the proposed u-values, g-value, air permeability rate. Report efficiency of MVHR. Confirm that sub-metering will be installed for separate units. Please demonstrate the cooling hierarchy has been followed, with details of the measures of the fabric performance and natural ventilation, and what measures have been rejected for this scheme. 	
	Energy – Clean The applicant is not proposing any Be Clean measures. The site is not within reasonable distance of a proposed Decentralised Energy Network (DEN). A Combined Heat and Power (CHP) plant would not be appropriate for this site.	Page 118
	Energy – Green As part of the Be Green carbon reductions, all new developments must achieve a minimum reduction of 20% from on-site renewable energy generation to comply with Policy SP4.	
	The application has reviewed the installation of various renewable technologies. The report concludes that air source heat pumps (ASHPs) and solar photovoltaic (PV) panels are the most viable options to deliver the Be Green requirement. A total of 2 tCO ₂ (11%) reduction of emissions are proposed under Be Green measures.	
	The solar array peak output would be 4 kWp, which would	

Planning Sub-Committee Report

Question/Comment			Response	
cover around 30m ² of roof sp	pace. The	e air-to-water ASHP		
system will provide hot water and heating to the dwellings				
through underfloor heating.				
 Actions: Please demonstrate how the available roof space will be maximised to install solar PV to achieve a zero-carbon development, as it currently is not. In what direction will the PVs be tilted? Please clarify where the air source heat pumps will be located, what their COP and efficiency will be and how the units will be mitigated in terms of visual and noise impact. 				
Carbon Offset Contribution A carbon shortfall of 8 tCO ₂ /year recarbon factors. The remaining carb be offset at £95/tCO ₂ over 30 years				C
(SAP10 emission factors)	tCO ₂	%		
(SAP TU emission faciors)		70		
Bacalina amissians	10			
Baseline emissions	13	E10 /		
Be Lean savings	6	51%		
Be Lean savings Be Clean savings		6%		
Be Lean savings Be Clean savings Be Green savings	6 1 1	6% 5%		
Be Lean savings Be Clean savings Be Green savings Cumulative savings	6 1 1 8	6%		
Be Lean savings Be Clean savings Be Green savings Cumulative savings Carbon shortfall to	6 1 1	6% 5%		
Be Lean savings Be Clean savings Be Green savings Cumulative savings Carbon shortfall to offset (tCO ₂)	6 1 1 8 5	6% 5% 62%		
Be Lean savings Be Clean savings Be Green savings Cumulative savings Carbon shortfall to	6 1 1 8 5	6% 5% 62% 0 years x 5 tCO ₂ /year =		

Stakeholder	Question/Comment	Response
	in the report sets out the proposed measures to improve the sustainability of the scheme.	
	The part-reuse of the façade and proposed timber structure and CLT panel infills are supported and a good example of low-carbon materials. The biodiversity improvements and proposed cycle storage are also supported.	
	<u>Non-Domestic BREEAM Requirement</u> Policy SP4 requires all new non-residential developments to achieve a BREEAM rating 'Very Good' (or equivalent), although developments should aim to achieve 'Excellent' where achievable.	
	The applicant has not prepared a BREEAM Pre-Assessment Report. Following pre-application discussions, it was agreed that designing the scheme in line with Passive House standards and principles would be an adequate replacement for BREEAM. However, no mention has been made in the documents to this design strategy and sufficient detail has not been provided to demonstrate that it may comply in terms of passive design measures.	Page 120
	 <u>Actions</u>: Provide a document that demonstrates how the scheme has been designed in line with Passive House design measures, including outputs from the PHPP spreadsheet, fabric performance, approach to thermal bridging, air tightness and ventilation. Alternatively, provide a BREEAM Pre-Assessment at planning condition stage and a BREEAM certificate following completion. 	
	Living Roofs All development sites must incorporate urban greening within	

Stakeholder	Question/Comment	Response
	their fundamental design, in line with London Plan Policy G5. The development is proposing living roofs on three parts of the building. It is not clear whether the middle roof will be intensively planted with access to occupants. The other two roofs are assumed to be maintenance access only. Living roofs are supported in principle, subject to detailed design. Sedum roofs are not supported as the species that grow on such roofs are not native to the UK. Details for both roofs will need to be submitted as part of a planning condition. Appropriate conditions will be recommended. Conclusion Overall, it is considered that the application cannot currently be supported from a carbon management and sustainability point of view, unless evidence can be provided to the proposed energy and sustainability strategy.	
	 Obligations Be Seen commitment to uploading energy data Carbon offset contribution (and associated obligations) of £14,250 (indicative), plus a 10% management fee 	Page 121
	Carbon Management Response 21/05/2021	
	 The applicant submitted further information in support of the application on 17th and 19th May: Energy Assessment (Issue 3, dated 19 May 2021), prepared by EDP Environmental Sustainability Strategy with Passive House Principles (Rev A, dated 13th May 2021), prepared by IF_DO Roof plan as proposed, ref. 2010-PL-05A-210513 Rev A Design Team Response to points raised on 	

Planning Sub-Committee Report

Stakeholder	Question/Comment		Response	
	13/05/2021 - Typical external wall build- - Typical floor build-ups (Dra - Typical roof build-ups (Draf - GLA Carbon emissions spr - BRUKL sheets: Baseline, E Green	ft 210511) ft 210511) readsheet		
	Energy – Overall The overall predicted reduction in CO ₂ emissions has increased to 76% with SAP10 carbon factors (56% based on SAP2012 carbon factors). The overall increased reduction in emissions is supported.			
	 Energy – Lean The Energy Strategy now uses the GLA's standard approach to a gas boiler heating system under Be Lean. It proposes a saving of 2 tCO₂ in emissions (14% with SAP2012 carbon factors). The following fabric efficiencies have been proposed: 			Page 122
	Floor u-value External ground floor wall u-value External upper floor walls u-value Roof u-value Door u-value Window u-value G-value Air permeability rate	0.10 W/m ² K 0.12 W/m ² K 0.15 W/m ² K 0.12 W/m ² K 1.20 W/m ² K 1.00 W/m ² K 0.4-0.5 Targeting 3 m ³ /hm ² @ 50Pa		
	Mechanical ventilation with heat recovery The scheme shows a 15.3% impro	90% efficiency SPF of 1.1 W/l/s	,	
	The scheme shows a 15.3% improvement in the fabric energy efficiency (FEE), from 90.6 to 76.6 MWh/year. The space			

Stakeholder	Question/Comment			Response
	heating requirement is 22.2	kWh/m²/y	/ear.	
	Frank Clean			
	Energy – Clean The proposed ASHPs (with a		(OF) have now hear	
	allocated under Be Clean m		,	
	46% reduction in emissions.			
		1110 10 0	uppontou.	
	Energy – Green			
	The proposed solar PV array	y has bee	en increased from 4 kWp	
	to 9.6 kWp, on an area of 40)m ² using		
	south. This is supported. Bo			
	policy requirement of 20% re			
	renewable energy technolog	ies, with	a total reduction of 59%.	
	Carbon Offset Contributio	n		
	A carbon shortfall of 8 tCO ₂ /			
	carbon factors. The remainin	•		
	be offset at £95/tCO ₂ over 3			(
		-)		
		Non-re	sidential	
	(SAP10 emission factors)	tCO ₂	%	
	Baseline emissions	13		
	Be Lean savings	2	17%	
	Be Clean savings	6	46%	
		2	13%	
	Be Green savings			4
	Cumulative savings	10	76%	
	Cumulative savings Carbon shortfall to			
	Cumulative savings Carbon shortfall to offset (tCO ₂)	10 3	76%	
	Cumulative savings Carbon shortfall to offset (tCO ₂) Carbon offset	10 3 £95 x 3	76% 0 years x 3 tCO ₂ /year =	
	Cumulative savings Carbon shortfall to offset (tCO ₂)	10 3	76% 0 years x 3 tCO ₂ /year =	
	Cumulative savings Carbon shortfall to offset (tCO ₂) Carbon offset contribution	10 3 £95 x 3	76% 0 years x 3 tCO ₂ /year =	
	Cumulative savings Carbon shortfall to offset (tCO ₂) Carbon offset contribution Sustainability	10 3 £95 x 3 £8,550	76% 0 years x 3 tCO ₂ /year =	
	Cumulative savings Carbon shortfall to offset (tCO ₂) Carbon offset contribution	10 3 £95 x 3 £8,550 ow demo	76% 0 years x 3 tCO ₂ /year =	

Stakeholder	Question/Comment	Response
	conditions listed below are recommended to secure the benefits of the scheme and to ensure that the passive house standards continue to inform the detailed design and construction of the development.	
	Based on the additional information provided, it is considered that the application can be supported from a carbon management and sustainability point of view.	
	Conditions	
	Energy Strategy The development hereby approved shall be constructed in accordance with the Energy Assessment (Issue 3, dated 19 May 2021), prepared by EDP Environmental, delivering a minimum 76% improvement on carbon emissions over 2013 Building Regulations Part L, with SAP10 emission factors, high fabric efficiencies (min. 17% reduction), air source heat pumps and minimum 9.6kWp solar photovoltaic (PV) energy generation. The development will adhere to the passive house principles as set out in the Sustainability Strategy with Passive House Principles (Rev A, dated 13 May 2021), prepared by IF_DO, with u-values between 0.10-0.15W/m2K, a combination of natural ventilation and mechanical ventilation with heat recovery (MVHR).	
	 (a) Prior to above ground construction, an Updated Energy Strategy shall be submitted to and approved by the Local Planning Authority. This must include: Design Stage calculations of carbon reduction in line with the Energy Hierarchy and the shortfall in emissions with the calculation of the carbon offset contribution due and a copy of the Passive House Planning Package spreadsheet; The ventilation strategy, setting out how and where 	

Planning Sub-Committee Report

Stakeholder	Question/Comment	Response
Stakeholder	Question/Comment natural ventilation will be utilised, where MVHR will be utilised, the location of the MVHR units and their rigid or semi-rigid pipework, and the specification and efficiency of the MVHR units; Confirmation of the proposed u-values and g-value of building elements, and air tightness levels in line with passive house principles; Calculation of thermal bridges in PHPP and show how thermal bridging has been reduced for a set of typical junction details; Specification and efficiency of the proposed ASHP (Coefficient of Performance, Seasonal Coefficient of Performance, and the Seasonal Performance Factor), with plans showing the ASHP units and pipework and proposed noise and visual mitigation measures; Maximum possible solar energy to be generated on the roof, with a minimum of 9.6kWp; with details including: a roof plan; the number, angle, orientation, type, and efficiency level of the PVs; how overheating of the panels will be minimised; their peak output (kWp) and the final carbon reduction at the Be Green stage of the energy hierarchy if this has increased; A metering strategy. (b) Prior to the occupation of development, confirmation that the development has been built in accordance with the details as approved shall be submitted and approved by the LPA: evidence to demonstrate the solar PV array, its monitoring equipment and the ASHPs have been installed correctly and in line with Microgeneration Certification Scheme Requirements; evidence to demonstrate the approved air tightness levels have been achieved Energy Use Intensity and space heating/cooling demand.	Response

Stakeholder	Question/Comment	Response
	(c) Within six months of first occupation, evidence shall be submitted to the Local Planning Authority that the development has been registered on the GLA's Be Seen energy monitoring platform.	
	The final agreed energy strategy shall be installed and operation prior to the first occupation of the development. The development shall be carried out strictly in accordance with the details so approved and shall be operated and maintained as such thereafter. The PV array shall be maintained for the lifetime of the development.	
	Reason: To ensure the development reduces its impact on climate change by reducing carbon emissions on site in compliance with the Energy Hierarchy, and in line with London Plan (2021) Policy SI2, and Local Plan Policy SP4 and DM22.	Page
	Living roofs Prior to the commencement of development, details of the living roofs must be submitted to and approved in writing by the Local Planning Authority. Living roofs must be planted with native flowering species that provide amenity and biodiversity value at different times of year. Plants must be grown and sourced from the UK and all soils and compost used must be peat-free, to reduce the impact on climate change. The submission shall include:	Page 126
	 i) A roof plan identifying where the living roofs will be located; ii) A section demonstrating substrate levels of no less than 120mm for extensive living roofs, and no less than 250mm for intensive living roofs; ii) A plan showing details of the diversity of substrate depths and types across the roof to provide contours of substrate, such as substrate mounds in areas with the greatest structural support to provide a variation in habitat; 	

Stakeholder	Question/Comment	Response
	 iv) Details of the location of log piles / flat stones for invertebrates; v) Details on the range of native species of (wild)flowers and herbs planted to benefit native wildlife. The living roof will not rely on one species of plant life such as Sedum (which are not native); vi) Relationship with photovoltaic array; and vii) Management and maintenance plan, including frequency of watering arrangements. The approved living roofs shall be provided before the development is first occupied and shall be retained thereafter for the lifetime of the development in accordance with the approved management arrangements. Reason: To ensure that the development provides the maximum provision towards the creation of habitats for biodiversity and supports the water retention on site during rainfall. In accordance with Policies G1, G5, G6, SI1 and SI2 of the London Plan (2021) and Policies SP4, SP5, SP11 and SP13 of the Haringey Local Plan (2017). 	
	 <u>Biodiversity measures</u> (a) Prior to the commencement of development, details of ecological enhancement measures and ecological protection measures in relation to the Ecological Corridor shall be submitted to and approved in writing by the Council. This shall detail the biodiversity net gain, plans showing the proposed location of ecological enhancement measures, a sensitive lighting scheme, justification for the location and type of enhancement measures by a qualified ecologist, and how the development will support and protect local wildlife and natural habitats. (b) Prior to the occupation of development, photographic 	

Stakeholder	Question/Comment	Response
	evidence and a post-development ecological field survey and impact assessment shall be submitted to and approved by the Local Planning Authority to demonstrate the delivery of the ecological enhancement and protection measures is in accordance with the approved measures and in accordance with CIEEM standards.	
	Development shall accord with the details as approved and retained for the lifetime of the development.	
	Reason: To ensure that the development provides the maximum provision towards the creation of habitats for biodiversity and the mitigation and adaptation of climate change. In accordance with Policies G1, G5, G6, SI1 and SI2 of the London Plan (2021) and Policies SP4, SP5, SP11 and SP13 of the Haringey Local Plan (2017).	Page
EXTERNAL		
Thames Water	Waste CommentsThere are public sewers crossing or close to your development. If you're planning significant work near our sewers, it's important that you minimize the risk of damage. We'll need to check that your development doesn't limit repair or maintenance activities, or inhibit the services we provide in any other way. The applicant is advised to read our guide working near or diverting our pipes. https://developers.thameswater.co.uk/Developing-a-large- site/Planning-your-development/Working-nearor- diverting-our-pipes.	Thames water have been included in the recommended conditions/informatives list.
	The proposed development is located within 15 metres of a strategic sewer. Thames Water requests the following condition to be added to any planning permission. "No piling shall take place until a PILING METHOD STATEMENT (detailing the depth and type of piling to be undertaken and	

Stakeholder	Question/Comment	Response
	discharges into the public sewer. Groundwater discharges	
	typically result from construction site dewatering, deep	
	excavations, basement infiltration, borehole installation,	
	testing and site remediation. Any discharge made without a	
	permit is deemed illegal and may result in prosecution under	
	the provisions of the Water Industry Act 1991. Should the	
	Local Planning Authority be minded to approve the planning	
	application, Thames Water would like the following informative	
	attached to the planning permission: "A Groundwater Risk	
	Management Permit from Thames Water will be required for	
	discharging groundwater into a public sewer. Any discharge	
	made without a permit is deemed illegal and may result in	
	prosecution under the provisions of the Water Industry Act	
	1991. We would expect the developer to demonstrate what	-
	measures he will undertake to minimise groundwater	
	discharges into the public sewer.	۵. Example of the second se
		Page 130
	Permit enquiries should be directed to Thames Water's Risk	
	Management Team by telephoning 020 3577 9483 or by	\ominus
	emailing trade.effluent@thameswater.co.uk . Application	
	forms should be completed on line via	
	www.thameswater.co.uk. Please refer to the Wholsesale;	
	Business customers; Groundwater discharges section.	
	Thames Water would advise that with regard to WASTE	
	WATER NETWORK and SEWAGE TREATMENT WORKS	
	infrastructure capacity, we would not have any objection to the	
	above planning application, based on the information	
	provided.	
	Water Comments	
	There are water mains crossing or close to your development.	
	Thames Water do NOT permit the building	
	over or construction within 3m of water mains. If you're	
	planning significant works near our mains (within	
	3m) we'll need to check that your development doesn't reduce	

e activities during and after es we provide in any other ead our guide working near uk/Developing-a-large- orking-nearor-diverting-our- d that their development ce Protection Zone for
ead our guide working near uk/Developing-a-large- orking-nearor-diverting-our- d that their development
uk/Developing-a-large- orking-nearor-diverting-our- d that their development
orking-nearor-diverting-our- d that their development
orking-nearor-diverting-our- d that their development
d that their development
ce Protection Zone for l
ones may be at particular
below the land surface. To
Agency and Thames Water
vill use a tiered, risk-based
at may impact groundwater
encouraged to read the
groundwater
ilable at
blications/groundwater- I may wish to discuss the t with a suitably qualified
I may wish to discuss the
with a suitably qualified
ains water for construction
hames Water know before
al fines for improper usage.
bly can be found online at
ded, Thames Water would
etwork and water treatment
ot have any objection to the
es Water recommends the
to this planning permission.
customers with a minimum
bar) and a flow rate of 9
it leaves Thames Waters
e z or ent v tha s e h to ava /pu anc mat T entia app er no am ed t ide x 1

Stakeholder	Question/Comment	Response
	pipes. The developer should take account of this minimum	
	pressure in the design of the proposed development.	
Network Rail	Previous NR Involvement	Details have been provided by the applicant that
		confirm that the following principles have been
	NR have engaged with the developer on this scheme	agreed with Network Rail's team:
	previously and provided advise on interfaces with the railway.	
		Minimum distance of 5.2m required from
	Asset Protection and Optimisation	electrified wires. Current boundary line is
		6m from the wires.
	NR strongly recommends the developer complies with the	• Full access provided to the existing
	following comments and requirements to maintain the safe	Network Rail plant room and telecoms
	operation of the railway and protect NR's infrastructure.	mast.
	Diant & Materiala	Proposed 3m temporary easement to
	Plant & Materials	NR boundary with 2.4m tall anti-climb
	All aparations, including the use of grappe or other machanical	fence to protect operational land during
	All operations, including the use of cranes or other mechanical plant working adjacent to NR's property, must at all times be	construction. Plan attached.
	carried out in a "fail safe" manner such that in the event of	• The existing building is currently less
	mishandling, collapse or failure, no plant or materials are	than 2m from the boundary (700mm at
	capable of falling within 3.0m of the boundary with NR.	closest point). New building is generally 1.7m away from the network rail fence
		line with no access required for
	Scaffolding	maintenance following completion of
		the works. Note there is currently two
	Any scaffold which is to be constructed within 10 metres of the	fences on the plan (inner fence owned
	railway boundary fence must be erected in such a manner	by Haringey, outer fence owned by NR).
	that at no time will any poles over-sail the railway and	Modular construction using CLT panels
	protective netting around such scaffold must be installed. The	and prefabricated cladding above
	applicant/applicant's contractor must consider if they can	ground floor to avoid any requirement for
	undertake the works and associated scaffold/access for	cranes or structure to overhang Network
	working at height within the footprint of their property	Rail operational land during
	boundary.	construction.
		Balcony access to upper levels to allow
	Overhead Line Equipment	full maintenance of proposed façade
	No works may be carried out where there is a risk of any plant	from Haringey's land - no access to
		Network rail operational land required.

Stakeholder	Question/Comment	Response
	 or element, temporary or permanent, coming within 3.5m of the Overhead Live Electricity. Please also note that the 'track support zone' is defined in NR standard NR/L2/CIV/177 and any proposal which may require works to be conducted within this zone must be identified by the outside party and subsequent consultation with NR must take place. Should criteria be met within this standard, a track monitoring plan will have to be agreed with NR. <u>Future maintenance</u> The applicant must ensure that any construction and subsequent maintenance can be carried out to any proposed buildings or structures without adversely affecting the safety of/or encroaching upon NR's adjacent land and airspace. Therefore, any buildings are required to be situated at least 2 metres (3m for overhead lines and third rail) from NR's boundary. This requirement will allow for the construction and future maintenance of a building without the need to access the operational railway environment. Any less than 2m (3m for overhead lines and third rail) and for overhead lines and third rail as adversely impact upon NR's maintenance teams' ability to maintain our boundary fencing and boundary treatments. Access to NR's land may not always be granted and if granted may be subject to railway site safety requirements and special provisions with all associated railway costs charged to the applicant. As mentioned above, any works within Network Rail's land would need approval from the NR Asset Protection Engineer. This request should be submitted at least 20 weeks before any works are due to commence on site and the applicant is liable for all associated costs (e.g. all possession, site safety, asset protection presence costs). However, NR is not required to grant permission for any third-party access to its land. 	 Mesh cladding proposed to provide secure boundary against Network Rail side of the building. Windows and cladding specified as antiglare to avoid distractions for train drivers. Structural design to follow Network Rail guidance – Forms and Checklists provided by NR attached for reference, to completed and signed off by NR before construction. The applicant is in ongoing discussions with Network Rail. An informative shall be included to advise that the applicant must continue discussions with them and comply with their procedural requirements and restrictions throughout the design and construction process.

Stakeholder	Question/Comment	Response
Transport for London	(Comments prior additional transport info. Being submitted)	Additional information was submitted by the applicant to address the concerns of TFL with regards to cycle parking. Clarification was
	Cycle parking	provided in relation to the development being
	 Cycle parking The floor space for each use should be provided in GEA (sqm) so TfL can ensure the proposed cycle parking is compliant with policy T5 (Cycling) of the London Plan. All cycle parking facilities and access should be designed in accordance with Chapter 8 of the London Cycling Design Standards (LCDS) and at least 5% of the total cycle parking provision should be able to accommodate larger cycles, including adapted cycles for disabled people. Car parking Given the high PTAL rating this site benefits from, TfL would expect this site to be car free. The re-provision of existing spaces is not an acceptable reason to retain car parking in such a well-connected location. It is disappointing to see that disabled persons parking will be located outside of the red line boundary while general car parking spaces will be prioritised and placed on site, which is contrary to policy T6.5 (Nonresidential disabled persons parking), part B of the London Plan. TfL urges this to be reviewed, and for the design to be amended to ensure disabled persons parking bays are located as close as possible to the building entrance or facility they are associated with. Travel plan The Framework Travel Plan appears acceptable in principle. The Travel Plan should be secured by 	provided in relation to the development being car free, and the 2 parking spaces on plans were needed to be retained by no. 549 High Road due to a legal matter. A vehicle tracking document was provided and a delivery and servicing plan will be required by condition. Whilst London Overground were not formally consulted at the beginning of the consultation process, the applicant confirmed that they have been engaging with the Asset Protection Team and engineers from Network Rail through the design process, who have not raised and objection to this planning application.
	condition.	
	Delivery and servicing	
	 It is understood deliverers will be undertaken within the Morrison Yard car park. Swept path analysis for 	

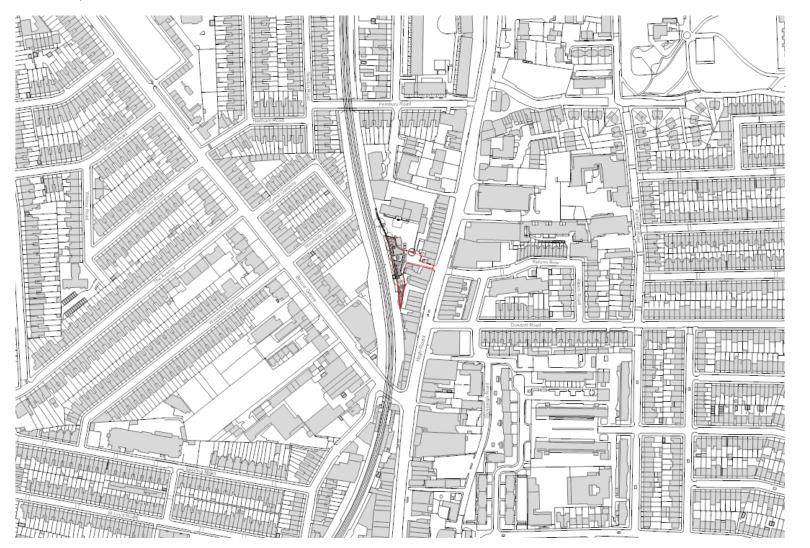
Stakeholder	Question/Comment	Response
	delivery and servicing vehicles accessing/egressing this area should be provided to ensure highway safety	
	is maintained throughout the operational period in line	
	with the Mayor's Vision Zero approach, which aims to	
	reduce all deaths and serious injuries on London's	
	transport network by 2041.	
	- More information on the servicing and delivery	
	arrangements should be provided in the form of a Delivery and Servicing Plan (DSP), produced in line	
	with TfL guidance. The DSP should identify measures	
	to mitigate the impact of servicing and deliveries and	
	set out how sustainable freight will be encouraged and	
	enabled, for example through the provision of on-site	
	cargo cycle parking	
	Construction	
	- A Construction Logistics Plan (CLP) should be	-
	provided and secured by condition, designed in line	
	with TfL guidance:	
	https://constructionlogistics.org.uk/wp- content/uploads/2020/03/CLP-Guidance-by-CLOCS-	
	March-2020-v1.5.pdf The following points should be	
	addressed/considered in the CLP:	
	 The delivery times and routes of the 	
	construction vehicles.	
	 Swept path analysis demonstrating how 	
	construction vehicles will access and egress	
	the site in a forward gear.	
	 The use of Fleet Operators Recognition Scheme (FORS) operators or similar. 	
	 Temporary obstructions during construction 	
	and delivery must be kept to a minimum and	
	should not encroach on the clear space	
	needed to provide safe passage for	
	pedestrians and cyclists.	
	London Overground	

Stakeholder	Question/Comment	Response
Stakeholder	Question/Comment - It appears the site backs onto London Overground infrastructure. Therefore, London Overground Infrastructure Protection should be consulted on this application and their comments considered prior to determination. (Comments following submission of additional transportation info. Being submitted by the applicant) It is encouraging to see our comments addressed, however I note there is no mention of the proposed disabled parking being relocated closer to the building. If this is not possible, then the applicant should ensure the route to the parking is level and on a firm ground surface. Regarding the DSP, it most likely would be easier if the applicant provided a draft DSP so the condition only has to be worded around updating the document. However, if the council are ok with the applicants suggestion to be included within the planning conditions and they are satisfied the expected vehicle numbers can be accommodate on site or in a nearby loading bay, then this should be ok. As the vehicle tracking shows reversing on site, which is not encouraged by TfL due to safety concerns, we recommend trained banksmen to be present at all times when vehicles are on site and contractors with a FORS membership of silver or above to be utilised. In light of the above, TfL have no further on this application.	Response
NEIGHBOURING PROPERTIES	 Overall support for the scheme Support for scheme, but suggestions put forward for 	The comments regarding the design of the proposal were taken into account in the


Stakeholder	Question/Comment	Response
	how they considered the design could be improved	assessment of the design and heritage merits of
		the proposal.

Appendix 2 Plans and Images

Location plan



Aerial photograph



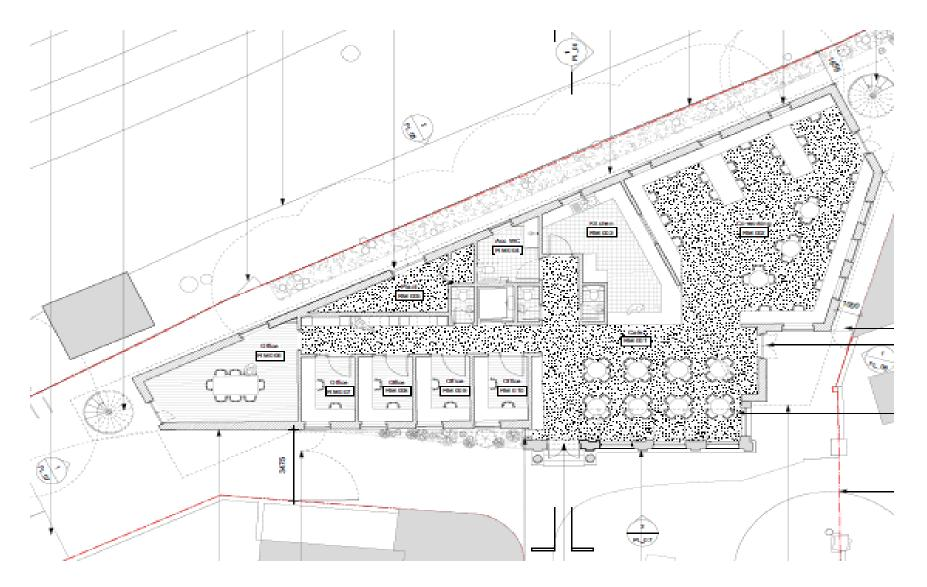
Site layout as existing



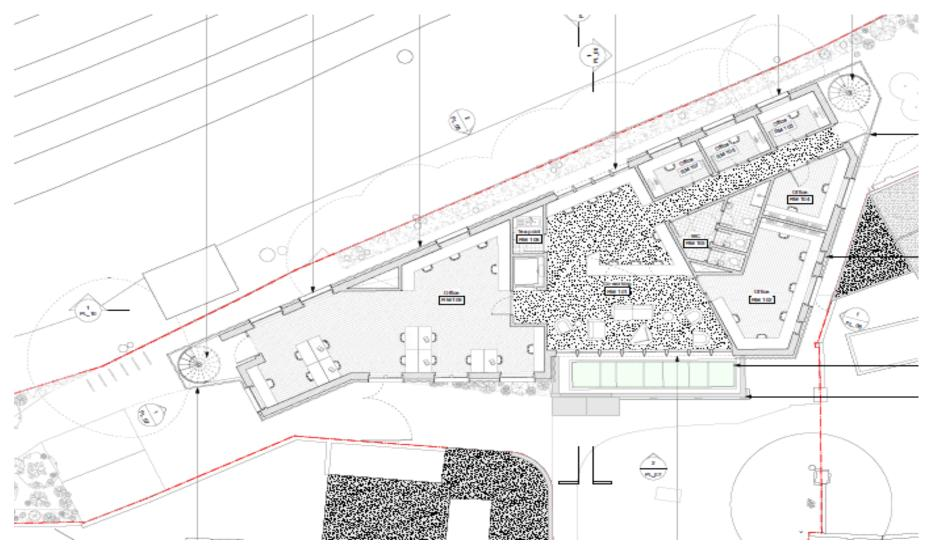
Site layout as proposed

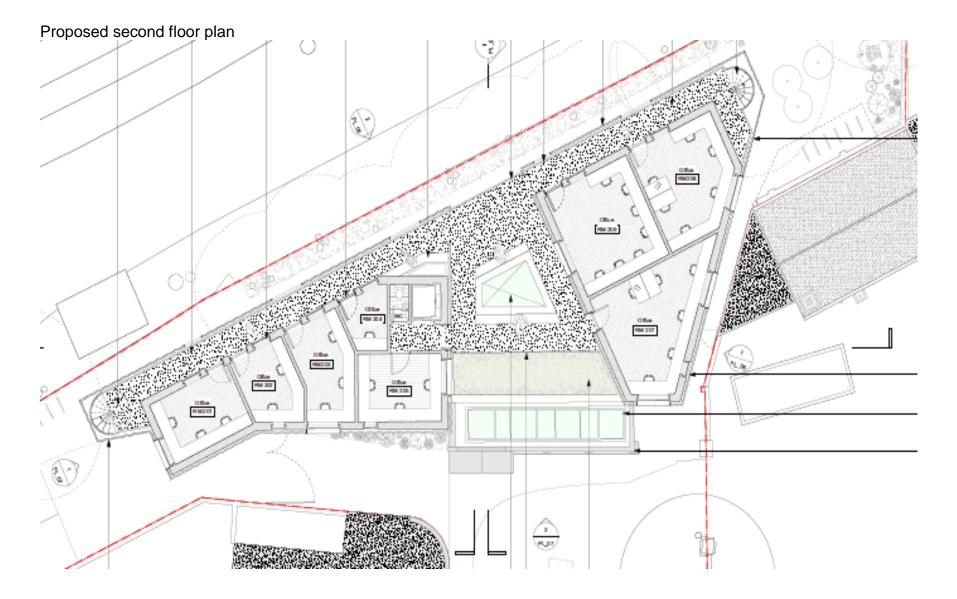


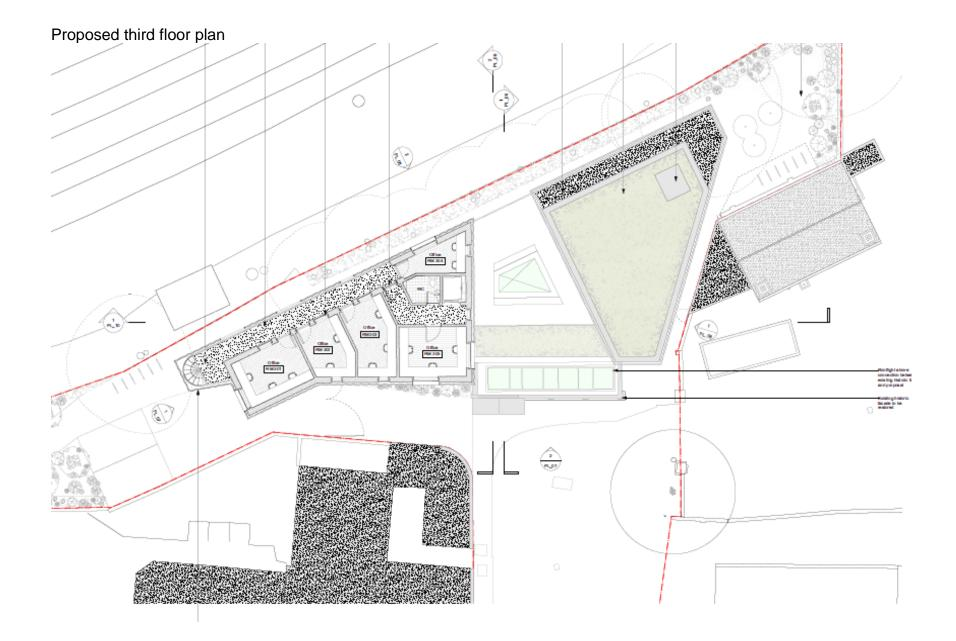
Proposed ground floor plan



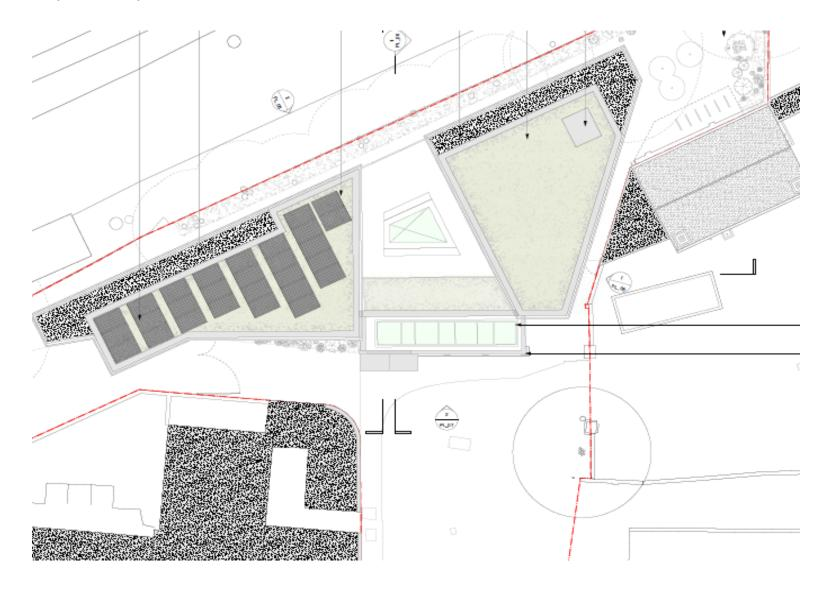
Proposed first floor plan







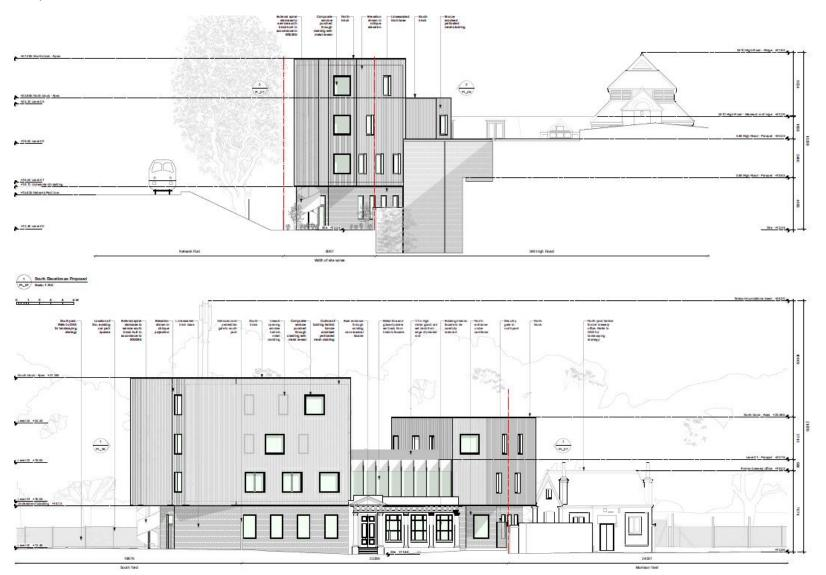
Proposed roof plan



Proposed north and west elevations

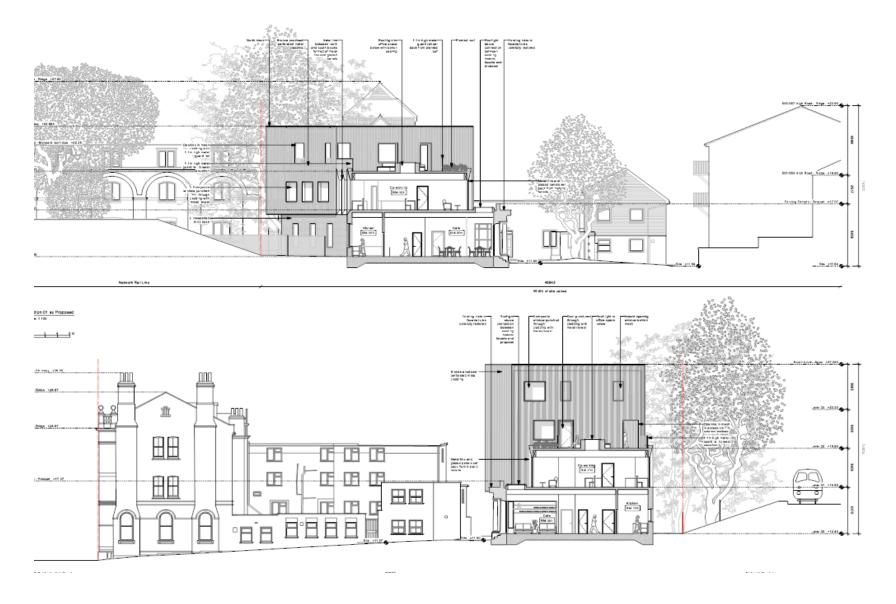


Proposed south and east elevations



Proposed elevation from High Road





Proposed Computer Generated Image (CGIs): Image of proposed development from the High Road



Inside courtyard



Inside courtyard looking south west



Planning Sub-Committee Report

Inside southern courtyard looking north



Appendix 3 QRP Notes

CONFIDENTIAL

1. Project name and site address

The Gatehouse, 551B High Road, London N17 6SB

2. Presenting team

Gabriela Martino	London Borough of Haringey
David Knight	DK-CM Architects
James Hills	DK-CM Architects
Tom Copp	RPS

3. Planning authority's views

Redevelopment of the Gatehouse, within Morrison Yard, presents an excellent opportunity for regeneration – with the potential to enliven the town centre and generate economic activity on and behind the High Road. The challenge will be for the development to respond sympathetically to the distinctive locally listed Gatehouse as well as the wider site context.

The proposed building retains the stone façade of the Gatehouse. There is some concern about the appropriateness of a new building of three to four storeys. Planning officers would also welcome comments on the proposed architectural expression of the building, including materials.

Two pre-application meetings have been held with the applicant.

4. Quality Review Panel's views

Summary

The Quality Review Panel commends the initiative to exploit the potential of the Gatehouse to support regeneration, including by stimulating economic activity and improving the public realm. It recommends a rigorous analysis of the site, and the spaces to be created, in order to identify the optimum location, scale and massing of the new building. The panel stresses the importance of existing trees on or bordering the site to the quality of the development. The relationship between the new building and the trees must be carefully considered. The panel considers the proposed scale and massing of the building to be excessive – and out of keeping with its context. It suggests a reduction in height and / or reconfiguration of its footprint. Further work is required on the architectural expression of the building, including to ensure a sympathetic relationship to the retained Gatehouse façade. The panel recommends further interrogation of how each of the proposed yards might be used, and particularly encourages further thought to East Yard as the entrance to the development. It also recommends careful consideration of microclimatic conditions, including sunlight and daylight levels to the building, potential overheating, and noise from the railway line.

These comments are expanded below.

Report of Formal Review Meeting 24 July 2019 HQRP84 _551B High Road [=

Strategic approach

- This project offers exciting opportunities for regeneration not only to exploit
 a delightful heritage asset but also to upgrade the rather unloved public realm
 associated with it. Bringing the 'back yards' of the High Road back into use is
 an initiative to be commended.
- There are, however, significant challenges. The panel suggests that, rather than an initial focus on the new building, a rigorous analysis of the character of the yard spaces and how they might work could be a better starting point.
- A more incisive analysis of the site would then inform the optimum location, scale and massing for the building. There may be a number of ways to accommodate the required amount of office space on this site. The panel therefore encourages the design team to explore alternative approaches to the development of 551B High Road and associated public realm.
- The panel stresses the importance of the existing trees on or bordering the site, including those on its western boundary along the railway line. These trees are critical – offering relief from the more urban character of the High Road and attracting people into the site.
- The proposal includes a temporary 'host' space to the north of the Gatehouse and the retained single storey building. This space is intended to host public social events and support activation of the North Yard. The panel suggests that this initiative would be better considered separately from that for 551B High Road, with a separate planning application. (Its inclusion would also result in the loss of existing trees.)

Scale and massing

- The panel considers the proposed scale and massing of the new building to be excessive. It appears to overwhelm the retained façade and also the adjacent existing one storey building. A more modest scale and massing for the new building would also relate better to the renovated brewery building in Morrison Yard.
- A distinctive character of the Bruce Grove Conservation Area is larger buildings along the High Road and smaller ones in the 'back yards', more akin to a mews. A change in this character would have to be justified.
- The panel thinks that the balance between old and new has yet to be successfully calibrated. It recommends that the height of the new building be reduced by at least one storey. An equivalent amount of floor space could be achieved by an alternative approach to scale and massing. Reducing the height of the building, and possibly shifting its footprint into the South or East Yards, would also ensure visibility of the trees to its rear – which the panel considers critical.

Report of Formal Review Meeting 24 July 2019

CONFIDENTIAL

 New tree planting is proposed for the North Yard. The panel stresses the importance of these being planted in tree trenches, rather than in raised planters which would jeopardise their longevity.

Microclimatic conditions

- It is important to carefully consider the relationship between the new building
 and the trees on site. Trees along the western boundary of the site will
 significantly reduce sunlight and daylight to office spaces. If, however, trees
 are removed, an extensive southwest facing elevation without shade would be
 vulnerable to solar gain and overheating. Measures to mitigate this and also
 noise from the railway should be explored.
- The panel recommends further work to explore how passive design can be exploited to maximise the site's potential. This could include reconsidering the building's orientation.

Next steps

- The Quality Review Panel encourages the design team to continue to explore different options for development of the site associated with 551B High Road, taking into account the comments above, and in consultation with planning officers.
- It would welcome the opportunity to comment again on the proposal for this site as it is developed further.

Page 158

CONFIDENTIAL

Appendix: Haringey Development Management DPD

Policy DM1: Delivering high quality design

Haringey Development Charter А All new development and changes of use must achieve a high standard of design and contribute to the distinctive character and amenity of the local area. The Council will support design-led development proposals which meet the following criteria: а Relate positively to neighbouring structures, new or old, to create a harmonious whole; Make a positive contribution to a place, improving the character and quality of b an area; Confidently address feedback from local consultation; С d Demonstrate how the quality of the development will be secured when it is built; and Are inclusive and incorporate sustainable design and construction principles. е Design Standards Character of development в Development proposals should relate positively to their locality, having regard to: Building heights: а Form, scale & massing prevailing around the site; b С Urban grain, and the framework of routes and spaces connecting locally and more widely; d Maintaining a sense of enclosure and, where appropriate, following existing building lines; е Rhythm of any neighbouring or local regular plot and building widths; Active, lively frontages to the public realm; and f Distinctive local architectural styles, detailing and materials. g

Report of Formal Review Meeting 24 July 2019 HQRP84 _551B High Road L=

Page 159



London Borough of Haringey Quality Review Panel

Report of Formal Review Meeting: 551B High Road

16 December 2020 Video conference

Panel

Peter Studdert (chair) Martha Alker Phil Armitage Stephen Davy Louise Goodison

Attendees

Richard Truscott	London Borough of Haringey
Elisabetta Tonazzi	London Borough of Haringey
Roland Sheldon	London Borough of Haringey
Sarah Carmona	Frame Projects
Kyriaki Ageridou	Frame Projects

Apologies / report copied to

Rob Krzyszowski	London Borough of Haringey
Dean Hermitage	London Borough of Haringey
John McRory	London Borough of Haringey
Lucy Morrow	London Borough of Haringey
Shamiso Oneka	London Borough of Haringey
Rodney Keg	London Borough of Haringey
Manmohan Dayal	London Borough of Haringey

Confidentiality

This is a pre-application review, and therefore confidential. As a public organisation Haringey Council is subject to the Freedom of Information Act (FOI), and in the case of an FOI request may be obliged to release project information submitted for review.

Report of Formal Review Meeting 16 December 2020 HQRP84 _551B High Road

CONFIDENTIAL

1.

Project name and site address

The Gatehouse, 551B High Road, London N17 6SB Pre-App Reference: PRE/2020/0196

2. Presenting team

Gabriela Martino	London Borough of Haringey
AI Scott	IF_DO
Jamie Agnew	IF_DO
Simon Maybury	IF_DO

3. Aims of the Quality Review Panel meeting

The Quality Review Panel provides impartial and objective advice from a diverse range of experienced practitioners. This report draws together the panel's advice and is not intended to be a minute of the proceedings. It is intended that the panel's advice may assist the development management team in negotiating design improvements where appropriate and, in addition, may support decision-making by the Planning Committee, in order to secure the highest possible quality of development.

4. Planning authority's views

The application site is located within the Tottenham High Road/Bruce Grove Conservation Area, and there is a cluster of locally listed buildings both within and surrounding the site. The site includes a large section of land to the rear of 551 High Road, N17, comprising Morrison Yard and 551B High Road. Morrison Yard is a car park serving a range of light industrial and workspace units within the former Morrison Brewery. To the immediate north of 551B (within the site) is a single storey building currently used by a catering company. 551B High Road itself is a single storey, locally listed building currently in use as a church. The south of the site is a car park, largely disused. The west of the site is bounded by the embankment of the rail track under Network Rail ownership, designated as an ecological corridor.

The application proposes the part-demolition and extension of the existing building (551B High Road) to a three/four storey building comprising new workspaces and a mix of community floorspace, a café, communal and private yards for amenity, and service spaces. New planting and improved hardstanding/boundary treatments are proposed.

Officers would value the panel's comments on how the massing, bulk and scale of the development, as well as the indicative materials, relate to its surroundings. Its views on the revised layout, the inclusion of rooftop and communal / private yards, and the overall design quality of the proposals, would also be welcomed.

Report of Formal Review Meeting 16 December 2020 HQRP84 _551B High Road [=

CONFIDENTIAL

5. Quality Review Panel's views

Summary

The Quality Review Panel welcomes the opportunity to consider the proposals for 551B High Road. While the site offers tremendous opportunities, it also presents significant challenges to development and the panel applauds the progress that the design team has made. The current proposals represent a huge step forward from the previous scheme.

The panel thinks that the scheme could be very beneficial for the local economy and it hopes that adequate funding is secured to allow the project to be fully realised. As design work progresses, the panel feels that there will need to be a very careful balance struck between the constraints of the site and the viability of the scheme, both in construction and in operation.

The panel welcomes the depth of thinking that has informed the development of the proposals to date. It supports the broad approach to massing, including the inclusion of a more informal, lighter-weight structure above the solid base of the existing building. The garden areas proposed represent a great asset for the development and the local community. As the project continues to evolve, scope for refinement remains, including to the entrance arrangements, the internal circulation and organisation of spaces, as well as the materiality of the light-weight structure, the roofscape, and the approach to daylight, ventilation and cooling. Further details on the panel's views are provided below.

Scale and massing

- The panel broadly supports the current scale and massing of the proposals; the aim of retaining a glimpsed view of the tree line behind is very important and should be retained. It understands that this has informed the decision to split the upper floor plans and the circulation.
- The panel would not support an additional storey on the right-hand (northern) wing of the building, in large part due to accessibility concerns. The provision of a platform lift would not be an acceptable solution.

Scheme layout and access

 The panel would encourage the design team to provide two primary entrances into the main body of the building; one at the side, accessed via a ramp as currently proposed, and the other utilising the existing formal doorway on the front elevation of the building. It will be important to retain the existing entrance, as it will be highly visible from the High Road, and it acts as a visual 'signal' that the building is open, and welcoming. The panel considers that it is an acceptable solution to split the entry ramp and stairs to a historic building,

Report of Formal Review Meeting 16 December 2020 HQRP84 _551B High Road

_
_

Page 162

CONFIDENTIAL

in this way. Providing - and visually 'celebrating' - both entrances will be very positive.

- Further consideration of the circulation strategy for the building would also be
 encouraged. Separating the staircase circulation and the lift circulation will
 result in problems with navigation around the building and reduce the sense of
 community. Locating the staircases externally at either end of the building
 would also make them feel like fire escapes. Adjusting the floorplan to bring
 one of the staircases inside and locating it centrally near the lift, would bring
 the building's occupants together.
- Bringing the southern stair inside could also reduce the length of the southern corridor and allow a larger room at that end of the building, which could take advantage of the view over the garden to the south.
- The panel would also support further consideration of the upper floor circulation. Accessing small offices from an external corridor will impair the thermal performance of the building and may result in reduced comfort for the occupants. Exploration of options to enclose the corridor would be welcomed. However, the panel understands that a balance will need to be struck between optimising the office accommodation, minimising the impact on the adjacent trees, and achieving a viable scheme.
- Provision of additional meeting space would be encouraged within the office accommodation, in addition to a small kitchenette on each floor.
- Enhancing the flexibility of the layout will be important to ensure that the office accommodation can meet changing requirements over time. Making some of the walls demountable would help achieve this.

Architectural expression and roofscape

- The panel feels that too many contrasting materials are proposed within the new elevations and that a simpler palette would be more successful.
- The panel feels that a solid brick base at ground floor level, with a lighterweight expression above, would work well, but questions the practicality of the perforated metal mesh. Maintenance of this mesh, and cleaning the awkward gaps between different layers of the external fabric, may prove very difficult, especially given the close proximity of a tree belt that will shed leaves each year.
- Scope to create a more interesting roofscape remains, through manipulation
 of the forms and the articulation of the current roof planes.

Report of Formal Review Meeting 16 December 2020 HQRP84 _551B High Road [=

4

Page 163

CONFIDENTIAL

building, as the proposed elevational materials do not have much thermal mass, so some form of passive or active cooling will likely be needed as the climate gets hotter.

Next steps

 The design team, in consultation with Haringey officers, should seek to address the specific points raised at this review. The panel would be happy to consider the evolving proposals at a further Chair's Review, if required.

Appendix: Haringey Development Management DPD

Policy DM1: Delivering high quality design

Haringey Development Charter

- A All new development and changes of use must achieve a high standard of design and contribute to the distinctive character and amenity of the local area. The Council will support design-led development proposals which meet the following criteria:
- Relate positively to neighbouring structures, new or old, to create a harmonious whole;
- b Make a positive contribution to a place, improving the character and quality of an area;
- c Confidently address feedback from local consultation;
- Demonstrate how the quality of the development will be secured when it is built; and
- Are inclusive and incorporate sustainable design and construction principles.

Design Standards

Character of development

- B Development proposals should relate positively to their locality, having regard to:
- Building heights;
- Form, scale & massing prevailing around the site;
- Urban grain, and the framework of routes and spaces connecting locally and more widely;
- Maintaining a sense of enclosure and, where appropriate, following existing building lines;
- e Rhythm of any neighbouring or local regular plot and building widths;
- f Active, lively frontages to the public realm; and
- g Distinctive local architectural styles, detailing and materials.

Report of Formal Review Meeting 16 December 2020 HQRP84 _551B High Road This page is intentionally left blank



	Report for:	Planning Sub Committee Date: 08 June 2021	ltem Number:	
--	-------------	--	-----------------	--

Title:	Update on major proposals	

Report Authorised by:	Dean Hermitage
--------------------------	----------------

Lead Officers:	John McRory & Robbie McNaugher
----------------	--------------------------------

Ward(s) affected:	Report for Key/Non Key Decisions:
All	

1. Describe the issue under consideration

1.1 To advise the Planning Sub Committee of major proposals that are currently in the pipeline. These are divided into those that have recently been approved; those awaiting the issue of the decision notice following a committee resolution; applications that have been submitted and are awaiting determination; and proposals which are the being discussed at the pre-application stage. A list of current appeals is also included.

2. Recommendations

2.1 That the report be noted.

3. Background information

3.1 As part of the discussions with members in the development of the Planning Protocol 2014 it became clear that members wanted be better informed about proposals for major development. Member engagement in the planning process is encouraged and supported by the National Planning Policy Framework 2019 (NPPF). Haringey is proposing through the new protocol to achieve early member engagement at the pre-application stage through formal briefings on major schemes. The aim of the schedule attached to this report is to provide information



on major proposals so that members are better informed and can seek further information regarding the proposed development as necessary.

4. Local Government (Access to Information) Act 1985

- 4.1 Application details are available to view, print and download free of charge via the Haringey Council website: <u>www.haringey.gov.uk</u>. From the homepage follow the links to 'planning' and 'view planning applications' to find the application search facility. Enter the application reference number or site address to retrieve the case details.
- 4.2 The Development Management Support Team can give further advice and can be contacted on 020 8489 5504, 9.00am-5.00pm Monday to Friday.

Update on progress of proposals for Major Sites

June 2021

Site	Description	Timescales/comments	Case Officer	Manager
APPLICATIONS	DETERMINED AWAITING 106 TO BE	SIGNED		
Lockkeepers Cottage, Ferry Lane HGY/2020/0847	Redevelopment of the site comprising the demolition of existing buildings and the erection of a new building ranging in height from 3 to 6 storeys to accommodate 13 residential units (Use Class C3), employment floorspace (Use Class B1a) at upper ground and first floor level and retail / café floorspace (Use Class A1 / A3) at lower ground floor level, along with associated landscaping and public realm improvements, cycle parking provision, plant and storage and other associated works.	Resolution to grant given at July 2020 Committee. Negotiations on the legal agreement are ongoing.	Chris Smith	Robbie McNaugher
Northumberland Terrace 790-814 High Road, Tottenham, N17	THFC prposal for 2,700sqm (GIA) of A1/A2/A3/B1/D1/D2 floorspace and refurbishment of the Listed Buildings fronting the High Road.	Resolution to grant given at Oct 2020 Committee. Legal agreement to be signed.	Graham Harrington	Robbie McNaugher
Pool Motors 7 Cross Lane N8 HGY/2020/1724	Demolition of existing buildings and erection of two buildings of five storey (Block B) and six storey (Block A) comprising flexible commercial floorspace (Use Class A1, A2, B1(a-c), B8, D1 and D2) at ground floor level of Block A and housing including associated hard and soft landscaping, refuse and recycling storage and car parking and cycle storage.	Members resolved to grant planning permission subject to the signing of a section 106 legal agreement. Legal agreement to be signed.	Valerie Okeiyi	John McRory

26-28 Brownlow Road	Demolition of existing buildings; erection of a part-3 and part-4 storey building comprising 23 flats; erection of 1 detached dwelling to the rear with 2 parking spaces, provision of 3 disabled parking spaces at the front; cycle, refuse and recycling storage; provision of new access onto Brownlow Road and accessway to the rear.	Resolution to grant given at April 2021 planning sub-committee S106 legal agreement being drafted	Tobias Finlayson	John McRory
APPLICATIONS	SUBMITTED TO BE DECIDED			
Units 1-6 Unicorn works, 21-25 Garman Road N17 HGY/2020/3186	Reconstruction of the industrial unit (to replace that of a previously destroyed in the fire)	Seeking to ensure fencing reflects Mowlem Trading Estate and design coordination with neighbouring sites. Awaiting progress on S106 EoT agreed	Tania Skelli	Robbie McNaugher
Unit A&B 27- 31 Garman Road, London N17 0YU - Finebake Limited HGY/2021/0579	Erection of two replacement B2/B8 units following fire damage and demolition of the original units.	Registered Energy comments to be addressed S106 drafted.	Sarah Madondo	Robbie McNaugher 💮
Chocolate Factory	Minor changes to approved block E (S96a) Changes to wording of some conditions (S96a) Changes to S106 (Deed of variation)	Chocolate factory review meetings with applicant (Workspace) on-going	Valerie Okeiyi	John McRory
Tottenham Hotspur Stadium North Eastern Building and	Reserved Matters applications	Being presented to committee	Neil McClellan	Robbie McNaugher

Extreme Sports Centre				
Branksome Courtenay Avenue London N6 4LP	Demolition of existing dwelling house (Class C3) and erection of replacement dwelling house (Class C3), including accommodation at basement, ground, first floor and roof levels with associated landscaping to front and rear garden areas	PPA signed. Expires 19/7/21	Tania Skelli	John McRory
109 Fortis Green VOID/2020/3396	Demolition of all existing structures and redevelopment of the site to provide 10 residential units (use class C3) comprising of 6 x residential flats and 4 mews houses and 131m2 of flexible retail/ office unit (use class A1/A3/B1) including basement car parking and other associated works.	Invalid – awaiting viability report Planning permission expired September 2019 with no implementation taking place This scheme is the same scheme approved by the S73 material amendment that was granted in 2017	Roland Sheldon	Matthew Gunning
Cross House, 7 Cross Lane N8 VOID/2021/0428	Demolition of existing building; redevelopment to provide business (Class E(g)(iii)) use at the ground, first and second floors, residential (Class C3) use on the upper floors, within a building of six storeys plus basement, provision of 7 car parking spaces and refuse storage	Invalid Documents outstanding	Valerie Okeiyi	John McRory
IN PRE-APPLIC	ATION DISCUSSIONS		•	•
Ashley House (Levenes)	Demolition and rebuild as 20 storey tower for 90 units, with office space	Pre-app meetings held and advice note issued.	Samuel Uff	John McRory

Wood Green Corner Masterplan	Masterplan for Wood Green Corner, as defined in draft Wood Green AAP as WG SA2 (Green Ridings House), SA3 (Wood Green Bus Garage) and SA4 (Station Road Offices)	Pre-app advice issued. Discussions to continue.	Samuel Uff	John McRory
Goods Yard White Hart Lane Banqueting Suite 819-821 High Rd 867-879 High Road	Proposal to amend previous proposals for Goods Yard and 867- 879 High Road and new development on Banqueting Suite site. Part of High Road West Masterplan Area.	Pre-app meetings held and advice note issued. Submission expected before the end of May.	Graham Harrington	Robbie McNaugher
Broadwater Farm	Demolition and rebuild of Northolt and Tangmere blocks to provide up to 375 homes, landscaping and public realm improvements.	Pre-app meetings and a QRP held. Public consultations ongoing. 2nd QRP and meeting with the GLA are expected in the Summer.	Chris Smith	Robbie McNaugher
Mecca Bingo	250-300 residential units, replacement bingo hall and other commercial uses	Pre-app advice note issued.	Chris Smith	John McRory
Mary Fielding Guild Care Home, 103- 107 North Hill	Demolition of the existing Mary Feilding Guild Care Home (Use Classes Order C2) and the redevelopment of the site to provide a new 72 bed care home with ancillary communal facilities, services and amenities.	PPA signed. Further pre-app discussions taking place.	Neil McClellan	John McRory
Hornsey Police Station, 94-98	Retention and change of use of main historic police station building, demolition of extensions	Pre-app advice note issued 30.03.2021. Ok in principle	Neil McClellan	John McRory

Tottenham Lane, N8	and ancillary buildings and erection of new buildings to provide 25 new residential units. Pre-app advice is being sought by the Met Police. They intend to sell the site based on the advice they receive. They will not be working up a planning application or undertaking any detailed design work.	subject to reassurances on future policing in the area. Welcome retention of historic police station building. Ok with demolition of newer buildings. Concerns with the scale of the proposed new build elements.		
Cranwood House, Muswell Hill Road/Woodside Ave, N10	Redevelopment of site for residential and associated amenity space, landscaping, and parking.	Pre-application discussions ongoing. 2 nd QRP - 26 th Aug 2020. Pre- committee briefing - 11 th March. Submission expected June 2021	Phil Elliott	Robbie McNaugher
Remington Road, N15 6SR	Council development of open land and garages for 35 residential units and associated landscaping, public realm improvements, play space, cycling and refuse stores.	Presented as pre-app to Sept Committee QRP on 18th Nov Submission expected June 2021	Laurence Ackrill	Robbie McNaugher 0
Adj to Florentia Clothing Village Site Vale Road	Light industrial floorspace	Pre-application discussions ongoing Application expected 3 rd quarter	Tobias Finlayson	Robbie McNaugher
Drapers Almshouses Edmansons Close	Amalgamation, extension and adaptation of existing almshouses to provide 22 x 3 bedroom family dwellings; and creation of additional units on site to provide 1 further 3 bedroom dwelling; 7 x 2 bedroom dwellings and 12 x 1 bedroom	Pre-application discussions ongoing	Tobias Finlayson	John McRory

	dwellings (specifically provided for housing for older people)			
679 Green Lanes	Redevelopment of the site to provide up to 121 new homes, new office and retail space.	Preapp note issued	Samuel Uff	John McRory
44 Hampstead Lane	Use Class C2 high quality specialist dementia care with 73 en-suite bedrooms and communal facilities	Held QRP on 03/02/2021. Preapp note sent.	Samuel Uff	John McRory
Selby Centre	Community centre replacement and council housing with improved sports facilities and connectivity	Pre-apps meetings commenced in March. Presented to QRP in May. Talks ongoing with Officers and Enfield Council.	Phil Elliott	Robbie McNaugher
139-143 Crouch Hill	Redevelopment of 139 - 143 Crouch Hill to provide 31 residential units (3 affordable) and 55sqm commercial, with basement parking and additional 250sqm commercial. Maximum height of 6 storeys.	Pre-app meeting held on 22/01/2021. Previously 139-141 but has been extended to include no.143. Pre-app note issued.	Samuel Uff	John McRory
573-575 Lordship Lane	Redevelopment of four storey residential development of 17 units.	Three pre-app meetings and a QRP now held. Another pre-app meeting expected before presentation at the Pre- Application Committee.	Chris Smith	John McRory

48-54 High Road, Wood Green	Redevelopment of the site to create a part 6 storey and part 8 storey mixed use development over the existing retail units at ground floor to provide 76 residential dwellings, 2,800sqm of ground floor retail, 868sqm of first floor retail and office space.	Pre-application letter issued. Revised scheme to be submitted.	Chris Smith	John McRory
25-27 Clarendon Road off Hornsey Park Road	Redevelopment of the site to provide new commercial floorspace, 66 flats over in 9 storey high building with associated parking, and amenity space.	Pre-application response issued.	Valerie Okeiyi	John McRory
Warehouse living proposals: Overbury/Eade Road, Arena Design Centre, Haringey Warehouse District	Warehouse Living and other proposals across 2 sites.	Draft framework presented for Overbury /Eade Road Sites, further pre-application meetings scheduled, PPA signed. QRP 12 February 2020	Phil Elliott	Robbie McNaugher
Warehouse living proposal - Omega Works Haringey Warehouse District	Warehouse Living and other proposals.	Pre-application discussions taking place. QRP 23 Sept 2020	Phil Elliott	Robbie McNaugher 🕁
311 Roundway	Mixed Use Redevelopment – 70 Units	Officers have met with one landowner to seek a masterplanned approach. Impact on Bruce Caste will be considered. Pre-application discussions to commence soon.	Chris Smith	Robbie McNaugher

High Road West	Comprehensive redevelopment of site for residential led mixed-use scheme	Ongoing pre-application discussions taking place.	Philip Elliot	Robbie McNaugher
Gladstone House, N22	Demolition of existing buildings and erection of 15 storey mixed use commercial and residential for 44 dwellings	Pre-application report issued.	Samuel Uff	John McRory
36-38 Turnpike Lane London N8 0PS	Erection of 9 residential flats and commercial space at ground floor. (major as over 1000 square metres) (The Demolition of the existing structure and the erection of four-storey building with part commercial/residential on the ground floor and self-contained flats on the upper floors.)	Pre-application report issued. Awaiting full app	Tania Skelli	John McRory
1 Farrer Mews London N8 8NE	Proposed development to Farrer Mews to replace existing residential, garages & Car workshop into (9 houses & 6 flats)	Second pre-application meeting arranged following revised scheme Awaiting full app	Tania Skelli	John McRory
Osborne Grove Nursing Home/ Stroud Green Clinic 14-16 Upper Tollington Park N4 3EL	Demolition of a 32 bed respite home and clinic building. Erection of a new 70 bed care home and 10 studio rooms for semi-independent living, managed by the care home. Separate independent residential component comprising a mix of twenty self-contained 1 and 2 bedroom flats for older adults, planned on Happi principles. Day Centre for use of residents and	Pre-app advice issued 2 nd pre-app round under way (May 2021)	Tania Skelli	John McRory

	the wider community as part of a facility to promote ageing wellness.			
Partridge Way, N22	Council development of garages and adjoining land for block of 17 residential units and associated landscaping, play space, cycling and refuse stores	Pre-application discussions ongoing. QRP – 18 th March 2020	Conor Guilfoyle	John McRory
Wat Tyler House, Boyton Road, N8	Council development of car park for block of 14 residential units and associated landscaping, play space, cycling and refuse stores.	First pre-application discussions ongoing discussions Submission expected June 2021	Laurence Ackrill	John McRory
356-358 St. Ann's Road - 40 Brampton Road	Demolition of two buildings on corner of St. Ann's Rd and of coach house and end of terrace home on Brampton Rd and replacement with increased commercial and 9 self-contained homes.	Pre-application meeting held 30/07.	Phil Elliott	Robbie McNaugher
29-33 The Hale	'Shoulder' of 7 storeys and a 23-storey tower. Commercial at ground floor with residential above. Residential would comprise 366 co- living rooms or 435 rooms of student accommodation.	Pre-application meeting to be held 19/08. PPA agreed. Submission expected soon.	Phil Elliott	Robbie McNaugher
(Part Site Allocation SA49) Lynton Road London, N8 8SL	Demolition/Part Demolition of existing commercial buildings and mixed use redevelopment to provide 75 apartments and retained office space	Pre-app discussions ongoing	Tobias Finlayson	John McRory

Land at Pinkham Way	Open Storage (Class B8) - principle of development only	Pre-app advice issued	Tobias Finlayson	John McRory
Brunel Walk and Turner Avenue	Council development - Preliminary meeting to discuss matters of principle in relation to the siting, scale, massing of the proposed new development on Brunel Walk (c. 45 units) and the associated and comprehensive improvement/reconfiguration of the public realm/landscaping treatment on the Turner Avenue Estate.	Pre-app meeting held 17/12/20 Follow up pre-app meeting to take place	Valerie Okeiyi	Robbie McNaugher
Braemar Avenue Baptist Church, Braemar Avenue.	Demolition of dilapidated church hall, to allow construction of part 3, part 4 storey building (over basement) comprising new church hall extensions (204m2) and 16 flats. Internal and minor external alterations to adjacent listed church, together with landscaping improvements	Pre-app advice issued.	Valerie Okeiyi	John McRory
157-159 Hornsey Park Road, Wood Green	Redevelopment of existing dilapidated construction yard to provide 40 new-build self-contained flats.	Pre-app advice issued.	Valerie Okeiyi	John McRory
Far Field Sports Ground, Courtenay Avenue.	Various re-surfacing works to field and associated infrastructure	Pre-app advice issued.	Laurence Ackrill	John McRory
Reynardson Court Council Housing led project	Refurbishment and/or redevelopment of site for residential led scheme – 10 units	Pre-application discussions taking place	Laurence Ackrill	Robbie McNaugher

Woodridings Court - Crescent Road/Dagmar Road, N22	Developing a disused underground car park to the rear of an existing 4 storey block of Council flats adjacent the railway line	Pre-application discussions to take place	Valerie Okeiyi	Robbie McNaugher
Council Housing led project				
35-37 Queens Avenue	Reconfiguration of the existing internal layout and rear extension to create 16 self contained flats and redevelopment of existing garages in rear garden to provide 4 additional flats	Pre-app advice to be issued.	Valerie Okeiyi	John McRory
Clarendon Gasworks	Reserved Matters Phase 4 (H blocks)	Reserved matter discussions to take place	Valerie Okeiyi	John McRory
Major Application	n Appeals			
Guildens, Courtenay Avenue	Demolition of existing dwelling with retention of front facade and erection of replacement two- storey dwelling and associated extension to low ground floor and the creation of a basement leve			Laurence Ackrill Manager: John McRory
300-306 West Green Road HGY/2020/0158	Demolition of existing buildings and erection of a five-storey building (plus basement) comprising a retail unit at ground and basement levels and nineteen residential units above; and associated landscaping and the provision of an outdoor children's play area	Appeal submitted for Written Representations procedure. Appeal Statement sent to the Inspectorate. Awaiting a decision.		Chris Smith Manager: Robbie McNaugher

This page is intentionally left blank

Page 179

Agenda Item 12

HARINGEY COUNCIL

PLANNING COMMITTEE

APPLICATIONS DECIDED UNDER DELEGATED POWERS BETWEEN 05/04/2021 AND 21/05/2021

BACKGROUND PAPERS

For the purpose of the Local Government (Access to Information) Act 1985, the background papers in respect of the following items comprise the planning application case file.

In addition application case files are available to view print and download free of charge via the Haringey Council website: <u>www.haringey.gov.uk</u>

From the homepage follow the links to 'planning' and 'view planning applications' to find the application search facility. Enter the application reference number or site address to retrieve the case details.

The Development Management Support Team can give further advice and can be contacted on 020 8489 5504, 9.00am - 5.00pm, Monday - Friday.

Please see Application type codes below which have been added for your information within each Ward:

Application Type codes:

	-		51
ADV	Advertisement Consent	GTD	Grant permission
CAC	Conservation Area Consent	REF	Refuse permission
CLDE	Certificate of Lawfulness (Existing)	NOT DEV	Permission not required - Not Development
CLUP	Certificate of Lawfulness (Proposed)	PERM DEV	Permission not required - Permitted
COND	Variation of Condition	PERM REQ	Development
EXTP	Replace an Extant Planning Permission	RNO	Permission required
FUL	Full Planning Permission	ROB	Raise No Objection
FULM	Full Planning Permission (Major)		
LBC	Listed Building Consent		
LCD	Councils Own Development		
LCDM	(Major) Councils Own Development		
NON	Non-Material Amendments		
OBS	Observations to Other Borough		
OUT	Outline Planning Permission		
OUTM	Outline Planning Permission (Major)		
REN	Renewal of Time Limited Permission		
RES	Approval of Details		
TEL	Telecom Development under GDO		
ТРО	Tree Preservation Order application wor	rks	

Recomendation Type codes:

Page 180

	Borough of H oplications de	laringey ecided under delegated powers betv	veen 05/04/2	2021 and 21/05/20	021	Page 2 of
WARD	Alexand	Ira				
CLUP	Applicat	ions Decided: 3				
Applica	ation No:	HGY/2021/0628	Officer:	Conor Guilfoy	yle	
Decisio	on:	PERM DEV			Decision Date:	09/04/2021
Locatio	on:	326 Alexandra Park Roa	d N22 7BD			
Propos	sal:	Certificate of lawfulness for	single storey rear	extension.		
Applica	ation No:	HGY/2021/0763	Officer:	Conor Guilfoy	yle	
Decisio	on:	PERM DEV			Decision Date:	09/04/2021
Locatio	on:	73 Victoria Road N22 7>	G			
Propos	sal:	Certificate of lawfulness for extension and erection of r		n of single stor	ey side/rear grour	nd floor side return infill
Applica	ation No:	HGY/2021/1127	Officer:	Neil McClella	in	
Decisio	on:	PERM DEV			Decision Date:	22/04/2021
Locatio	on:	51 Grasmere Road N10	2DH			
Propos	sal:	Certificate of Lawfulness for timber sash windows.	r the like for like re	eplacement of	front elevation wir	ndows with triple glazed
COND	Applicat	ions Decided: 1				
Applica	ation No:	HGY/2021/0815	Officer:	Laurence Acl	krill	
Decisio	on:	GTD			Decision Date:	23/04/2021
Locatio	on:	20 Donovan Avenue N10) 2JX			
Propos	sal:	Variation of condition 2 (ap alterations to the approved	• • •	ched to plannii	ng permission HG	Y/2020/0354 involving
=UL	Applicat	ions Decided: 13				
Applica	ation No:	HGY/2021/0530	Officer:	Samuel Uff		
Decisio	on:	GTD			Decision Date:	06/04/2021
Locatio	on:	17 Cranbourne Road N1	0 2BT			
Propos	sal:	Proposed single storey rea	r extension.			
Applica	ation No:	HGY/2021/0531	Officer:	Conor Guilfoy	yle	
Decisio	on:	REF			Decision Date:	15/04/2021
Locatio	on:	283 Alexandra Park Roa	d N22 7BP			
Propos	sal:	Erection of rear garden out (retrospective)	buildings including	g shed and per	gola and associat	ed raised decking
Applica	ation No:	HGY/2021/0574	Officer:	Fatema Begu	um	
Decisio	on:	REF			Decision Date:	22/04/2021
Locatio	on:	102 Victoria Road N22 7	XF			
Propos	sal:	Erection of a roof terrace w outrigger.	ith one French do	or, enclosed w	rith railings to the r	rear of the first floor

London Borough of Ha	aringev	0		
List of applications de	cided under delegated powers between	05/04/	2021 and 21/05/2021	Page 3 of 55
Application No:	HGY/2021/0598	Officer:	Laurence Ackrill	
Decision:	REF		Decision Date:	14/04/2021
Location:	221 Albert Road N22 7AQ			
Proposal:	Dropped kerb and formation of a v	ehicle cros	sover to front of property.	
Application No:	HGY/2021/0662	Officer:	Laurence Ackrill	
Decision:	GTD		Decision Date:	07/04/2021
Location:	Surgery 125 Alexandra Park Roa	d N22 7U	N	
Proposal:	Construction of front entrance can	ору.		
Application No:	HGY/2021/0679	Officer:	Conor Guilfoyle	
Decision:	REF		Decision Date:	12/04/2021
Location:	54 Grosvenor Road N10 2DS			
Proposal:	Erection of hip-to-gable roof exten lights.	sion; forma	ation of rear dormer roof extension	on; Insertion of front roof
Application No:	HGY/2021/0682	Officer:	Conor Guilfoyle	
Decision:	GTD		Decision Date:	07/05/2021
Location:	11 The Avenue N10 2QE			
Proposal:	Erection of single storey side and lightwells, enlargement of existing			
Application No:	HGY/2021/0730	Officer:	Tania Skelli	•
Decision:	GTD		Decision Date:	20/05/2021
Location:	Flat B 56 Coniston Road N10 2E	BN		
Proposal:	Erection of single storey rear exter	nsion.		
Application No:	HGY/2021/0793	Officer:	Janey Zhao	
Decision:	GTD		Decision Date:	19/04/2021
Location:	7 Cecil Road N10 2BU			
Proposal:	Replacement of canopy at rear of	house.		
Application No:	HGY/2021/0831	Officer:	Laurence Ackrill	
Decision:	GTD		Decision Date:	27/04/2021
Location:	12 Vallance Road N22 7UB			
Proposal:	Construction of a single storey rea construction of side and rear dorm		n with alterations to existing first	floor rear terrace and
Application No:	HGY/2021/0938	Officer:	Matthew Gunning	
Decision:	GTD		Decision Date:	17/05/2021
Location:	6 Barnard Hill N10 2HB			
Proposal:	Construction of rear domer and ro	oflights in f	ront roof slope to facilitate loft co	onversion.
Application No:	HGY/2021/0975	Officer:	Laurence Ackrill	
Decision:	GTD		Decision Date:	12/05/2021
Location:	104 Alexandra Park Road N10	2AE		
Proposal:	Demolition of existing rear garage ground of commercial premises to	& link exte	•	-

-	Haringey ecided under delegated powers betv	en 05/04/2021 and 21/05/20)21	Page 4 of 55
Application No:	HGY/2021/0998	Officer: Samuel Uff		
Decision:	GTD		Decision Date:	20/05/2021
Location:	Ground Floor Flat 46 Ros	pery Road N10 2LJ		
Proposal:	Erection of rear outbuilding			
.BC Applicat	tions Decided: 1			
Application No:	HGY/2021/0791	Officer: Aikaterini Ko	ukouthaki	
Decision:	GTD		Decision Date:	12/05/2021
Location:	Alexandra Palace Alexan	a Palace Way N22 7AY		
Proposal:		edecoration and change of colo Great Hall to a 'Dark Aluminiu		
RES Applicat	tions Decided: 2			
RES Applicat Application No:	tions Decided: 2 HGY/2021/0873	Officer: Tania Skelli		
••		Officer: Tania Skelli	Decision Date:	20/05/2021
Application No:	HGY/2021/0873		Decision Date:	20/05/2021
Application No: Decision:	HGY/2021/0873 GTD 9 Alexandra Park Road I Discharge of details (insula ref. HGY/2020/3195 grante the rear elevation, alteration		rsuant to conditior thermal insulatior rear and side elev	n 4 of planning permission n to the side and part of vations to high
Application No: Decision: Location: Proposal:	HGY/2021/0873 GTD 9 Alexandra Park Road I Discharge of details (insula ref. HGY/2020/3195 grante the rear elevation, alteration performance composite wir	10 2DD on, materials and windows) put on 4/2/2021 for the addition of s to existing timber windows at	rsuant to conditior thermal insulatior rear and side elev sion to the rear ar	n 4 of planning permission n to the side and part of vations to high
Application No: Decision: Location: Proposal:	HGY/2021/0873 GTD 9 Alexandra Park Road I Discharge of details (insula ref. HGY/2020/3195 grante the rear elevation, alteration performance composite win mounted solar panels.	10 2DD on, materials and windows) put on 4/2/2021 for the addition of s to existing timber windows at lows, erection of 1.7sqm exten	rsuant to conditior thermal insulatior rear and side elev sion to the rear ar	n 4 of planning permission n to the side and part of vations to high
Application No: Decision: Location: Proposal: Application No:	HGY/2021/0873 GTD 9 Alexandra Park Road I Discharge of details (insula ref. HGY/2020/3195 grante the rear elevation, alteration performance composite wir mounted solar panels. HGY/2021/1103	10 2DD on, materials and windows) put on 4/2/2021 for the addition of s to existing timber windows at lows, erection of 1.7sqm extens Officer: Matthew Gur	rsuant to conditior thermal insulatior rear and side elev sion to the rear ar nning	n 4 of planning permission n to the side and part of vations to high nd installation of roof

ADV Applicati	ons Decided: 1			
Application No:	HGY/2021/0765	Officer: Conor Guilfoyle		
Decision:	GTD	Decision Date: 05/05/2021		
Location:	Block S1 Bounds Green Industrial Estate Bounds Green Road N11 2UD			
Proposal:	Advertisement consent for erecti	on of a totem sign displaying site details and tenant names.		

CLUP Applications Decided: 2

WARD: Bounds Green

Application No:	HGY/2021/0951	Officer:	Samuel Uff		
Decision:	PERM DEV			Decision Date:	10/05/2021
Location:	32 Northcott Avenue N22 7DB				
Proposal:	Certificate of lawfulness for hip to g	gable and	rear dormer ro	of extension	

	Borough of H pplications de	aringey cided under delegated powers between	05/04/2	2021 and 21/05/2021	Page 5 of 5
Applica	ation No:	HGY/2021/1121	Officer:	Laurence Ackrill	
Decisi	on:	PERM DEV		Decision Date: 23/04/202	1
Locatio	on:	4 Parkhurst Road N22 8JQ			
Propos	sal:	Certificate of lawfulness for a pro	posed rear o	lormer and rooflights to the front elevation.	
FLEX	Applicati	ions Decided: 1			
Applica	ation No:	HGY/2021/1241	Officer:	Roland Sheldon	
Decisi	on:	FLEXGTD		Decision Date: 06/05/202	1
Locatio	on:	75 Myddleton Road N22 8LZ			
Propos	sal:	Town and Country Planning (Gei	neral Permitte of use of the	t 4 of Schedule 2 (Temporary Buildings and ed Development) (England) Order 2015 (as ground floor premises from A1 use (retail) to ng from 01.04.2021.	amended), fo
FUL	Applicati	ions Decided: 4			
Applica	ation No:	HGY/2021/0626	Officer:	Conor Guilfoyle	
Decisi	on:	GTD		Decision Date: 14/04/202	1
Locatio	on:	44 Thorold Road N22 8YE			
Propos	sal:	Erection of rear dormer roof exte	nsion and in	sertion of front roof lights.	
Applica	ation No:	HGY/2021/0766	Officer:	Conor Guilfoyle	
Decisi	on:	GTD		Decision Date: 05/05/202	1
Locatio	on:	Block S1 Bounds Green Industr	ial Estate Bo	ounds Green Road N11 2UD	
Propos	sal:	Erection of a totem sign			
Applica	ation No:	HGY/2021/0790	Officer:	Roland Sheldon	
Decisi	on:	GTD		Decision Date: 20/04/202	1
Locatio	on:	52 Myddleton Road N22 8NW	!		
Propos	sal:			y into a self-contained flat, alterations and re alterations to existing and additional fenestra	
Applica	ation No:	HGY/2021/0802	Officer:	Tania Skelli	
Decisi	on:	GTD		Decision Date: 04/05/202	1
Locatio	on:	13 Braemar Avenue N22 7BY			
Propos	sal:	Formation of dormer window to r rooflights to front roofslope.	ear roofslope	e incorporating a slide open rooflight. Insertic	on of 3
LCD	Applicati	ions Decided: 1			
Applica	ation No:	HGY/2021/0876	Officer:	Matthew Gunning	
Decisi	on:	GTD		Decision Date: 18/05/202	1
Locatio	on:	Baden Court Gordon Road N1	1 2NY		

NON Applications Decided: 2

London Borough of List of applications	Haringey decided under delegated powers between	05/04/2	2021 and 21/05/2021		Page 6 of 5
Application No:	HGY/2021/0989	Officer:	Gareth Prosser		
Decision:	GTD	Children	Decision	Date:	08/04/2021
Location:	Prince Of Wales 1 Finsbury Roa	nd N22 8PA			
Proposal:	The original awning supplier has each 50 cm wider than originally	gone out of		taller h	as suggested similar, but
Application No:	HGY/2021/1207	Officer:	Matthew Gunning		
Decision:	GTD		Decision	Date:	07/05/2021
Location:	43 Finsbury Road N22 8PA				
Proposal:	Non material amendment to plan signage to the front elevation and the sound pressure level of a hea room).	I the introdu	ction of an air source heat	t pump	externally (subject to the
PNE Applica	tions Decided: 1				
Application No:	HGY/2021/1012	Officer:	Laina Levassor		
Decision:	PN REFUSED		Decision	Date:	21/05/2021
Location:	107A Bounds Green Road N22	2 8DF			
Proposal:	Erection of a single storey extens for which the maximum height wo				
RES Applica	tions Decided: 4				
Application No:	HGY/2021/0556	Officer:	Roland Sheldon		
Decision:	GTD		Decision	Date:	04/05/2021
Location:	Mohr Court Nightingale Road	N22 8PX			
Proposal:	Approval of details pursuant to co permission HGY/2019/1263.	ondition 6 (N	lethod of Construction Sta	itemer	t) attached to planning
Application No:	HGY/2021/0602	Officer:	Laurence Ackrill		
Decision:	GTD		Decision	Date:	07/04/2021
Location:	Land rear of 50-52 Queens Roa	d N11 2QU			
Proposal:	Approval of details pursuant to co to planning permission HGY/2020		Materials) & 4 (Construction	on Mai	nagement Plan) attached
	HGY/2021/0870	Officer:	Roland Sheldon		
Application No:	OTD		Decision	Date:	17/05/2021
Application No: Decision:	GTD				
••	GTD Mohr Court Nightingale Road 1	N22 8PX			
Decision:		condition 4 rection of ro	of extension to both block		
Decision: Location:	Mohr Court Nightingale Road N Approval of details reserved by a permission HGY/2019/1263 for e	condition 4 rection of ro contained fla	of extension to both block		
Decision: Location: Proposal:	Mohr Court Nightingale Road N Approval of details reserved by a permission HGY/2019/1263 for e Court to create 5 self-contained o	condition 4 rection of ro contained fla	of extension to both block ts.	s A an	
Decision: Location: Proposal: Application No:	Mohr Court Nightingale Road N Approval of details reserved by a permission HGY/2019/1263 for e Court to create 5 self-contained o HGY/2021/0871	condition 4 rection of ro contained fla Officer:	of extension to both block ts. Roland Sheldon	s A an	d B o A and B of Mohr

TEL Applications Decided: 1

		Page	e 185	
London Borough of H List of applications do	Haringey ecided under delegated powers between	05/04/2	2021 and 21/05/2021	Page 7 of 55
Application No:	HGY/2021/0577	Officer:	Kwaku Bossman-Gyamera	
Decision:	PN REFUSED		Decision Date:	08/04/2021
Location:	Area of grass located opposite the	e Ambulan	ce Station Bounds Green Road	N22 8DF
Proposal:	Proposed 5G Telecoms Installation with ancillary works to be located of ambulance station, Haringey. (Pri Prior notification: Development by	on a grasse ior notificat	ed area off Bounds Green Road/ ion: Development by telecoms o	Trinity Road, opposite the
			sporators	
WARD: Bruce C	s Decided for Ward: 17 Grove			
CLDE Applicat	tions Decided: 1			
Application No:	HGY/2021/0843	Officer:	Mercy Oruwari	
Decision:	GTD		Decision Date:	30/04/2021
Location:	28 Fairbourne Road N17 6TP			
Proposal:	Certificate of lawfulness for the ex	isting rear	dormer and roof extension.	
CLUP Applicat	tions Decided: 4			
Application No:	HGY/2021/1014	Officer:	Emily Whittredge	
Decision:	PERM DEV	Chicon	Decision Date:	09/04/2021
Location:	47 Arnold Road N15 4JF			
Proposal:	Change of use from C3, dwelling h	house to C	3(b), supported living for 6 peopl	e
Application No:	HGY/2021/1080	Officer:	Emily Whittredge	
Decision:	PERM DEV		Decision Date:	20/04/2021
Location:	3 Napier Road N17 6XX			
Proposal:	Erection of rear outrigger extensio	n.		
Application No:	HGY/2021/1089	Officer:	Mercy Oruwari	
Decision:	PERM DEV		Decision Date:	18/05/2021
Location:	129 Greyhound Road N17 6XR			
Proposal:	Certificate of lawfulness for the for front rooflights and 1 rear rooflight			luding the insertion of 2
Application No:	HGY/2021/1235	Officer:	Emily Whittredge	
Decision:	PERM DEV		Decision Date:	05/05/2021
Location:	57 St Margarets Road N17 6TY	/		
Proposal:	Certificate of lawfulness for the ere roof lights.	ection of re	ar dormer and outrigger extension	on with installation of front
FUL Applicat	tions Decided: 5			
Application No:	HGY/2021/0569	Officer:	Kwaku Bossman-Gyamera	
Decision:	GTD		Decision Date:	06/04/2021
Location:	Flat 2 104 Napier Road N17 6Y	н		
Proposal:	Loft conversion with rear dormer a	and velux w	indows to front roof pitch.	

₋ondon Borough c _ist of applications	f Haringey decided under delegated powers between	05/04/2	2021 and 21/05/2021	Page 8 of 8
Application No	HGY/2021/0721	Officar	Laina Levassor	
Decision:	GTD	Officer.		4/2021
_ocation:	126 Higham Road N17 6NR		Decision Date. 07/04	+/2021
Proposal:	Erection of single storey rear e			
·	с ,			
Application No		Officer:	Sarah Madondo	
Decision:	GTD		Decision Date: 26/04	4/2021
_ocation:	Flat A 96 Napier Road N17 6	YH		
Proposal:	Loft conversion and redesign ir	nternal layout a	and all associated works.	
Application No	HGY/2021/0894	Officer:	Kwaku Bossman-Gyamera	
Decision:	GTD		Decision Date: 12/0	5/2021
_ocation:	51 Moorefield Road N17 6P	U		
Proposal:			flat (as per planning permission 2020/2 and associated rear terrace to provide f	
Application No	HGY/2021/1032	Officer:	Sarah Madondo	
Decision:	GTD		Decision Date: 18/0	5/2021
_ocation:	15 Arnold Road N15 4JF			
Proposal:	Demolition of existing conserva	atory and erect	ion of single storey side/rear extension	
BC Applic	ations Decided: 1			
Application No		Officer:	Aikaterini Koukouthaki	
Decision:	GTD		Decision Date: 23/04	4/2021
_ocation:	Old School Court Drapers Ro	ad N176IY		
Proposal:	Listed Building Consent for rep areas, replacement / upgrade c	lacement roof of door entry sy	windows, replacement storage heaters ystem, replacement light fittings to com at 25, timber repairs to roof dormers, a	munal areas,
NE Applic	ations Decided: 1			
Application No	HGY/2021/0743	Officer:	Laina Levassor	
Decision:	PN REFUSED		Decision Date: 07/04	4/2021
_ocation:	42 Downhills Avenue N17 6L	_G		
⊃roposal:			ends beyond the rear wall of the origination for which the height of the eaves would	
ES Applic	ations Decided: 3			
Application No	HGY/2021/0343	Officer:	Tobias Finlayson	
	GTD		Decision Date: 21/04	4/2021
Decision:				
Decision: _ocation:	5 Bruce Grove N17 6RA			

		Page	e 187	
London Borough of H List of applications de	laringey ecided under delegated powers between	05/04/	2021 and 21/05/2021	Page 9 of 5
Application No:	HGY/2021/0655	Officer:	Kwaku Bossman-Gyamera	
Decision:	GTD		Decision Date:	21/04/2021
Location:	60 Greyhound Road N17 6XW			
Proposal:	Approval of details pursuant to co (Secure and covered cycle parkin	,	алан айтай айта	e ,
Application No:	HGY/2021/0706	Officer:	Sarah Madondo	
Decision:	GTD		Decision Date:	13/04/2021
Location:	1-3 Devonshire Chambers 573	ligh Road	N17 6SB	
Proposal:	Approval of details reserved by a HGY/2018/1005	condition 2	(secure and covered cycle park	ing) attached to
otal Application	s Decided for Ward: 15			
WARD: Crouch	End			
LDE Applicat	ions Decided: 2			
Application No:	HGY/2021/0977	Officer:	Laurence Ackrill	
Decision:	GTD		Decision Date:	08/04/2021
Location:	Flat B 4 Dashwood Road N8 9A	D		
Proposal:	Certificate of lawfulness for the re		xisting second floor rear terrace	area.
Application No:	HGY/2021/1238	Officer:	Laurence Ackrill	
Decision:	GTD		Decision Date:	12/05/2021
Location:	Avenue Heights 5-7 Avenue Roa	ad N6 5DS		
Proposal:	Certificate of lawfulness to confirm commenced.	n that the w	rorks as part of application refere	ence HGY/2020/2047 hav
CLUP Applicat	ions Decided: 2			
Application No:	HGY/2021/0862	Officer:	Laina Levassor	
Decision:	PERM DEV		Decision Date:	16/04/2021
Location:	1 Cecile Park N8 9AX			
Proposal:	Certificate of Lawfulness for proper parapets, the flashings, the coping glass roof light and replacement o	gs, the insu	lation and waterproofing, flat roc	
Application No:	HGY/2021/1201	Officer:	Gareth Prosser	
Decision:	PERM DEV		Decision Date:	30/04/2021
Location:	107 Ferme Park Road N8 9SA			
Proposal:	Certificate of lawfulness for a rear	dormer wi	ndow and front roof lights.	
UL Applicat	ions Decided: 14			
Application No:	HGY/2020/2997	Officer:	Laurence Ackrill	
Decision:	GTD		Decision Date:	23/04/2021
Location:	33-35 Crouch End Hill N8 8DH			
Proposal:	Change of use of existing upper fl dwellings, with improvements to p			ey extension to create 9nd

	F	Page 1	38	
London Borough of H List of applications d	Haringey ecided under delegated powers between	05/04/2	2021 and 21/05/2021	Page 10 of 55
Application No:	HGY/2021/0583	Officer:	Tania Skelli	
Decision:	GTD		Decision Date:	07/05/2021
Location:	9 Gladwell Road N8 9AA			
Proposal:	Extension by excavation to existin	g basemer	t with lightwell in association wi	th existing ground floor flat.
Application No:	HGY/2021/0627	Officer:	Tania Skelli	
Decision:	GTD		Decision Date:	08/04/2021
Location:	28 Stanhope Road N6 5NG			
Proposal:	Modification of the front dormer ro	of pitch.		
Application No:	HGY/2021/0635	Officer:	Tania Skelli	
Decision:	GTD		Decision Date:	19/04/2021
Location:	6 Bedford Road N8 8HL			
Proposal:	Formation of dormer window to re rear single storey infill extension.	ar roofslop	e, insertion of rooflights to front	roofslopes and erection of
Application No:	HGY/2021/0663	Officer:	Laurence Ackrill	
Decision:	GTD		Decision Date:	09/04/2021
Location:	27 Birchington Road N8 8HR			
Proposal:	Installation of photovoltaic panels	to an existi	ng roof.	
Application No:	HGY/2021/0664	Officer:	Laurence Ackrill	
Decision:	REF		Decision Date:	21/04/2021
Location:	Ground Floor Flat 18 Drylands R	oad N8 9F	IN	
Proposal:	Conversion of existing ground floo	or and base	ment flat into two self contained	flats
Application No:	HGY/2021/0746	Officer:	Tania Skelli	
Decision:	GTD		Decision Date:	23/04/2021
Location:	16 Burlington Road N10 1NJ			
Proposal:	Conversion of 2 x 1 bedroom flats	back into a	single-dwelling-house	
Application No:	HGY/2021/0762	Officer:	Conor Guilfoyle	
Decision:	GTD		Decision Date:	04/05/2021
Location:	11 Edison Road N8 8AE			
Proposal:	Erection of single storey ground flo Formation of rear roof dormer exte			
Application No:	HGY/2021/0774	Officer:	Laurence Ackrill	
Decision:	GTD		Decision Date:	23/04/2021
Location:	Flat 2 60 Coolhurst Road N8 8E	U		
Proposal:	Creation of new first floor rear balo fenestration	cony and e	ternal staircase and associated	l alterations to the rear
Application No:	HGY/2021/0796	Officer:	Roland Sheldon	
Decision:	GTD		Decision Date:	23/04/2021
Location:	63 Weston Park N8 9SY			
Proposal:	Erection of single storey ground flo	oor rear inf	Il extension, erection of extension	on to existing rear garage.

	laringey	Page		Page 11 of 5
List of applications d	ecided under delegated powers between	05/04/2	2021 and 21/05/2021	
Application No:	HGY/2021/0915	Officer:	Conor Guilfoyle	
Decision:	GTD		Decision Date:	05/05/2021
Location:	Flat 1 8 Coolhurst Road N8 8	EL		
Proposal:	Replacement of existing GRP ar extension with glass roof; Assoc			
Application No:	HGY/2021/0947	Officer:	Roland Sheldon	
Decision:	GTD		Decision Date:	20/05/2021
Location:	141 Ferme Park Road N8 9S	G		
Proposal:	Alterations to rear elevation inclu alterations to existing fenestration lights into existing rear roof slope	on with install	ation of uPVC Sash windows, ir	
Application No:	HGY/2021/1004	Officer:	Tania Skelli	
Decision:	GTD		Decision Date:	20/05/2021
Location:	8 Haslemere Road N8 9QX			
Proposal:	Erection of double storey rear ex of roof terrace at second floor le		place existing single storey rea	r extension and formation
Application No:	HGY/2021/1077	Officer:	Samuel Uff	
Decision:	GTD		Decision Date:	18/05/2021
Location:	107 Ferme Park Road N8 9S/	A		
Proposal:	Single storey rear extension			
ION Applicat	ions Decided: 2			
Application No:	HGY/2021/0680	Officer:	Laurence Ackrill	
Application No: Decision:	HGY/2021/0680 GTD	Officer:	Laurence Ackrill Decision Date:	13/04/2021
••			Decision Date:	13/04/2021
Decision:	GTD	Park Road N	Decision Date: 8 9BP f planning permission HGY/2019	
Decision: Location:	GTD Ground Floor Flat 185 Ferme F Non-material amendment follow	Park Road N ing a grant of the rear / side	Decision Date: 8 9BP f planning permission HGY/2019	
Decision: Location: Proposal:	GTD Ground Floor Flat 185 Ferme F Non-material amendment follow to the pitch of the glass roof on t	Park Road N ing a grant of the rear / side	Decision Date: 8 9BP f planning permission HGY/201 e extension.	9/2529 involving alterations
Decision: Location: Proposal: Application No:	GTD Ground Floor Flat 185 Ferme F Non-material amendment follow to the pitch of the glass roof on t HGY/2021/0984	Park Road N ing a grant of he rear / side Officer:	Decision Date: 8 9BP f planning permission HGY/201 e extension. Conor Guilfoyle	9/2529 involving alterations
Decision: Location: Proposal: Application No: Decision: Location:	GTD Ground Floor Flat 185 Ferme F Non-material amendment follow to the pitch of the glass roof on t HGY/2021/0984 GTD	Park Road N ing a grant of he rear / side Officer: nning permise	Decision Date: 8 9BP f planning permission HGY/201 e extension. Conor Guilfoyle Decision Date: sion reference HGY/2020/0596	9/2529 involving alterations 07/04/2021 for; alterations to the
Decision: Location: Proposal: Application No: Decision: Location: Proposal:	GTD Ground Floor Flat 185 Ferme F Non-material amendment follow to the pitch of the glass roof on t HGY/2021/0984 GTD 57 Crouch Hall Road N8 8HD Non material amendment to plan fenestration, eaves level, and ch	Park Road N ing a grant of he rear / side Officer: nning permise	Decision Date: 8 9BP f planning permission HGY/201 e extension. Conor Guilfoyle Decision Date: sion reference HGY/2020/0596	9/2529 involving alterations 07/04/2021 for; alterations to the
Decision: Location: Proposal: Application No: Decision: Location: Proposal:	GTD Ground Floor Flat 185 Ferme F Non-material amendment follow to the pitch of the glass roof on t HGY/2021/0984 GTD 57 Crouch Hall Road N8 8HD Non material amendment to plan fenestration, eaves level, and ch heat transfer and A/C.	Park Road N ing a grant of the rear / side Officer: noting permise nange of roof	Decision Date: 8 9BP f planning permission HGY/201 extension. Conor Guilfoyle Decision Date: sion reference HGY/2020/0596	9/2529 involving alterations 07/04/2021 for; alterations to the
Decision: Location: Proposal: Application No: Decision: Location: Proposal:	GTD Ground Floor Flat 185 Ferme F Non-material amendment follow to the pitch of the glass roof on t HGY/2021/0984 GTD 57 Crouch Hall Road N8 8HD Non material amendment to plan fenestration, eaves level, and ch heat transfer and A/C.	Park Road N ing a grant of the rear / side Officer: noting permise nange of roof	Decision Date: 8 9BP f planning permission HGY/201 e extension. Conor Guilfoyle Decision Date: sion reference HGY/2020/0596 from lean-to to hipped and inclu	9/2529 involving alterations 07/04/2021 for; alterations to the usion of condenser unit for
Decision: Location: Proposal: Application No: Decision: Location: Proposal: RES Application No:	GTD Ground Floor Flat 185 Ferme F Non-material amendment follow to the pitch of the glass roof on t HGY/2021/0984 GTD 57 Crouch Hall Road N8 8HD Non material amendment to plar fenestration, eaves level, and ch heat transfer and A/C. ions Decided: 2 HGY/2021/1203	Park Road N ing a grant of the rear / side Officer: nange of roof Officer:	Decision Date: 8 9BP f planning permission HGY/2019 e extension. Conor Guilfoyle Decision Date: sion reference HGY/2020/0596 from lean-to to hipped and inclu	9/2529 involving alterations 07/04/2021 for; alterations to the usion of condenser unit for
Decision: Location: Proposal: Application No: Decision: Location: Proposal: RES Application Application No: Decision:	GTD Ground Floor Flat 185 Ferme F Non-material amendment follow to the pitch of the glass roof on t HGY/2021/0984 GTD 57 Crouch Hall Road N8 8HD Non material amendment to plan fenestration, eaves level, and ch heat transfer and A/C. ions Decided: 2 HGY/2021/1203 GTD	Park Road N ing a grant of the rear / side Officer: nning permise ange of roof Officer:	Decision Date: 8 9BP f planning permission HGY/2019 e extension. Conor Guilfoyle Decision Date: sion reference HGY/2020/0596 from lean-to to hipped and inclu Laurence Ackrill Decision Date:	9/2529 involving alterations 07/04/2021 for; alterations to the usion of condenser unit for 04/05/2021
Decision: Location: Proposal: Application No: Decision: Location: Proposal: RES Applicat Application No: Decision: Location:	GTD Ground Floor Flat 185 Ferme F Non-material amendment follow to the pitch of the glass roof on t HGY/2021/0984 GTD 57 Crouch Hall Road N8 8HD Non material amendment to plar fenestration, eaves level, and ch heat transfer and A/C. ions Decided: 2 HGY/2021/1203 GTD Alyn Court Crescent Road N8 Approval of details pursuant to c	Park Road N ing a grant of the rear / side Officer: nning permise ange of roof Officer: 88AN condition 5 (S	Decision Date: 8 9BP f planning permission HGY/2019 e extension. Conor Guilfoyle Decision Date: sion reference HGY/2020/0596 from lean-to to hipped and inclu Laurence Ackrill Decision Date:	9/2529 involving alterations 07/04/2021 for; alterations to the usion of condenser unit for 04/05/2021
Decision: Location: Proposal: Application No: Decision: Location: Proposal: RES Applicat Application No: Decision: Location: Proposal:	GTD Ground Floor Flat 185 Ferme F Non-material amendment follow to the pitch of the glass roof on t HGY/2021/0984 GTD 57 Crouch Hall Road N8 8HD Non material amendment to plar fenestration, eaves level, and ch heat transfer and A/C. ions Decided: 2 HGY/2021/1203 GTD Alyn Court Crescent Road N8 Approval of details pursuant to c HGY/2016/0569.	Park Road N ing a grant of the rear / side Officer: nning permise ange of roof Officer: 88AN condition 5 (S	Decision Date: 8 9BP f planning permission HGY/2019 e extension. Conor Guilfoyle Decision Date: sion reference HGY/2020/0596 from lean-to to hipped and inclu Laurence Ackrill Decision Date: atellite Antenna) attached to pla	9/2529 involving alterations 07/04/2021 for; alterations to the usion of condenser unit for 04/05/2021 anning permission
Decision: Location: Proposal: Application No: Decision: Location: Proposal: RES Applicat Application No: Decision: Location: Proposal: Application No:	GTD Ground Floor Flat 185 Ferme F Non-material amendment follow to the pitch of the glass roof on the HGY/2021/0984 GTD 57 Crouch Hall Road N8 8HD Non material amendment to plan fenestration, eaves level, and ch heat transfer and A/C. ions Decided: 2 HGY/2021/1203 GTD Alyn Court Crescent Road N8 Approval of details pursuant to of HGY/2016/0569. HGY/2021/1206	Park Road N ing a grant of the rear / side Officer: onning permise nange of roof Officer: 88AN condition 5 (S Officer:	Decision Date: 8 9BP f planning permission HGY/2019 e extension. Conor Guilfoyle Decision Date: sion reference HGY/2020/0596 from lean-to to hipped and inclu Laurence Ackrill Decision Date: atellite Antenna) attached to pla Laurence Ackrill Decision Date:	9/2529 involving alterations 07/04/2021 for; alterations to the usion of condenser unit for 04/05/2021 anning permission

TEL Applications Decided: 1

London Borough of H	laringev	Page 19	90 Page 1	2 of 5
-	ecided under delegated powers between	05/04/2	/2021 and 21/05/2021	2 01 0
Application No:	HGY/2021/0740	Officer:	Kwaku Bossman-Gyamera	
Decision:	PN REFUSED		Decision Date: 28/04/2021	
Location:	To side of 61 Park Road N8 8JI	N		
Proposal:		black RAL-9	3HG street pole c/w wrap-around cabinet and associat 9005) located on an area of existing asphalt footpath o ent by telecoms operators	
FPO Applicat	tions Decided: 4			
Application No:	HGY/2021/0608	Officer:	Janey Zhao	
Decision:	GTD		Decision Date: 23/04/2021	
Location:	Flat B 38 Stanhope Road N6 5	NG		
Proposal:		f 3m, with a	3m to west leaving a crown of 3m, and 2m crown redu a top height reduction of around 3m to leave a top heig	
	T9 (on Tree Protection Order): Tr galissoniere	ee has natu	urally fallen, to replace with magnolia grandiflora	
	(Works to T2 is considered under	S211 Notic	ce please see ref. CON/2021/0231 for more information	n)
Application No:	HGY/2021/0636	Officer:	Janey Zhao	
Decision:	GTD		Decision Date: 19/04/2021	
Location:	10 Christchurch Road N8 9QL			
Proposal:	Works to trees protected by a TP	0:		
	Christchurch Road, by 2.5 - 3.5 n pruning points London Plane (T4) Reduce three	netres, to re large limbs	ndon Plane where it extends over property / garden at educe spread of canopy into the garden, again to suital s from canopy from London Plane where it extends over by 2 - 3 metres, to reduce spread of canopy into the ga	ble er
Application No:	HGY/2021/0709	Officer:	Janey Zhao	
Decision:	GTD		Decision Date: 04/05/2021	
Location:	Kingsmead Court 17 Avenue Ro	ad N6 5DL	U	
Proposal:	Works to trees protected by a TP epicormic basal growth 2-3m Rea		nes Reduce back to previous pruning points, remove going general maintenance.	
Application No:	HGY/2021/0917	Officer:	Janey Zhao	
Decision:	GTD		Decision Date: 20/05/2021	
Location:	82 Priory Gardens N6 5QS			
Proposal:	garden- crown reduction of appro	ximately 3 r	T2- approximately 25m high- Two Sycamore trees in from metres on all aspects of trees, removal of dead branch aintain the trees at a suitable size for their location whil	ies.
Fotal Application	s Decided for Ward: 27			
WARD: Fortis C				
LUP Applicat	tions Decided: 7			
Application No:	HGY/2021/0521	Officer:	Matthew Gunning	
Decision:	PERM REQ		Decision Date: 08/04/2021	

Location: 17 Osier Crescent N10 1QQ

Proposal: Certificate of lawfulness (proposed use) for construction of porch, to bring in line with the front of the house.

London Borough of H	laringey		e 191		Page 13 of 5
List of applications de	ecided under delegated powers between	05/04/2	2021 and 21/05/20	021	
Application No:	HGY/2021/0701	Officer:	Samuel Uff		
Decision:	PERM DEV			Decision Date:	19/04/2021
Location:	17 Osier Crescent N10 1QQ				
Proposal:	Certificate of lawfulness for propo	sed rear do	ormer roof exte	nsion and front ro	oflights.
Application No:	HGY/2021/0760	Officer:	Valerie Okeiy	/i	
Decision:	PERM DEV			Decision Date:	14/04/2021
Location:	40 Lauradale Road N2 9LU				
Proposal:	Certificate of lawfulness for proportion proportion of the front.	sed loft cor	version includi	ing a dormer exte	nsion to the rear and one
Application No:	HGY/2021/0761	Officer:	Valerie Okeiy	и	
Decision:	PERM DEV			Decision Date:	14/04/2021
Location:	23 Leaside Avenue N10 3BT				
Proposal:	Certificate of lawfulness for a pro rear of garden.	oosed singl	e story timber (garden room on sl	hallow concrete piles at
Application No:	HGY/2021/0924	Officer:	Laina Levass	sor	
Decision:	PERM DEV			Decision Date:	21/04/2021
Location:	50B Creighton Avenue N10 1N	т			
Proposal:	Certificate of Lawfulness for prop	osed single	storey rear ext	tension.	
Application No:	HGY/2021/0978	Officer:	Laina Levass	sor	
Decision:	PERM DEV			Decision Date:	07/04/2021
Location:	67 Steeds Road N10 1JB				
Proposal:	Certificate of Lawfulness for prop	osed single	storey rear ex	tension	
Application No:	HGY/2021/1130	Officer:	Samuel Uff		
Decision:	PERM DEV			Decision Date:	21/04/2021
Location:	80 Steeds Road N10 1JD				
Proposal:	Certificate of lawfulness for propo	sed front ra	imp and handra	ail and single stor	ey rear extension.
UL Applicat	ions Decided: 14				
Application No:	HGY/2021/0423	Officer:	Roland Sheld	don	
Decision:	GTD			Decision Date:	06/04/2021
Location:	1 The Terrace Lauradale Road	N2 9LX			
Proposal:	Erection of single storey ground f materials.	oor rear ex	tension, alterat	tions to front and r	ear fenestration and
Application No:	HGY/2021/0542	Officer:	Samuel Uff		
Decision:	GTD			Decision Date:	14/04/2021
Location:	30 Queens Avenue N10 3NR				
Proposal:	Single storey rear extension; furth alteration to second floor side wir alteration of all windows to double	dow and fir			

	F	Page 1	92	
London Borough of H List of applications do	laringey ecided under delegated powers between	05/04/	2021 and 21/05/2021	Page 14 of 55
Application No:	HGY/2021/0594	Officer:	Matthew Gunning	
Decision:	GTD		Decision Date:	29/04/2021
Location:	9 Collingwood Avenue N10 3EF	ł		
Proposal:	Timber framed summerhouse prop PLANS).	oosed for t	ne the south west corner of the r	ear garden (AMENDED
Application No:	HGY/2021/0697	Officer:	Roland Sheldon	
Decision:	GTD		Decision Date:	16/04/2021
Location:	11 Marriott Road N10 1JJ			
Proposal:	Erection of first floor rear extensio	n.		
Application No:	HGY/2021/0705	Officer:	Roland Sheldon	
Decision:	GTD		Decision Date:	13/04/2021
Location:	Flat A 36 Colney Hatch Lane N1	0 1DU		
Proposal:	Demolition of existing single store extension.	y rear proje	ection, erection of replacement s	ingle storey rear
Application No:	HGY/2021/0780	Officer:	Roland Sheldon	
Decision:	GTD		Decision Date:	20/04/2021
Location:	17 Midhurst Avenue N10 3EP			
Proposal:	Single storey rear extension, inser conditioning equipment into existir			and the insertion of air
Application No:	HGY/2021/0842	Officer:	Mercy Oruwari	
Decision:	GTD		Decision Date:	05/05/2021
Location:	193 Creighton Avenue N2 9BN			
Proposal:	Erection of single storey side and	rear extens	sion with a part first floor side ex	tension.
Application No:	HGY/2021/0877	Officer:	Tania Skelli	
Decision:	GTD		Decision Date:	05/05/2021
Location:	7 Twyford Avenue N2 9NU			
Proposal:	Erection of a single storey rear an rear and side roof dormers	d rear-side	extension with three side windo	ws. Loft conversion with
Application No:	HGY/2021/0882	Officer:	Conor Guilfoyle	
Decision:	GTD		Decision Date:	13/05/2021
Location:	72 Creighton Avenue N10 1NT			
Proposal:	Formation of front boundary treatment incorporating alterations to existing area.			
Application No:	HGY/2021/0898	Officer:	Roland Sheldon	
Decision:	GTD		Decision Date:	17/05/2021
Location:	74 Twyford Avenue N2 9NN			
Proposal:	Erection of side and rear dormer, i storey side and rear extension, inc			
Application No:	HGY/2021/0905	Officer:	Valerie Okeiyi	
Decision:	GTD		Decision Date:	05/05/2021
Location:	40 Lauradale Road N2 9LU			
Proposal:	Rear single storey extension to se structure.	mi-detache	ed house. Removal of existing si	ngle storey rear lean-to

London Borough of H List of applications de	aringey cided under delegated powers between	05/04/2	2021 and 21/05/2021	Page 15 of 5
Application No:	HGY/2021/0926	Officer:	Samuel Uff	
Decision:	GTD		Decision Date:	18/05/2021
Location:	17 Southern Road N2 9LH			
Proposal:	Side and rear dormer roof extensi demolition of existing garage) and windows			
Application No:	HGY/2021/0987	Officer:	Laurence Ackrill	
Decision:	GTD		Decision Date:	12/05/2021
Location:	22 Tetherdown N10 1NB			
Proposal:	Construction of a ground floor rea	r extension		
Application No:	HGY/2021/0999	Officer:	Laurence Ackrill	
Decision:	GTD		Decision Date:	12/05/2021
Location:	84 Twyford Avenue N2 9NN			
Proposal:	Construction of a first floor rear ex	tension.		
CD Applicat	ions Decided: 1			
Application No:	HGY/2020/2216	Officer:	Mercy Oruwari	
Decision:	GTD		Decision Date:	14/04/2021
Location:	9 Queens Avenue N10 3PE			
Proposal:	Installation of front elevation doub glazed windows with UPVC frame		rindows with timber frames and i	rear elevation double
ON Applicat	ions Decided: 1			
Application No:	HGY/2021/1300	Officer:	Laurence Ackrill	
Decision:	GTD		Decision Date:	13/05/2021
Location:	Flat 1 29 Kings Avenue N10 1P	Ą		
Proposal:	Non-material amendment followin installation new side window repla)/1487 involving
NC Applicat	ions Decided: 1			
Application No:	HGY/2021/0949	Officer:	Roland Sheldon	
Decision:	PN REFUSED		Decision Date:	13/05/2021
Location:	St Matthews Court 7b Coppetts	Road N10	1NW	
Proposal:	Prior approval for the construction St Matthews Court under Part 20, Development) Order 2015 (amen	Class A of		
	ions Decided: 1			
Application No:	HGY/2021/1066	Officer:	Laurence Ackrill	
Decision:	GTD		Decision Date:	13/05/2021
Location:	143 Coppetts Road N10 1JP			
Proposal:	Approval of details pursuant to co permission HGY/2020/0039	ndition 8 (C	Construction Management Plan)	attached to planning
PO Applicat	ions Decided: 3			

	F	Page 1	94		
London Borough of Haringey List of applications decided under delegated powers between 05/04/2021 and 21/05/2021					Page 16 of 55
Application No:	HGY/2021/0698	Officer:	Janey Zhao		
Decision:	GTD			Decision Date:	19/04/2021
Location:	1 Beech Drive N2 9NX				
Proposal:	Oak (T1) Remove lower two main of tree.	branches	because of exc	essive shading ar	nd unbalanced proportion
Application No:	HGY/2021/0787	Officer:	Janey Zhao		
Decision:	GTD			Decision Date:	04/05/2021
Location:	36 Lauradale Road N2 9LU				
Proposal:	Works to tree protected by a TPO by 1.8-2.2m	: 1 x Ash -	There is decay	in the main union	Reduce the main stems
Application No:	HGY/2021/0887	Officer:	Janey Zhao		
Decision:	GTD			Decision Date:	18/05/2021
Location:	51 Pages Hill N10 1EH				
Proposal:	T1, T2 Oak lift off garage roofs by	2m, remov	ve deadwood		

Total Applications Decided for Ward: 28

WARD: Harringay

ADV Applicat	ions Decided: 3		
Application No:	HGY/2021/0868	Officer:	Roland Sheldon
Decision:	GTD		Decision Date: 29/04/2021
Location:	435 Green Lanes N4 1HA		
Proposal:	Proposed new inset shopfront, retra	actable fro	ront canopy and see through shutter.
Application No:	HGY/2021/0869	Officer:	Roland Sheldon
Decision:	GTD		Decision Date: 11/05/2021
Location:	435 Green Lanes N4 1HA		
Proposal:	Erection of projecting hanging sign		
Application No:	HGY/2021/0948	Officer:	Roland Sheldon
Decision:	GTD		Decision Date: 04/05/2021
Location:	Roj Cafe Ducketts Common Gree	n Lanes I	N8 0EP
Proposal:	Erection of internally illuminated sig	gnage abo	ove flat roof of café.
CLUP Applicat	ions Decided: 3		
Application No:	HGY/2021/0988	Officer:	Roland Sheldon
Decision:	PERM DEV		Decision Date: 07/04/2021
Location:	86 Effingham Road N8 0AD		
Proposal:	Certificate of lawfulness for proposition for proposition of the second	ed rear do	ormer and linked box roof extension, installation of 2 front
Application No:	HGY/2021/1290	Officer:	Samuel Uff
Decision:	PERM DEV		Decision Date: 11/05/2021
Location:	117 Wightman Road N4 1RJ		
Proposal:	Certificate of lawfulness for propos	ed roof ex	xtensions

London Borough of L	laringev	Page	e 195		Dogo 17 of F
London Borough of F List of applications do	ecided under delegated powers between	05/04/	2021 and 21/05/20)21	Page 17 of 5
Application No:	HGY/2021/1325	Officer:	Neil McClella	n	
Decision:	PERM DEV			Decision Date:	14/05/2021
Location:	48 Umfreville Road N4 1SB				
Proposal:	Certificate of lawfulness for the property's rear fenestration, in the enlargement of the existing ro	stallation o	f a new roofligh	nt in the existing re	
UL Applicat	tions Decided: 10				
Application No:	HGY/2021/0585	Officer:	Tania Skelli		
Decision:	GTD			Decision Date:	06/04/2021
Location:	28 Pemberton Road N4 1AZ				
Proposal:	Erection of single storey rear exte	nsion to gro	ound floor flat.		
Application No:	HGY/2021/0617	Officer:	Samuel Uff		
Decision:	GTD			Decision Date:	12/04/2021
Location:	Lower Flat 33 Burgoyne Road N	I4 1AA			
Proposal:	Single storey rear outbuilding				
Application No:	HGY/2021/0630	Officer:	Samuel Uff		
Decision:	GTD			Decision Date:	16/04/2021
Location:	83 Pemberton Road N4 1AY				
Proposal:	Single storey infill to rear extensio	n.			
Application No:	HGY/2021/0724	Officer:	Roland Sheld	lon	
Decision:	REF			Decision Date:	14/04/2021
Location:	First And Second Floor Offices 23	3 Turnpike	Lane N8 0EP		
Proposal:	Erection of mansard roof extensio chimney.	n to increa	se floorspace o	of second floor flat	, including removal of
Application No:	HGY/2021/0758	Officer:	Laurence Acl	krill	
Decision:	GTD			Decision Date:	13/04/2021
Location:	106 Hewitt Road N8 0BN				
Proposal:	Construction of a single storey sid rooflights and front turret extensio		extensions. Lo	ft conversion invo	lving rear dormer, front
Application No:	HGY/2021/0817	Officer:	Fatema Begu	ım	
Decision:	GTD			Decision Date:	11/05/2021
Location:	59 Seymour Road N8 0BJ				
Proposal:	Erection of a ground floor side infi	ll extensior	1		
Application No:	HGY/2021/0837	Officer:	Roland Sheld	lon	
Decision:	GTD			Decision Date:	13/05/2021
Location:	Storage yard to the rear of 137 T	urnpike La	ne N8 0DU		
Proposal:	Redevelopment of existing rear st			w single storev sto	orage unit (B8 Use).

London Borough of		Page 19	96	Page 18 of 5
-	decided under delegated powers between	05/04/2	2021 and 21/05/2021	
Application No:	HGY/2021/0866	Officer:	Conor Guilfoyle	
Decision:	GTD		Decision Date:	14/05/2021
Location:	44 Endymion Road N4 1EQ			
Proposal:	Erection of single storey rear exte floor access door.	nsion and r	emoval of rear garden access s	steps and upper ground
Application No:	HGY/2021/0976	Officer:	Roland Sheldon	
Decision:	GTD		Decision Date:	17/05/2021
Location:	Top Floor Flat 80 Cavendish Roa	ad N4 1RS		
Proposal:	Retention of roof terrace, propose	d installatio	on of railings and side boundary	privacy screens.
Application No:	HGY/2021/0986	Officer:	Laurence Ackrill	
Decision:	GTD		Decision Date:	06/05/2021
Location:	37 Mattison Road N4 1BG			
Proposal:	Loft conversion with rear dormer v	vith roof ter	race and rooflights.	
.CD Applica	tions Decided: 1			
Application No:	HGY/2021/0798	Officer:	Tania Skelli	
Decision:	GTD		Decision Date:	30/04/2021
Location:	Burgoyne Road Clinic 58 Burgoy	ne Road N	14 1AE	
Proposal:	Change the use of existing health	clinic (Use	Class D1) to Homeless Suppor	rted Housing (Sui Generis)
ION Applica	tions Decided: 1			
Application No:	HGY/2021/0983	Officer:	Conor Guilfoyle	
Decision:	GTD		Decision Date:	07/04/2021
Location:	Flat 2 56 Lausanne Road N8 0F	IP		
Proposal:	Non material amendment to plann approved roof terrace, to match de			
NE Applica	tions Decided: 1			
Application No:	HGY/2021/1016	Officer:	Laina Levassor	
Decision:	PN NOT REQ		Decision Date:	20/05/2021
Location:	24 Pemberton Road N4 1AZ			
Proposal:	Erection of a single storey extensi for which the maximum height wo			
ES Applica	tions Decided: 1			
Application No:	HGY/2021/0954	Officer:	Roland Sheldon	
Decision:	GTD		Decision Date:	04/05/2021
Location:	Roj Cafe Ducketts Common Gre	en Lanes I	N8 0EP	
Proposal:	Details pursuant to conditions 3 (r waste/recycling storage) and part condition 5 (Secured by Design) c	discharge (details in support of SBD accre	
otal Application	ns Decided for Ward: 20			
WARD: Highga				

London Borough of H	laringev	Page			Page 19 of
-	ecided under delegated powers between	05/04/2	2021 and 21/05/20)21	
Application No:	HGY/2021/0973	Officer:	Laurence Acl	krill	
Decision:	GTD			Decision Date:	13/05/2021
Location:	222 Archway Road N6 5AX				
Proposal:	Certificate of lawfulness for the e office use.	existing use o	of lower ground	l and ground floor	s within the property as B
CLUP Applicat	ions Decided: 2				
Application No:	HGY/2021/0779	Officer:	Conor Guilfoy	/le	
Decision:	PERM DEV			Decision Date:	13/04/2021
Location:	44 Sheldon Avenue N6 4JR				
Proposal:	Certificate of lawfulness for the e formation of a driveway hardstan				nd gates and the
Application No:	HGY/2021/1063	Officer:	Neil McClella	n	
Decision:	PERM DEV			Decision Date:	19/04/2021
Location:	14 Bramalea Close N6 4QD				
Proposal:	Certificate of Lawfulness for the single storey rear extension.	demolition o	f the existing co	onservatory and it	s replacement with a nev
COND Applicat	ions Decided: 2				
Application No:	HGY/2021/0722	Officer:	Laurence Acl	krill	
Decision:	GTD			Decision Date:	07/05/2021
Location:	64 Sheldon Avenue N6 4ND				
Proposal:	Variation of condition 2 (approver alterations to front and rear façad internal alterations.				
Application No:	HGY/2021/1002	Officer:	Laurence Acl	krill	
Decision:	GTD			Decision Date:	11/05/2021
Location:	54 Highgate High Street N6 5	НХ			
Proposal:	Removal of Condition 1 (persona	al permissior	i) attached to p	lanning permissio	n OLD/1969/0383
-UL Applicat	ions Decided: 13				
Application No:	HGY/2021/0513	Officer:	Laurence Acl	krill	
Decision:	REF			Decision Date:	06/04/2021
Location:	Ridgemount Courtenay Avenue	e N6 4LR			
Proposal:	Construction of a side extension	above existi	ng garage.		
Application No:	HGY/2021/0694	Officer:	Tania Skelli		
Decision:	REF			Decision Date:	22/04/2021
Location:	Garage at land to the rear of 41	Langdon Pa	ark Road N6 5	PT	
Proposal:	Demolition of existing single stor dwelling house to provide accom				
Application No:	HGY/2021/0699	Officer:	Conor Guilfoy	/le	
Decision:	GTD			Decision Date:	29/04/2021
Location:	Flat B 228 Archway Road N6 5	5AX			

	F	Page 1	98		
London Borough of H List of applications do	laringey ecided under delegated powers between	05/04/2	2021 and 21/05/20	021	Page 20 of 55
Application No:	HGY/2021/0726	Officer:	Tania Skelli		
Decision:	REF			Decision Date:	30/04/2021
Location:	179 Archway Road N6 5BN				
Proposal:	Conversion of rear of shop and ba main building.	sement to	create to 1 x 1	-Bedroom Flat. Re	emoval of stairs to rear of
Application No:	HGY/2021/0741	Officer:	Roland Sheld	lon	
Decision:	GTD			Decision Date:	27/04/2021
Location:	13 Langdon Park Road N6 5PS	i l			
Proposal:	Demolition of existing ground floor floor rear extension.	rear exter	isions and plint	th and constructio	n of single storey ground
Application No:	HGY/2021/0782	Officer:	Conor Guilfog	yle	
Decision:	GTD			Decision Date:	19/04/2021
Location:	45 Sheldon Avenue N6 4NH				
Proposal:	Replacement of and alterations to additional openings; Replacement	•			5
Application No:	HGY/2021/0830	Officer:	Laurence Acl	krill	
Decision:	GTD			Decision Date:	27/04/2021
Location:	17 Shepherds Close N6 5AG				
Proposal:	Construction of single storey front of a side link between the main bu			insertion of a side	window and the creation
Application No:	HGY/2021/0833	Officer:	Laurence Acl	krill	
Decision:	GTD			Decision Date:	06/05/2021
Location:	81 Cholmeley Crescent N6 5EX	(
Proposal:	Construction of roof extensions in conversion.	cluding infil	l roof extensio	n and rear dormer	to facilitate a loft
Application No:	HGY/2021/0853	Officer:	Tania Skelli		
Decision:	REF			Decision Date:	11/05/2021
Location:	Flat 4 68 Southwood Lane N6 5	DY			
Proposal:	Replace doors with enlarged door	and glazin	g at upper leve	el rear elevation.	
Application No:	HGY/2021/0879	Officer:	Tania Skelli		
Decision:	GTD			Decision Date:	11/05/2021
Location:	77 Hornsey Lane Gardens N6 5	5PA			
Proposal:	Erection of single storey rear exte	nsion (ame	nded description	on).	
Application No:	HGY/2021/0946	Officer:	Samuel Uff		
Decision:	REF			Decision Date:	17/05/2021
Location:	7 Cholmeley Park N6 5ET				
Proposal:	Single storey rear extension, asso installation of a ramp and stepped repositioning of side window and r	access, re	fuse / bike stor	re, new front boun	
Application No:	HGY/2021/1003	Officer:	Tania Skelli		
Decision:	GTD			Decision Date:	13/05/2021
Location:	471 Archway Road N6 4HX				
Proposal:	Conversion of a single dwelling ho formation of roof terrace and creat			flat and 1x3-bed ເ	upper maisonette with

		Page	<u> 199</u>	
London Borough of I List of applications d	Haringey lecided under delegated powers between	05/04/2	2021 and 21/05/2021	Page 21 of 55
Application No:	HGY/2021/1022	Officer:	Kwaku Bossman-Gyamera	
Decision:	GTD		Decision Date:	19/05/2021
Location:	19 Broadlands Road N6 4AE			
Proposal:	Convert existing garage into habi	table space	with alteration of openings.	
LBC Applica	tions Decided: 2			
Application No:	HGY/2021/0623	Officer:	Elisabetta Tonazzi	
Decision:	GTD		Decision Date:	08/04/2021
Location:	Flat 40 Cholmeley Lodge Cholm	eley Park N	N6 5EN	
Proposal:	Retrospective listed building cons building.	ent applicat	ion for alterations to interior arra	angements in a listed
Application No:	HGY/2021/0963	Officer:	Elisabetta Tonazzi	
Decision:	GTD		Decision Date:	18/05/2021
Location:	Jacksons Lane Community Centr	e 269A Arc	chway Road N6 5AA	
Proposal:	Repair works to the historic fabric Hall; including stone and masonry and replacement to rainwater goo	y repairs and	d replacements, localised cleani	
NON Applica	tions Decided: 1			
Application No:	HGY/2021/0960	Officer:	Valerie Okeiyi	
Decision:	GTD		Decision Date:	20/05/2021
Location:	Former Newstead Nursing Hom	e Denewoo	d Road N6 4AL	
Proposal:	Non-material amendment followir size and increase offset from the			3/3205 to reduce basement
RES Applica	tions Decided: 2			
Application No:	HGY/2021/0816	Officer:	Laurence Ackrill	
Decision:	GTD		Decision Date:	28/04/2021
Location:	School House Bishopswood Ro	ad N6 4PP		
Proposal:	Approval of details pursuant to co HGY/2020/2772.	onditions 4 (r	replacement tree planting) attac	hed to planning permission
Application No:	HGY/2021/0982	Officer:	Conor Guilfoyle	
Decision:	GTD		Decision Date:	19/05/2021
Location:	The Ferns 153-163 Southwood	Lane N6 5T	Ā	
Proposal:	Approval of details pursuant to co HGY/2019/0001 (allowed on appe			rmission reference
TPO Applica	tions Decided: 5			
Application No:	HGY/2021/0417	Officer:	Janey Zhao	
Decision:	GTD		Decision Date:	07/04/2021
Location:	36 Sheldon Avenue N6 4JR			
Proposal:	Works to tree protected by a TPC).		
	Oak Ht16m dbh1000mm Previous property 2. Reduce back to previo epicormic growth and deadwood			

Application No:	HGY/2021/0725	Officer: Janey Zhao
Decision:	GTD	Decision Date: 16/04/2021
Location:	Southwood Hall Muswell Hi	ill Road N6 5UF
Proposal:	Sycamore (T13) - Reduction to poor condition due to sooty	by 2 metres for maintenance due to proximity to buildings to previous pruning points removing maximum of 2.5m branch length due
Application No:	HGY/2021/0781	Officer: Janey Zhao
Decision:	GTD	Decision Date: 30/04/2021
Location:	Highgate Golf Club Denewo	ood Road N6 4AH
Proposal:	require reducing in height. It i Sheldon Avenue. The tree ha previous reduction points. All damaging the surrounding tree	a TPO: On Highgate golf course T1 Populus spp x 1 This Lombary Poplar is causing large amounts of shade at the back of the clients' house at 55 is been previously reduced. Suggested work: - Reduce height by 10m to timber to be lowered using advanced rigging techniques in order to avoid ees. All debris to be processed and removed via Highgate Golf course. ulus spp x 1 Remove the three lowest branches directly over the enue.
Application No:	HGY/2021/0827	Officer: Janey Zhao
Decision:	GTD	Decision Date: 12/05/2021
Location:	8 North Grove N6 4SL	
Proposal:		TPO: T1 Oak c.70cm DBH, c.13 m tall, c.7m canopy spread. The previou out doesn't affect the spread. Reduce the height by 2m and the sides by pe.
Application No:	HGY/2021/1129	Officer: Janey Zhao
Decision:	GTD	Decision Date: 18/05/2021
Location:	54 Sheldon Avenue N6 4N	
LUGalioII.	54 Sheldon Avenue 110 411	D
Proposal:	Works to tree protected by a Monkey Puzzle (T1) - Reduce retains ample growth to take	TPO. e all lateral growth by 0.5 - 0.75 m to produce a flowing canopy outline tha over the role of apical dominance. This work is to mitigate the chance of been dropping branches regularly. The tree is situated in a risk target area
Proposal:	Works to tree protected by a Monkey Puzzle (T1) - Reduce retains ample growth to take future failure as the tree has I over the access to the proper	TPO. e all lateral growth by 0.5 - 0.75 m to produce a flowing canopy outline tha over the role of apical dominance. This work is to mitigate the chance of been dropping branches regularly. The tree is situated in a risk target area
Proposal:	Works to tree protected by a Monkey Puzzle (T1) - Reduce retains ample growth to take future failure as the tree has b over the access to the proper s Decided for Ward: 28	TPO. e all lateral growth by 0.5 - 0.75 m to produce a flowing canopy outline tha over the role of apical dominance. This work is to mitigate the chance of been dropping branches regularly. The tree is situated in a risk target area
Proposal: <u>otal Application</u> WARD: Hornsey	Works to tree protected by a Monkey Puzzle (T1) - Reduce retains ample growth to take future failure as the tree has b over the access to the proper s Decided for Ward: 28	TPO. e all lateral growth by 0.5 - 0.75 m to produce a flowing canopy outline tha over the role of apical dominance. This work is to mitigate the chance of been dropping branches regularly. The tree is situated in a risk target area
Proposal: <u>otal Application</u> WARD: Hornsey	Works to tree protected by a Monkey Puzzle (T1) - Reduce retains ample growth to take future failure as the tree has over the access to the proper s Decided for Ward: 28	TPO. e all lateral growth by 0.5 - 0.75 m to produce a flowing canopy outline tha over the role of apical dominance. This work is to mitigate the chance of been dropping branches regularly. The tree is situated in a risk target area
Proposal: otal Applications WARD: Hornsey LDE Applicat	Works to tree protected by a Monkey Puzzle (T1) - Reduce retains ample growth to take future failure as the tree has b over the access to the proper s Decided for Ward: 28 w ions Decided: 1	TPO. e all lateral growth by 0.5 - 0.75 m to produce a flowing canopy outline tha over the role of apical dominance. This work is to mitigate the chance of been dropping branches regularly. The tree is situated in a risk target area ty and public footpath.
Proposal: <u>otal Applications</u> WARD: Hornsey LDE Applicat Application No:	Works to tree protected by a Monkey Puzzle (T1) - Reduce retains ample growth to take future failure as the tree has b over the access to the proper s Decided for Ward: 28 y ions Decided: 1 HGY/2021/1091	TPO. e all lateral growth by 0.5 - 0.75 m to produce a flowing canopy outline tha over the role of apical dominance. This work is to mitigate the chance of been dropping branches regularly. The tree is situated in a risk target area ty and public footpath. Officer: Mercy Oruwari
Proposal: <u>otal Applications</u> WARD: Hornsey LDE Applicat Application No: Decision:	Works to tree protected by a Monkey Puzzle (T1) - Reduce retains ample growth to take future failure as the tree has b over the access to the proper s Decided for Ward: 28 y ions Decided: 1 HGY/2021/1091 GTD 47 Church Lane N8 7BT	TPO. e all lateral growth by 0.5 - 0.75 m to produce a flowing canopy outline that over the role of apical dominance. This work is to mitigate the chance of been dropping branches regularly. The tree is situated in a risk target area ty and public footpath. Officer: Mercy Oruwari Decision Date: 20/05/2021 dormer built larger than approved plans (HGY/2013/0475) and terrace
Proposal: <u>otal Applications</u> WARD: Hornsey LDE Applicat Application No: Decision: Location: Proposal:	Works to tree protected by a Monkey Puzzle (T1) - Reduce retains ample growth to take future failure as the tree has b over the access to the proper s Decided for Ward: 28 y ions Decided: 1 HGY/2021/1091 GTD 47 Church Lane N8 7BT Certificate of lawfulness for a	TPO. e all lateral growth by 0.5 - 0.75 m to produce a flowing canopy outline that over the role of apical dominance. This work is to mitigate the chance of been dropping branches regularly. The tree is situated in a risk target area ty and public footpath. Officer: Mercy Oruwari Decision Date: 20/05/2021 dormer built larger than approved plans (HGY/2013/0475) and terrace
Proposal: <u>otal Applications</u> WARD: Hornsey LDE Applicat Application No: Decision: Location: Proposal:	Works to tree protected by a Monkey Puzzle (T1) - Reduce retains ample growth to take future failure as the tree has b over the access to the proper s Decided for Ward: 28 y ions Decided: 1 HGY/2021/1091 GTD 47 Church Lane N8 7BT Certificate of lawfulness for a added to the development: ex	TPO. e all lateral growth by 0.5 - 0.75 m to produce a flowing canopy outline that over the role of apical dominance. This work is to mitigate the chance of been dropping branches regularly. The tree is situated in a risk target area ty and public footpath. Officer: Mercy Oruwari Decision Date: 20/05/2021 dormer built larger than approved plans (HGY/2013/0475) and terrace
Proposal: <u>otal Applications</u> WARD: Hornsey LDE Applicat Application No: Decision: Location: Proposal: UL Applicat	Works to tree protected by a Monkey Puzzle (T1) - Reduce retains ample growth to take future failure as the tree has b over the access to the proper s Decided for Ward: 28 y ions Decided: 1 HGY/2021/1091 GTD 47 Church Lane N8 7BT Certificate of lawfulness for a added to the development: ex ions Decided: 6	TPO. e all lateral growth by 0.5 - 0.75 m to produce a flowing canopy outline that over the role of apical dominance. This work is to mitigate the chance of been dropping branches regularly. The tree is situated in a risk target area ty and public footpath. Officer: Mercy Oruwari Decision Date: 20/05/2021 dormer built larger than approved plans (HGY/2013/0475) and terrace xisting development
Proposal: Otal Application: WARD: Hornsey ELDE Application Decision: Location: Proposal: Proposal: UL Application Application No: No:	Works to tree protected by a Monkey Puzzle (T1) - Reduce retains ample growth to take future failure as the tree has b over the access to the proper 5 Decided for Ward: 28 7 1 Ins Decided: 1 HGY/2021/1091 GTD 47 Church Lane N8 7BT Certificate of lawfulness for a added to the development: ex 1 ions Decided: 6 HGY/2021/0647	TPO. e all lateral growth by 0.5 - 0.75 m to produce a flowing canopy outline that over the role of apical dominance. This work is to mitigate the chance of been dropping branches regularly. The tree is situated in a risk target area ty and public footpath. Officer: Mercy Oruwari Decision Date: 20/05/2021 dormer built larger than approved plans (HGY/2013/0475) and terrace kisting development Officer: Samuel Uff Decision Date: 19/04/2021

London Borough of H	Haringey ecided under delegated powers between		2021 and 21/05/20	121	Page 23 of
	ecided under delegated powers between	00/04/			
Application No:	HGY/2021/0669	Officer:	Roland Sheld	lon	
Decision:	GTD			Decision Date:	08/04/2021
Location:	Second Floor Flat B 29 Rathcoo	le Avenue	N8 9LY		
Proposal:	Rear roof extension and construc and 1 rear rooflights.	tion of roof	terrace with as	sociated trellis fer	ncing, installation of 2 fron
Application No:	HGY/2021/0756	Officer:	Laurence Acl	krill	
Decision:	GTD			Decision Date:	26/04/2021
_ocation:	Ground Floor Flat 57 Hillfield Av	enue N8 7	DS		
Proposal:	Construction of a single storey rea	ar extensior	and associate	ed roof terrace.	
Application No:	HGY/2021/0783	Officer:	Samuel Uff		
Decision:	REF			Decision Date:	29/04/2021
Location:	19 Gisburn Road N8 7BS				
Proposal:	Rear dormer roof extension to ma	ain roof and	outrigger and	2 x front rooflights	
Application No:	HGY/2021/0792	Officer:	Samuel Uff		
Decision:	GTD			Decision Date:	06/05/2021
_ocation:	106 Hillfield Avenue N8 7DN				
Proposal:	Single storey side infill to rear ext	ension.			
Application No:	HGY/2021/1049	Officer:	Mercy Oruwa	ari	
Decision:	REF			Decision Date:	13/05/2021
Location:	26 Harvey Road N8 9PA				
Proposal:	Erection of a rear dormer and rea	r roof exten	sion		
CD Applicat	tions Decided: 1				
Application No:	HGY/2021/0875	Officer:	Matthew Gur	ning	
Decision:	GTD			Decision Date:	18/05/2021
_ocation:	79 Hawthorn Road N8 7LY				
Proposal:	The installation of new UPVC fran framed double-glazed windows to			vs to the rear of th	e property and timber
otal Application	s Decided for Ward: 8				
WARD: Muswel	II Hill				
LUP Applicat	tions Decided: 3				
Application No:	HGY/2021/0642	Officer:	Tania Skelli		
Decision:	PERM DEV			Decision Date:	20/04/2021
_ocation:	29 Ellington Road N10 3DD				
Proposal:	Certificate of lawfulness for the pr rear dormer extension, the installa on the existing single storey rear	ation of roof			

London Borough of H	aringey -	<u>-ugo 2</u>	<u>v</u> £			Page 24 of 5
-	ecided under delegated powers between	05/04/2	2021 and 21/05/202	21		
Application No:	HGY/2021/0769	Officer:	Laina Levasso	or		
Decision:	PERM REQ			Decision Date:	26/04/2021	
Location:	177 Park Road N8 8JJ					
Proposal:	Certificate of Lawfulness for propo conversions.	osed hip to	gable and rear o	dormer extensior	ns to facilitate	oft
Application No:	HGY/2021/1107	Officer:	Neil McClellan	I		
Decision:	PERM DEV			Decision Date:	19/04/2021	
Location:	20 Carysfort Road N8 8RB					
Proposal:	Certificate of Lawfulness for the in floor of the property's existing rear		f new full height	t glazed doors ar	nd windows to	the ground
UL Applicat	ions Decided: 19					
Application No:	HGY/2021/0534	Officer:	Conor Guilfoyl	е		
Decision:	GTD			Decision Date:	07/04/2021	
Location:	22 Onslow Gardens N10 3JU					
Proposal:	Erection of single storey rear/side existing rear outrigger extension, i external platform with access step	including re				
Application No:	HGY/2021/0536	Officer:	Conor Guilfoyl	е		
Decision:	GTD			Decision Date:	16/04/2021	
Location:	22 Onslow Gardens N10 3JU					
Proposal:	Erection of rear garden outbuilding off-street parking and associated f				of hard standin	g to provide
Application No:	HGY/2021/0586	Officer:	Tania Skelli			
Decision:	GTD			Decision Date:	06/04/2021	
Location:	53 Farrer Road N8 8LD					
Proposal:	Erection of rear and side single st	orey extens	sion.			
Application No:	HGY/2021/0603	Officer:	Roland Sheldo	on		
Decision:	GTD			Decision Date:	30/04/2021	
Location:	Land to the Rear of 33 Muswell I	Hill N10 3F	۲R			
Proposal:	Demolition of garage, erection of 2 associated hard and soft landscap		ound and lower	ground floor deta	ached dwelling	house with
Application No:	HGY/2021/0629	Officer:	Conor Guilfoyl	е		
Decision:	GTD			Decision Date:	20/04/2021	
Location:	First Floor Flat 48 Onslow Garde	ens N10 3J	Х			
Proposal:	Construction of first floor rear glaz associated external alterations to			ension over exis	ting terrace an	d
Application No:	HGY/2021/0651	Officer:	Roland Sheldo	on		
Decision:	GTD			Decision Date:	08/04/2021	
Location:	10 Cascade Avenue N10 3PU					
Proposal:	Erection of side dormer to dwelling	a ha u a a				

London Porourh of L	loringov	Page	<u>e 203</u>	
London Borough of F List of applications do	aringey ecided under delegated powers between	05/04/	Page 25 2021 and 21/05/2021) OT 55
Application No:	HGY/2021/0734	Officer:	Samuel Uff	
Decision:	GTD		Decision Date: 26/04/2021	
Location:	119 Priory Road N8 8LY			
Proposal:	Erection of detached outbuilding for	ollowing de	molition of existing outbuilding.	
Application No:	HGY/2021/0795	Officer:	Tania Skelli	
Decision:	REF		Decision Date: 05/05/2021	
Location:	180 Park Road N8 8JT			
Proposal:	Erection of rear 2nd floor extensio first and second floor flat into two		terrace and balcony above to enable the conversion of ned one bedroom flats.	f
Application No:	HGY/2021/0801	Officer:	Conor Guilfoyle	
Decision:	GTD		Decision Date: 11/05/2021	
Location:	96 Muswell Hill Place N10 3RR			
Proposal:	Replacement windows and doors			
Application No:	HGY/2021/0834	Officer:	Laurence Ackrill	
Decision:	GTD		Decision Date: 23/04/2021	
Location:	80 Cranley Gardens N10 3AJ			
Proposal:	Demolition of existing double gara garage.	ge and cor	nstruction of a single storey outbuilding including single	ł
Application No:	HGY/2021/0835	Officer:	Laurence Ackrill	
Decision:	GTD		Decision Date: 28/04/2021	
Location:	45 Park Avenue South N8 8LU			
Proposal:	Construction of a single storey sid	e extensio	n and the creation of a terrace at roof level.	
Application No:	HGY/2021/0851	Officer:	Roland Sheldon	
Decision:	GTD		Decision Date: 04/05/2021	
Location:	10 Cascade Avenue N10 3PU			
Proposal:	Erection of single storey ground flo	oor rear ex	tension with increased size of raised terrace.	
Application No:	HGY/2021/0883	Officer:	Conor Guilfoyle	
Decision:	GTD		Decision Date: 11/05/2021	
Location:	8 Barrington Road N8 8QS			
Proposal:	Erection of single storey extensior extension.	is to side o	f the property at the rear; Formation of rear dormer roo	ıf
Application No:	HGY/2021/0885	Officer:	Tania Skelli	
Decision:	GTD		Decision Date: 28/04/2021	
Location:	171 Priory Road N8 8NB			
Proposal:	Road (in association with planning	ı permissio urbished u	roof of the single storey rear extension to 171 & 173 P n ref. HGY/2020/3156) for use as amenity space to the nder planning permission ref. HGY/2020/2138 to includ	e first

Page 204					
London Borough of H List of applications d	laringey ecided under delegated powers between	05/04/2	2021 and 21/05/2021	Page 26 of 55	
Application No:	HGY/2021/0893	Officer:	Kwaku Bossman-Gyamera		
Decision:	GTD		Decision Date: 07/05/2	2021	
Location:	Telephone Exchange Grand A	venue N103	BAY		
Proposal:	Removal of 3 no. antennas and apparatus and ancillary works.	installation o	f 3 no. antennas and supporting steelwor	k and associated	
Application No:	HGY/2021/0908	Officer:	Fatema Begum		
Decision:	GTD		Decision Date: 18/05/2	2021	
Location:	13 Park Avenue South N8 8L	U			
Proposal:	Erection of a single storey rear	and side exte	nsion.		
Application No:	HGY/2021/0916	Officer:	Laurence Ackrill		
Decision:	GTD		Decision Date: 13/05/2	2021	
Location:	Georgians Lawn Tennis Club C	rouch End Pl	aying Fields Park Road N8 8JP		
Proposal:	Installation of 6no. floodlights to	tennis court.			
Application No:	HGY/2021/0991	Officer:	Tania Skelli		
Decision:	GTD		Decision Date: 18/05/2	2021	
Location:	177 Park Road N8 8JJ				
Proposal:	Replacement of rear conservator balcony with new screen at first		e-storey full-width extension with rooflights	s and enlarged	
Application No:	HGY/2021/1113	Officer:	Laurence Ackrill		
Decision:	GTD		Decision Date: 17/05/2	2021	
Location:	20 Onslow Gardens N10 3JU	l			
Proposal:	Excavation and alterations to fro	ont garden to	form off-street parking space.		
NON Applicat	tions Decided: 2				
Application No:	HGY/2021/1166	Officer:	Roland Sheldon		
Decision:	REF		Decision Date: 04/05/2	2021	
Location:	110 Cranley Gardens N10 3A	.Η			
Proposal:			tion application ref: HGY/2020/0455 for d Il width single storey ground floor rear ext		

Officer: Roland Sheldon

Non material amendment to planning application HGY/2019/1648. Proposed internal reconfiguration of

proposed first floor stair access and loft bedroom/bathroom layout with associated relocation of

Decision Date: 17/05/2021

Reduce footprint of extension to create courtyard.Increased depth of projection of section of extension

RES Applications Decided: 1

HGY/2021/1286

10 Park Avenue South N8 8LT

proposed rooflight on front roof slope.

GTD

Application No:

Decision:

Location:

Proposal:

		Page	205	
London Borough of H List of applications d	Haringey ecided under delegated powers between	05/04/2	2021 and 21/05/2021	Page 27 of 55
Application No:	HGY/2021/0881	Officer:	Laurence Ackrill	
Decision:	GTD		Decision Date	: 04/05/2021
Location:	171 Priory Road N8 8NB			
Proposal:	Approval of details pursuant to co HGY/2020/3156	ndition 4 (S	ervice and Delivery Plan) attac	ched to planning permission
Total Application	s Decided for Ward: 25			
WARD: Noel Pa	ark			
ADV Applica	tions Decided: 1			
Application No:	HGY/2021/1009	Officer:	Laurence Ackrill	
Decision:	GTD		Decision Date	: 04/05/2021
Location:	Unit 25 Wood Green Shopping C	ity High Ro	ad N22 6YD	
Proposal:	Display of 1no, internally illuminat	ed fascia si	gn and 1no. internally illumina	ted projecting sign.
CLUP Applica	tions Decided: 1			
Application No:	HGY/2021/0772	Officer:	Laina Levassor	
Decision:	PERM DEV		Decision Date	: 23/04/2021
Location:	26 The Avenue N8 0JR			
Proposal:	Certificate of Lawfulness for propo	osed outbui	lding	
COND Applica	tions Decided: 1			
Application No:	HGY/2020/3141	Officer:	Gareth Prosser	
Decision:	REF		Decision Date	: 28/04/2021
Location:	2 Coburg Road N22 6UJ			
Proposal:	Removal of condition 3 (Hours of 24hour operation.	operation) a	attached to planning permissio	n HGY/2001/1596 to allow
FUL Applicat	tions Decided: 9			
Application No:	HGY/2020/2825	Officer:	Samuel Uff	
Decision:	GTD		Decision Date	: 30/04/2021
Location:	21-23 High Road N22 6BH			
Proposal:	Conversion of the upper floors an residential (C3) to create 7 no. ap of a rear roof terrace; cycle and re	artments in	conjunction with the erection of	of a roof extension; provision
Application No:	HGY/2021/0054	Officer:	Roland Sheldon	
Decision:	GTD		Decision Date	: 09/04/2021
Location:	Garages Adjacent to 200 Morley	Avenue N	22 6NT	
Proposal:	Demolition of existing garages ad two-storey property with associate			
Application No:	HGY/2021/0059	Officer:	Gareth Prosser	
Decision:	GTD		Decision Date	: 12/04/2021
Location:	Garages Adjacent to 67 Bury Ro	ad N22 6H	S	
Proposal:	Demolition of existing garages ad two-storey property with associate			

	F	Page 2	06		
London Borough of H List of applications de	laringey ecided under delegated powers between	05/04/2	2021 and 21/05/202	21	Page 28 of 5
Application No:	HGY/2021/0334	Officer:	Sarah Madono	do	
Decision:	GTD			Decision Date:	07/04/2021
Location:	Supermarket 199-201 High Road	I N22 6DR	2		
Proposal:	Installation of new mechanical Air Removal of existing Cat Ladder to steel fabricators specifications incl	side of bu	ilding and instal		
Application No:	HGY/2021/0607	Officer:	Mercy Oruwar	i	
Decision:	GTD			Decision Date:	16/04/2021
Location:	114 Morley Avenue N22 6NP				
Proposal:	Erection of single storey full width	rear exten	sion.		
Application No:	HGY/2021/0689	Officer:	Emily Whittree	lge	
Decision:	GTD			Decision Date:	20/04/2021
Location:	209 Farrant Avenue N22 6PG				
Proposal:	Erection of single storey rear / infil	l extension			
Application No:	HGY/2021/0859	Officer:	Laina Levasso	or	
Decision:	GTD			Decision Date:	12/05/2021
Location:	26 The Avenue N8 0JR				
Proposal:	Erection of single storey rear exter	nson and p	art first floor ext	ension.	
Application No:	HGY/2021/0959	Officer:	Kwaku Bossm	an-Gyamera	
Decision:	GTD			Decision Date:	14/05/2021
Location:	1 Darwin Road N22 6NS				
Proposal:	Partial demolition of existing single with side infill to block existing gate maintained and form part of extens roof slope. Internal alterations and	e and make sion. Loft C	e rear more sec Conversion and t	ure. Existing feat	ure boundary wall to be
Application No:	HGY/2021/1008	Officer:	Laurence Ackr	rill	
Decision:	GTD			Decision Date:	04/05/2021
Location:	Unit 25 Wood Green Shopping Ci	ty High Ro	oad N22 6YD		
Proposal:	Alterations to shopfront				
ION Applicat	ions Decided: 1				
Application No:	HGY/2021/1245	Officer:	Gareth Prosse	er	
Decision:	GTD			Decision Date:	06/05/2021
Location:	131 Russell Avenue N22 6QA				
Proposal:	Reduction in overall width of slidin	g doors by	400mm		
NE Applicat	ions Decided: 2				
Application No:	HGY/2021/0700	Officer:	Laina Levasso	or	
Decision:	PN NOT REQ			Decision Date:	07/04/2021
Location:	30 Ravenstone Road N8 0JT				

		Page		
London Borough of H List of applications do	laringey ecided under delegated powers between	05/04/2	2021 and 21/05/2021	Page 29 of 5
Application No:	HGY/2021/0956	Officer:	Laina Levassor	
Decision:	PN NOT REQ		Decision Date:	12/05/2021
Location:	13 Park Ridings N8 0LB			
Proposal:	Erection of a single storey extens for which the maximum height wo			
ES Applicat	ions Decided: 3			
Application No:	HGY/2021/0486	Officer:	Valerie Okeiyi	
Decision:	GTD		Decision Date:	22/04/2021
Location:	Land at Haringey Heartlands, bet	ween Horns	sey Park Road, Mayes Road, C	oburg Road, Western Roa
Proposal:	and the Kings Cross / East Coast Approval of details pursuant to co western Road and permission F	Mainline, (ndition 55 - IGY/2017/3	Clarendon Gas Works, Olympia partial discharge (Commercial a 117 for discharge of condition 5	Trading Estate, and 57-89 and Workspace Strategy) 5 for Block C1 only
Application No:	HGY/2021/1034	Officer:	Valerie Okeiyi	
Decision:	GTD		Decision Date:	20/05/2021
Location:	Land at the Chocolate Factory a	nd Parma H	louse, 5 Clarendon Road Off C	oburg Road N22 6XJ
Proposal:	Approval of details pursuant to co permission HGY/2017/3020	ndition 21 (Management and control of dus	t) attached to planning
Application No:	HGY/2021/1035	Officer:	Valerie Okeiyi	
Decision:	GTD		Decision Date:	20/05/2021
_ocation:	Land at the Chocolate Factory a	nd Parma H	louse, 5 Clarendon Road Off C	oburg Road N22 6XJ
_				
otal Application	Approval of details pursuant to co planning permission HGY/2017/3 s Decided for Ward: 18			wells) attached to
otal Application WARD: Northur	planning permission HGY/2017/3 s Decided for Ward: 18 nberland Park			wells) attached to
otal Application WARD: Northur DV Applicat	planning permission HGY/2017/3 s Decided for Ward: 18 mberland Park tions Decided: 1	020	Decommissioning of abstraction	wells) attached to
Dtal ApplicationWARD:NorthurDVApplicationApplicationNo:	planning permission HGY/2017/3 s Decided for Ward: 18 mberland Park tions Decided: 1 HGY/2021/0934	020	Decommissioning of abstraction	-
otal Application WARD: Northur DV Applicat Application No: Decision:	planning permission HGY/2017/3 s Decided for Ward: 18 mberland Park tions Decided: 1 HGY/2021/0934 GTD	O2O Officer:	Decommissioning of abstraction	wells) attached to
DescriptionWARD:NorthurDVApplicationApplicationNo:Decision:Location:	planning permission HGY/2017/3 s Decided for Ward: 18 mberland Park tions Decided: 1 HGY/2021/0934 GTD Retail Unit 220 Park Lane N17 (O20 Officer:	Decommissioning of abstraction Sarah Madondo Decision Date:	11/05/2021
Dtal Application WARD: Northur DV Application Application No: Decision: Location: Decision:	planning permission HGY/2017/3 s Decided for Ward: 18 mberland Park tions Decided: 1 HGY/2021/0934 GTD	O20 Officer:	Decommissioning of abstraction Sarah Madondo Decision Date:	11/05/2021
Dtal ApplicationWARD:NorthurDVApplicationDVApplication No:Decision:Location:Proposal:	planning permission HGY/2017/3 <u>s Decided for Ward: 18</u> mberland Park tions Decided: 1 HGY/2021/0934 GTD Retail Unit 220 Park Lane N17 (Display of internally illuminated b	O20 Officer:	Decommissioning of abstraction Sarah Madondo Decision Date:	11/05/2021
Dtal Application WARD: Northur DV Application DV Application Decision: Ocation: Proposal: Proposal:	planning permission HGY/2017/3 <u>s Decided for Ward: 18</u> <u>mberland Park</u> <u>tions Decided: 1</u> <u>HGY/2021/0934</u> GTD Retail Unit 220 Park Lane N17 (Display of internally illuminated b illuminated projecting signs	Officer: Officer: DHY ox facias, e	Decommissioning of abstraction Sarah Madondo Decision Date:	11/05/2021
Dtal ApplicationWARD:NorthurDVApplicationApplication No:Decision:Location:Proposal:LUPApplication No:	planning permission HGY/2017/3 s Decided for Ward: 18 mberland Park tions Decided: 1 HGY/2021/0934 GTD Retail Unit 220 Park Lane N17 (Display of internally illuminated b illuminated projecting signs tions Decided: 1	Officer: Officer: DHY ox facias, e	Decommissioning of abstraction Sarah Madondo Decision Date: ight non-illuminated fasica pane	11/05/2021
Decision:LUPApplicationApplication:Docation:Proposal:Lup Application No:Decision:Decision:Decision:Decision:Decision:Decision:Decision:Decision:Decision:Decision:Decision:	planning permission HGY/2017/3 <u>s Decided for Ward: 18</u> mberland Park tions Decided: 1 HGY/2021/0934 GTD Retail Unit 220 Park Lane N17 (Display of internally illuminated b illuminated projecting signs tions Decided: 1 HGY/2021/0553	Officer: OHY ox facias, e Officer:	Decommissioning of abstraction Sarah Madondo Decision Date: ight non-illuminated fasica pane Mercy Oruwari	11/05/2021 Is and two internally
otal ApplicationWARD:NorthurDVApplicationDecision:Decision:Location:Proposal:LUPApplication No:Decision:Decision:Location:Decision:Location:Decision:	planning permission HGY/2017/3 <u>s Decided for Ward: 18</u> <u>mberland Park</u> <u>tions Decided: 1</u> <u>HGY/2021/0934</u> GTD Retail Unit 220 Park Lane N17 (Display of internally illuminated b illuminated projecting signs <u>tions Decided: 1</u> <u>HGY/2021/0553</u> PERM REQ	Officer: Officer: OHY ox facias, e Officer:	Decommissioning of abstraction Sarah Madondo Decision Date: ight non-illuminated fasica pane Mercy Oruwari Decision Date:	11/05/2021 Is and two internally 12/04/2021
otal Application WARD: Northur DV Application Application No: Decision: Location: Proposal: LUP Application No: Decision: Location No: LUP Application No: Decision: Location: Proposal: Proposal:	planning permission HGY/2017/3 s Decided for Ward: 18 mberland Park tions Decided: 1 HGY/2021/0934 GTD Retail Unit 220 Park Lane N17 (Display of internally illuminated brilluminated projecting signs tions Decided: 1 HGY/2021/0553 PERM REQ 16 Farningham Road N17 0PP	Officer: OHY ox facias, e Officer: ection of a	Decommissioning of abstraction Sarah Madondo Decision Date: ight non-illuminated fasica pane Mercy Oruwari Decision Date: single storey rear extension - pro	11/05/2021 Is and two internally
Dtal ApplicationWARD:NorthurDVApplicationDVApplication No:Decision:Cocation:Proposal:Application No:Decision:Cocation:Proposal:Cocation:Decision:Coca	s Decided for Ward: 18 mberland Park tions Decided: 1 HGY/2021/0934 GTD Retail Unit 220 Park Lane N17 (Display of internally illuminated b illuminated projecting signs tions Decided: 1 HGY/2021/0553 PERM REQ 16 Farningham Road N17 0PP Certificate of lawfulness for the er	Officer: OHY ox facias, e Officer: ection of a	Decommissioning of abstraction Sarah Madondo Decision Date: ight non-illuminated fasica pane Mercy Oruwari Decision Date:	11/05/2021 Is and two internally
otal ApplicationWARD:NorthurDVApplicationDVApplication No:Decision:Incoation:Proposal:Application No:Decision:Incoation:Decision: <t< td=""><td>planning permission HGY/2017/3 s Decided for Ward: 18 mberland Park tions Decided: 1 HGY/2021/0934 GTD Retail Unit 220 Park Lane N17 (Display of internally illuminated brilluminated projecting signs tions Decided: 1 HGY/2021/0553 PERM REQ 16 Farningham Road N17 0PP Certificate of lawfulness for the er tions Decided: 4</td><td>Officer: OHY ox facias, e Officer: ection of a</td><td>Decommissioning of abstraction Sarah Madondo Decision Date: ight non-illuminated fasica pane Mercy Oruwari Decision Date: single storey rear extension - pro</td><td>11/05/2021 Is and two internally</td></t<>	planning permission HGY/2017/3 s Decided for Ward: 18 mberland Park tions Decided: 1 HGY/2021/0934 GTD Retail Unit 220 Park Lane N17 (Display of internally illuminated brilluminated projecting signs tions Decided: 1 HGY/2021/0553 PERM REQ 16 Farningham Road N17 0PP Certificate of lawfulness for the er tions Decided: 4	Officer: OHY ox facias, e Officer: ection of a	Decommissioning of abstraction Sarah Madondo Decision Date: ight non-illuminated fasica pane Mercy Oruwari Decision Date: single storey rear extension - pro	11/05/2021 Is and two internally
WARD: Northur DV Applicat Application No: Decision: Location: Proposal: Application No: Decision: Location: Proposal:	planning permission HGY/2017/3 <u>s Decided for Ward: 18</u> <u>mberland Park</u> <u>tions Decided: 1</u> <u>HGY/2021/0934</u> GTD Retail Unit 220 Park Lane N17 (Display of internally illuminated b illuminated projecting signs <u>tions Decided: 1</u> <u>HGY/2021/0553</u> PERM REQ 16 Farningham Road N17 0PP Certificate of lawfulness for the er <u>tions Decided: 4</u> <u>HGY/2020/1738</u>	Officer: OHY ox facias, e Officer: ection of a	Decommissioning of abstraction Sarah Madondo Decision Date: ight non-illuminated fasica pane Mercy Oruwari Decision Date: single storey rear extension - pro Matthew Gunning	11/05/2021 Is and two internally 12/04/2021 oposed use.

London Borough of H List of applications de	laringey ecided under delegated powers between	05/04/	2021 and 21/05/20	21	Page 30 c
Application No:	HGY/2021/0940	Officer:	Sarah Madon	do	
Decision:	GTD			Decision Date:	11/05/2021
Location:	Retail Unit 220 Park Lane N17 (ЭНҮ			
Proposal:	Installation of aluminum Biparting	entrance d	oors		
Application No:	HGY/2021/0943	Officer:	Sarah Madon	do	
Decision:	GTD			Decision Date:	12/05/2021
Location:	220 Park Lane N17 0HY				
Proposal:	Installation of two louvres				
Application No:	HGY/2021/0997	Officer:	Samuel Uff		
Decision:	REF			Decision Date:	19/05/2021
Location:	43 Chalgrove Road N17 0NS				
Proposal:	Proposed mansard roof extensior	ı			
ES Applicat	ions Decided: 5				
Application No:	HGY/2020/3063	Officer:	Mercy Oruwa	ri	
Decision:	GTD	-	,	Decision Date:	20/04/2021
_ocation:	73 Manor Road N17 0JH				
Proposal:	Approval of details pursuant to co planning consent HGY/2017/3306		Provision of she	ltered cycle parki	ng spaces) attached to
Application No:	HGY/2020/3064	Officer:	Mercy Oruwa	ri	
Decision:	GTD			Decision Date:	14/04/2021
_ocation:	73 Manor Road N17 0JH				
Proposal:	Approval of details pursuant to co boundary treatment) attached to p				dition 7 (Details of
Application No:	HGY/2021/0173	Officer:	Mercy Oruwa	ri	
Decision:	GTD			Decision Date:	20/04/2021
Location:	73 Manor Road N17 0JH				
Proposal:	Approval of details pursuant to co consent HGY/2017/3306.	ndition 5 (C	Contractor's Met	thod Statement) a	attached to planning
Application No:	HGY/2021/0727	Officer:	Kwaku Bossm	nan-Gyamera	
Decision:	GTD			Decision Date:	22/04/2021
Location:	54 Northumberland Park N17 0	тх			
Proposal:	Approval of details pursuant to co covered cycle) and condition 8 (R HGY/2019/2307).				
Application No:	HGY/2021/1197	Officer:	Emily Whittree	dge	
Decision:	GTD			Decision Date:	30/04/2021
	771 High Road N17 8AH				
Location:	IT HIGH NOUL INT OAH				

WARD: St Anns

London Borough of H	laringey		e 209	Page 31 of 5
List of applications do	ecided under delegated powers between	05/04/2	2021 and 21/05/2021	
CLDE Applicat	ions Decided: 2			
Application No:	HGY/2021/0649	Officer:	Sarah Madondo	
Decision:	GTD		Decision Date	22/04/2021
Location:	20 Albany Close N15 3RF			
Proposal:	Certificate of lawfulness for the r	etention of e	xisting property as HMO for 5	persons.
Application No:	HGY/2021/1084	Officer:	Janey Zhao	
Decision:	REF		Decision Date	: 05/05/2021
Location:	73 Chesterfield Gardens N4 1	LL		
Proposal:	Existing use of dwelling house as	s two self-co	ntained flats	
CLFA Applicat	ions Decided: 1			
Application No:	HGY/2021/1138	Officer:	Tobias Finlayson	
Decision:	PERM DEV		Decision Date	: 23/04/2021
Location:	10 Warwick Gardens N4 1JF			
Proposal:	Certificate of Lawfulness for prop rear roof and part of outrigger an			of a dormer extension over
CLUP Applicat	ions Decided: 7			
Application No:	HGY/2021/0767	Officer:	Laina Levassor	
Decision:	PERM DEV		Decision Date	: 21/04/2021
Location:	98 Chesterfield Gardens N4 1	LR		
Proposal:	Certificate of Lawfulness for prop	oosed rear d	ormer and outrigger extension	to facilitate loft conversion.
Application No:	HGY/2021/0848	Officer:	Mercy Oruwari	
Decision:	PERM DEV		Decision Date	: 10/05/2021
Location:	Ground Floor Shop 70 Grand P	arade N4 1	DU	
Proposal:	Certificate of lawfulness for the end of the	existing grou	nd floor (A1 Use) to continue to	b be used as anything in the
Application No:	HGY/2021/0863	Officer:	Janey Zhao	
Decision:	PERM DEV		Decision Date	: 04/05/2021
Location:	5 Gorleston Road N15 5QR			
Proposal:	Certificate of lawfulness: propose	ed side-infill	extension and insertion of roof	light.
Application No:	HGY/2021/1053	Officer:	Mercy Oruwari	
Decision:	PERM DEV		Decision Date	: 18/05/2021
Location:	6 Rutland Gardens N4 1JP			
Proposal:	Certificate of lawfulness for the for front rooflights and 4 rear rooflights and 4 rear rooflights and 4 rear rooflights and 5 rear rooflights a			
Application No:	HGY/2021/1158	Officer:	Janey Zhao	
Decision:	PERM DEV		Decision Date	: 27/04/2021
Location:	29 Clinton Road N15 5BH			
Proposal:	Certificate of lawfulness: propose ground floor roof light, installation rear of property			

rear of property

London Borough of H List of applications d	Haringey decided under delegated powers between	05/04/	2021 and 21/05/2021			Page 32 of 55
Application No:	HGY/2021/1252	Officer:	Emily Whittredge			
Decision:	PERM DEV		Decision D)ate:	05/05/2021	
Location:	15 Falmer Road N15 5BA					
Proposal:	Certificate of Lawfulness for the e roof lights.	rection of re	ear dormer and outrigger e	xtensio	on with install	ation of front
Application No:	HGY/2021/1335	Officer:	Neil McClellan			
Decision:	PERM DEV		Decision D)ate:	18/05/2021	
Location:	80 Avenue Road N15 5DN					
Proposal:	Certificate of lawfulness for the pr installation of two rooflights on the			າ to the	erear and for	the
UL Applicat	tions Decided: 13					
Application No:	HGY/2021/0407	Officer:	Mercy Oruwari			
Decision:	GTD		Decision D)ate:	07/04/2021	
Location:	6 Conway Road N15 3BD					
Proposal:	Erection of a single storey rear sid	de infill exte	nsion.			
Application No:	HGY/2021/0648	Officer:	Philip Elliott			
Decision:	GTD		Decision D)ate:	09/04/2021	
Location:	16 Avondale Road N15 3SJ					
Proposal:	A proposed ground floor rear and flat roof. Pitched roof-lights and a				pitched and a	idjoins to a
Application No:	HGY/2021/0654	Officer:	Kwaku Bossman-Gyamer	a		
Decision:	GTD		Decision D)ate:	20/04/2021	
Location:	166 Harringay Road N15 3HL					
Proposal:	Loft conversion with rear dormer w	window on t	he main roof slope and the	outrig	lger.	
Application No:	HGY/2021/0656	Officer:	Kwaku Bossman-Gyamer	a		
Decision:	GTD		Decision D)ate:	27/04/2021	
Location:	441A West Green Road N15 3F	PL				
Proposal:	Loft extension to existing 1st Floo and outrigger dormer to provide a			ormer	onto rear ma	in roof slope
Application No:	HGY/2021/0657	Officer:	Kwaku Bossman-Gyamer	а		
Decision:	GTD		Decision D)ate:	26/04/2021	
Location:	441 West Green Road N15 3Pl	L				
Proposal:	Retention of existing studio flat. P	roposed gro	ound floor rear extension to) existii	ng studio flat.	
Application No:	HGY/2021/0695	Officer:	Fatema Begum			
Decision:	GTD		Decision D)ate:	30/04/2021	
Location:	57 Warwick Gardens N4 1JD					
Proposal:	Replacement of existing infill exte of a newly constructed single store				, in addition t	ne erection

London Borough of H	aringey		211	Page 33 of 55		
List of applications de	cided under delegated powers between	05/04/2	2021 and 21/05/2021			
Application No:	HGY/2021/0717	Officer:	Sarah Madondo			
Decision:	GTD		Decision Date: 21/04	/2021		
Location:	First Floor Flat A 311 West Greer	n Road N1	5 3PA			
Proposal:	Addition of a dormer extension to	add one ex	tra bedroom to existing flat (amended d	lescription).		
Application No:	HGY/2021/0731	Officer:	Samuel Uff			
Decision:	GTD		Decision Date: 08/04	/2021		
Location:	98 Chesterfield Gardens N4 1L	R				
Proposal:	Proposed single storey infill extens	sion.				
Application No:	HGY/2021/0840	Officer:	Mercy Oruwari			
Decision:	GTD		Decision Date: 30/04	/2021		
Location:	66 Clinton Road N15 5BH					
Proposal:	Replacement of rear extension and erection of side infill to create a wraparound extension.					
Application No:	HGY/2021/0855	Officer:	Gareth Prosser			
Decision:	GTD		Decision Date: 12/04	/2021		
Location:	Flat A 443 West Green Road N1	5 3PL				
Proposal:	Conversion of premises into HMO	(C4 Use) f	or shared residential use for up to 3 per	sons.		
Application No:	HGY/2021/0857	Officer:	Laina Levassor			
Decision:	GTD		Decision Date: 04/05	5/2021		
Location:	13 Rutland Gardens N4 1JN					
Proposal:	Erection of single storey rear exten	nsion				
Application No:	HGY/2021/1027	Officer:	Valerie Okeiyi			
Decision:	GTD		Decision Date: 17/05	5/2021		
Location:	31 Elmar Road N15 5DH					
Proposal:	First floor rear outrigger extension					
Application No:	HGY/2021/1092	Officer:	Mercy Oruwari			
Decision:	GTD		Decision Date: 21/05	5/2021		
Location:	36 Cissbury Road N15 5QA					
Proposal:	Erection of single storey side infill	extension.				
NC Applicat	ions Decided: 2					
Application No:	HGY/2021/0554	Officer:	Mercy Oruwari			
Decision:	PN REFUSED	-	Decision Date: 06/04	/2021		
Location:	449 West Green Road N15 3PL	_				
Proposal:		^r approval i	s required for a proposed Change of us Class C3)	e from		

-	Haringey ecided under delegated powers between	05/04/2	12 2021 and 21/05/2021	Page 34 of 5
Application No:	HGY/2021/0618	Officer:	Sarah Madondo	
Application No: Decision:		Officer.		21/04/2021
Location:	PN GRANT 311 West Green Road N15 3PA	N	Decision Date:	21/04/2021
Proposal:	Prior Approval for part change use		anore to residential (C3)	
FTOPOSAI.	Filor Approvarior part change use			
NE Applica	tions Decided: 1			
Application No:	HGY/2021/0923	Officer:	Laina Levassor	
Decision:	PN REFUSED		Decision Date:	07/05/2021
_ocation:	Right Flat 80 Etherley Road N1	5 3AT		
Proposal:	Erection of a single storey extension for which the maximum height wo			
ES Applica	tions Decided: 1			
Application No:	HGY/2021/0668	Officer:	Christopher Smith	
Decision:	GTD		Decision Date:	27/04/2021
Location:	10 Gourley Street N15 5NG			
Proposal:	Approval of details pursuant to co permission HGY/2017/2458.	ndition 4 (c	onstruction management plan) a	attached to planning
WARD: Seven				
LDE Applica	tions Decided: 2			
Application No:	HGV/2020/4646	Officer	Dhilip Elliott	
	HGY/2020/1616	Officer:	Philip Elliott	05/05/2021
Decision:	GTD		Decision Date:	
Application No: Decision: Location: Proposal:	GTD Flat 7 & 8 (Ground Floor) Stoneho Certificate of Lawfulness for the e	ouse Catwa	Decision Date: alk Place Overbury Road N156	6AQ
Decision: Location: Proposal:	GTD Flat 7 & 8 (Ground Floor) Stoneho Certificate of Lawfulness for the e occupants.	ouse Catwa xisting use	Decision Date: alk Place Overbury Road N156 of Flats 7 & 8 as a Large HMO (6AQ
Decision: ∟ocation: Proposal: Application No:	GTD Flat 7 & 8 (Ground Floor) Stoneho Certificate of Lawfulness for the e	ouse Catwa xisting use	Decision Date: alk Place Overbury Road N156	6AQ
Decision: Location: Proposal: Application No: Decision:	GTD Flat 7 & 8 (Ground Floor) Stoneho Certificate of Lawfulness for the e occupants. HGY/2021/0550	ouse Catwa xisting use	Decision Date: alk Place Overbury Road N156 of Flats 7 & 8 as a Large HMO (Mercy Oruwari	6AQ Sui Generis) for 12
Decision: Location:	GTD Flat 7 & 8 (Ground Floor) Stoneho Certificate of Lawfulness for the e occupants. HGY/2021/0550 GTD	ouse Catwa xisting use Officer:	Decision Date: alk Place Overbury Road N156 of Flats 7 & 8 as a Large HMO (Mercy Oruwari Decision Date:	6AQ Sui Generis) for 12 07/04/2021
Decision: Location: Proposal: Application No: Decision: Location: Proposal:	GTD Flat 7 & 8 (Ground Floor) Stoneho Certificate of Lawfulness for the e occupants. HGY/2021/0550 GTD 83 Richmond Road N15 6QA	ouse Catwa xisting use Officer:	Decision Date: alk Place Overbury Road N156 of Flats 7 & 8 as a Large HMO (Mercy Oruwari Decision Date:	6AQ Sui Generis) for 12 07/04/2021
Location: Location: Proposal: Application No: Decision: Location: Proposal:	GTD Flat 7 & 8 (Ground Floor) Stoneho Certificate of Lawfulness for the e occupants. HGY/2021/0550 GTD 83 Richmond Road N15 6QA Certificate of lawfulness for the ex	ouse Catwa xisting use Officer:	Decision Date: alk Place Overbury Road N156 of Flats 7 & 8 as a Large HMO (Mercy Oruwari Decision Date: of the property as three self-cont	6AQ Sui Generis) for 12 07/04/2021
Decision: _ocation: Proposal: Application No: Decision: _ocation: Proposal: LUP Applicat	GTD Flat 7 & 8 (Ground Floor) Stoneho Certificate of Lawfulness for the e occupants. HGY/2021/0550 GTD 83 Richmond Road N15 6QA Certificate of lawfulness for the ex tions Decided: 7	ouse Catwa xisting use Officer: tisting use o	Decision Date: alk Place Overbury Road N156 of Flats 7 & 8 as a Large HMO (Mercy Oruwari Decision Date: of the property as three self-cont	6AQ Sui Generis) for 12 07/04/2021
Decision: Location: Proposal: Application No: Decision: Location: Proposal: LUP Applica Application No: Decision:	GTD Flat 7 & 8 (Ground Floor) Stoneho Certificate of Lawfulness for the e occupants. HGY/2021/0550 GTD 83 Richmond Road N15 6QA Certificate of lawfulness for the ex tions Decided: 7 HGY/2021/0416	ouse Catwa xisting use Officer: tisting use o	Decision Date: alk Place Overbury Road N15 6 of Flats 7 & 8 as a Large HMO (Mercy Oruwari Decision Date: of the property as three self-cont Emily Whittredge	SAQ Sui Generis) for 12 07/04/2021 ained flats
Decision: Location: Proposal: Application No: Decision: Location: Proposal: LUP Application No: Decision: Location:	GTD Flat 7 & 8 (Ground Floor) Stoneho Certificate of Lawfulness for the e occupants. HGY/2021/0550 GTD 83 Richmond Road N15 6QA Certificate of lawfulness for the ex tions Decided: 7 HGY/2021/0416 PERM DEV	ouse Catwa xisting use Officer: disting use of Officer:	Decision Date: alk Place Overbury Road N15 6 of Flats 7 & 8 as a Large HMO (Mercy Oruwari Decision Date: of the property as three self-cont Emily Whittredge Decision Date:	SAQ Sui Generis) for 12 07/04/2021 ained flats 30/04/2021
Decision: Location: Proposal: Application No: Decision: Location: Proposal: LUP Application No: Decision: Location: Proposal: Proposal:	GTD Flat 7 & 8 (Ground Floor) Stoneho Certificate of Lawfulness for the e occupants. HGY/2021/0550 GTD 83 Richmond Road N15 6QA Certificate of lawfulness for the ex- tions Decided: 7 HGY/2021/0416 PERM DEV 46 Richmond Road N15 6QB Certificate of Lawfulness for the e	ouse Catwa xisting use Officer: disting use of Officer: rection of re	Decision Date: alk Place Overbury Road N15 6 of Flats 7 & 8 as a Large HMO (Mercy Oruwari Decision Date: of the property as three self-cont Emily Whittredge Decision Date:	SAQ Sui Generis) for 12 07/04/2021 ained flats 30/04/2021
Decision: Location: Proposal: Application No: Decision: Location: Proposal: Application No: Decision: Location: Proposal: Application No:	GTD Flat 7 & 8 (Ground Floor) Stoneho Certificate of Lawfulness for the e occupants. HGY/2021/0550 GTD 83 Richmond Road N15 6QA Certificate of lawfulness for the ex- tions Decided: 7 HGY/2021/0416 PERM DEV 46 Richmond Road N15 6QB Certificate of Lawfulness for the e front rooflights	ouse Catwa xisting use Officer: disting use of Officer: rection of re	Decision Date: alk Place Overbury Road N15 6 of Flats 7 & 8 as a Large HMO (Mercy Oruwari Decision Date: of the property as three self-cont Emily Whittredge Decision Date:	SAQ Sui Generis) for 12 07/04/2021 ained flats 30/04/2021
Decision: Location: Proposal: Application No: Decision: Location: Proposal:	GTD Flat 7 & 8 (Ground Floor) Stoneho Certificate of Lawfulness for the e occupants. HGY/2021/0550 GTD 83 Richmond Road N15 6QA Certificate of lawfulness for the ex- tions Decided: 7 HGY/2021/0416 PERM DEV 46 Richmond Road N15 6QB Certificate of Lawfulness for the e front rooflights HGY/2021/0552	ouse Catwa xisting use Officer: disting use of Officer: rection of re	Decision Date: alk Place Overbury Road N15 6 of Flats 7 & 8 as a Large HMO (Mercy Oruwari Decision Date: of the property as three self-cont Emily Whittredge Decision Date: ear dormer and outrigger extension Mercy Oruwari	SAQ Sui Generis) for 12 07/04/2021 ained flats 30/04/2021 ion with installation of two

London Borough of I	Haringev	Page		Page 35 of 5
-	lecided under delegated powers between	05/04/2	2021 and 21/05/2021	
Application No:	HGY/2021/0823	Officer:	Christopher Smith	
Decision:	PERM DEV		Decision Date	e: 27/04/2021
Location:	14 Thorpe Road N15 6NR			
Proposal:	Certificate of lawfulness (propose above two storey back addition.	d use) for tl	ne erection of roof rear dorme	above main rooflsope and
Application No:	HGY/2021/0861	Officer:	Laina Levassor	
Decision:	PERM REQ		Decision Date	e: 12/05/2021
Location:	190 Hermitage Road N4 1NN			
Proposal:	Certificate of Lawfulness for propo	osed outrig	ger extension to facilitate loft c	onversion.
Application No:	HGY/2021/0874	Officer:	Emily Whittredge	
Decision:	PERM DEV		Decision Date	e: 20/04/2021
Location:	38 Hillside Road N15 6NB			
Proposal:	Certificate of Lawfulness for the e	rection of a	n extension to the roof of the p	property's rear outrigger.
Application No:	HGY/2021/0968	Officer:	Kwaku Bossman-Gyamera	
Decision:	PERM DEV		Decision Date	e: 17/05/2021
Location:	40 Hillside Road N15 6NB			
Proposal:	Certificate of lawfulness for propo projection.	sed loft cor	version with a rear dormer wi	ndow on the rear outriigger
Application No:	HGY/2021/1073	Officer:	Mercy Oruwari	
Decision:	PERM DEV		Decision Date	e: 15/04/2021
Location:	63 Crowland Road N15 6UL			
Proposal:	Certificate of lawfulness for the fo 2 front rooflights and side elevation			on including the insertion of
UL Applica	tions Decided: 13			
Application No:	HGY/2021/0004	Officer:	Laurence Ackrill	
Decision:	GTD		Decision Date	e: 20/05/2021
Location:	8-18 Craven Park Road N15 6/	АB		
Proposal:	Construction of part 3, part 4 store and office space at basement leve			
Application No:	HGY/2021/0551	Officer:	Mercy Oruwari	
Decision:	GTD		Decision Date	e: 08/04/2021
Location:	23 Hillside Road N15 6LU			
Proposal:	Erection of a single storey side/re	ar extensio	n with the inclusion of a Sukka	ıh roof.
Application No:	HGY/2021/0606	Officer:	Mercy Oruwari	
Decision:	REF		Decision Date	e: 16/04/2021
Location:	49 St Anns Road N15 6NJ			
Proposal:	Erection of a rear dormer and roo glazed windows.	f extension	including the insertion of 2 fro	nt and 3 side obscured

Page 214				
London Borough of H List of applications d	laringey ecided under delegated powers between	05/04/2	2021 and 21/05/2021	Page 36 of 55
Application No:	HGY/2021/0710	Officer:	Sarah Madondo	
Decision:	GTD		Decision Date: 19/04/202	1
Location:	14 Thorpe Road N15 6NR			
Proposal:	Erection of single storey side and	rear extens	sions.	
Application No:	HGY/2021/0716	Officer:	Sarah Madondo	
Decision:	GTD		Decision Date: 29/04/202	1
Location:	9 Grovelands Road N15 6BT			
Proposal:	Erection of Type 3 extension.			
Application No:	HGY/2021/0785	Officer:	Samuel Uff	
Decision:	REF		Decision Date: 04/05/202	1
Location:	41 Wellington Avenue N15 6AX			
Proposal:	Erection of an additional storey ('T	ype 3' exte	ension) and a three storey side extension.	
Application No:	HGY/2021/0788	Officer:	Sarah Madondo	
Decision:	GTD		Decision Date: 30/04/202	1
Location:	7 Barry Avenue N15 6AD			
Proposal:	Erection of type 3 loft			
Application No:	HGY/2021/0822	Officer:	Sarah Madondo	
Decision:	GTD		Decision Date: 04/05/202	1
Location:	19 Grovelands Road N15 6BT			
Proposal:	Erection of a Type 3 roof extension	n.		
Application No:	HGY/2021/0841	Officer:	Mercy Oruwari	
Decision:	GTD		Decision Date: 30/04/202	1
Location:	90 Ferndale Road N15 6UQ			
Proposal:	Erection of additional storey know	n as a 'Typ	e 2' roof extension.	
Application No:	HGY/2021/0884	Officer:	Sarah Madondo	
Decision:	GTD		Decision Date: 12/05/202	1
Location:	19 Grovelands Road N15 6BT			
Proposal:	Demolition of the single storey side and single storey rear extension.	e garage/o	utbuilding and the erection of a two storey si	de extension
Application No:	HGY/2021/0944	Officer:	Sarah Madondo	
Decision:	GTD		Decision Date: 10/05/202	1
Location:	34 Fairview Road N15 6LL			
Proposal:	Erection of Type 3 extension, erection family house. Associated external		e infill extension and amalgamation of flats in al alterations.	to a single
Application No:	HGY/2021/1148	Officer:	Gareth Prosser	
Decision:	REF		Decision Date: 14/05/202	1
Location:	2b-4 Thorpe Road N15 6NR			
Proposal:	Erection of rear roof and loft exten	ision (joint	application)	

		Page	<u>= 215</u>		
London Borough of H List of applications do	laringey ecided under delegated powers between	05/04/2	2021 and 21/05/20	21	Page 37 of 55
Application No:	HGY/2021/1181	Officer:	Gareth Pross	er	
Decision:	REF			Decision Date:	21/05/2021
Location:	85 St Anns Road N15 6NJ				
Proposal:	Change of use at ground floor from	m office to r	esidential (1 x	1 bed flat) and gro	ound floor extension.
NON Applicat	tions Decided: 3				
Application No:	HGY/2020/2483	Officer:	Emily Whittre	dge	
Decision:	REF			Decision Date:	21/04/2021
Location:	8 Barry Avenue N15 6AD				
Proposal:	Amendment to planning permissic storey ('Type 3' extension), namel				
Application No:	HGY/2021/0737	Officer:	Samuel Uff		
Decision:	GTD			Decision Date:	20/05/2021
Location:	Templeton Hall and Garages Adja	cent to 52	Templeton Ro	ad N15 6RU	
Proposal:	Non-material amendment to vary HGY/2016/2621 to update boiler s				ed to planning permission
Application No:	HGY/2021/1372	Officer:	Philip Elliott		
Decision:	GTD			Decision Date:	20/05/2021
Location:	Land to the North of Ermine Roa	ad N15			
Proposal:	Non material amendment (NMA) t points of Conditions 13 (Drainage to above ground works" to "Prior t works are carried out to enable co	/Flooding (I o occupatio	FRA) and 14 (F	Provision & Retent	tion of SuDS) from "Prior
PNC Applicat	tions Decided: 2				
Application No:	HGY/2021/0708	Officer:	Samuel Uff		
Decision:	PN REFUSED			Decision Date:	26/04/2021
Location:	Roeder House Vale Road N4 1	QE			
Proposal:	Prior Approval Class O for a Prop x residential units (Class C3)	osed Chan	ge of Use of a l	ouilding from Offic	e Use (Class B1(a)) to 29
Application No:	HGY/2021/0899	Officer:	Samuel Uff		
Decision:	PN REFUSED			Decision Date:	28/04/2021
Location:	Roeder House Vale Road N4 1	QE			
Proposal:	Prior Approval Class O for a Properties of the properties of the create 29 residential units (Class		ge of Use of a l	ouilding from Offic	e Use (Class B1(a)) to
PNE Applicat	tions Decided: 7				
Application No:	HGY/2021/0620	Officer:	Laina Levass	or	
Decision:	PN REFUSED			Decision Date:	07/04/2021
Location:	86 Ferndale Road N15 6UQ				
Proposal:	Erection of a single storey extensi for which the maximum height wo				
Application No:	HGY/2021/0621	Officer:	Laina Levass	or	
Decision:	PN REFUSED			Decision Date:	07/04/2021
Location:	86 Ferndale Road N15 6UQ				
Proposal:	Erection of a single storey extensi for which the maximum height wo				

		Page 2	16		
London Borough of H List of applications de	laringey ecided under delegated powers between	05/04/2	2021 and 21/05/20	21	Page 38 of 55
Application No:	HGY/2021/0681	Officer:	Laina Levass	or	
Decision:	PN NOT REQ			Decision Date:	07/04/2021
Location:	7 Barry Avenue N15 6AD				
Proposal:	Erection of single storey extension which the maximum height would				
Application No:	HGY/2021/0703	Officer:	Laina Levass	or	
Decision:	PN REFUSED			Decision Date:	07/04/2021
Location:	90 Ferndale Road N15 6UQ				
Proposal:	Erection of single storey extension which the maximum height would				
Application No:	HGY/2021/0739	Officer:	Laina Levass	or	
Decision:	PN NOT REQ			Decision Date:	21/04/2021
Location:	94 Fairview Road N15 6TP				
Proposal:	Erection of single storey extension 5.6m/6m, for which the maximum 3m.				
Application No:	HGY/2021/0980	Officer:	Laina Levass	or	
Decision:	PN REFUSED			Decision Date:	18/05/2021
Location:	9 Grovelands Road N15 6BT				
Proposal:	Erection of a single storey extension for which the maximum height wo				
Application No:	HGY/2021/1023	Officer:	Kwaku Bossn	nan-Gyamera	
Decision:	PN REFUSED			Decision Date:	06/05/2021
Location:	25 Grovelands Road N15 6BT				
Proposal:	Application to determine if prior ap construction of additional storeys. (England) Order 2015 (as amende	Town and	Country Planni	ng (General Perm	
ES Applicat	ions Decided: 5				
Application No:	HGY/2020/0389	Officer:	Samuel Uff		
Decision:	GTD			Decision Date:	20/05/2021
Location:	Templeton Hall and Garages Adja	cent to 52	Templeton Ro	ad N15 6RU	
Proposal:	Approval of details pursuant to co HGY/2016/2621.	ndition 20 (Hard & Soft La	ndscaping) attach	ned to planning permission
Application No:	HGY/2020/2070	Officer:	Samuel Uff		
Decision:	GTD			Decision Date:	12/05/2021
Location:	Templeton Hall and Garages Adja	cent to 52	Templeton Ro	ad N15 6RU	
Proposal:	Approval of details reserved by a HGY/2016/2621	condition 9	(Travel Plan) a	ittached to plannir	ng permission
Application No:	HGY/2020/2276	Officer:	Samuel Uff		
Decision:	GTD			Decision Date:	12/05/2021
Location:	Templeton Hall and Garages Adja	cent to 52	Templeton Ro	ad N15 6RU	
Proposal:	Approval of details reserved by a planning permission HGY/2016/20		(contaminated	land parts (b) and	d (c) only) attached to

		Page	e 217			
London Borough of H List of applications do	laringey ecided under delegated powers between	05/04/:	2021 and 21/05/2021			Page 39 of 55
Application No:	HGY/2021/0031	Officer:	Roland Sheldon			
Decision:	GTD		Dec	sision Date:	19/05/2021	
Location:	Sainsbury's Supermarket Willia	mson Road	N4 1UJ			
Proposal:	Partial discharge (details in suppo Design) of planning permission H			tion) of cond	ition 6 (Secur	ed by
Application No:	HGY/2021/1131	Officer:	Philip Elliott			
Decision:	GTD		Dec	sision Date:	21/05/2021	
Location:	Land to the North of Ermine Roa	ad N15				
Proposal:	Approval of details pursuant to co permission HGY/2020/2794.	ndition 13 (revised Flood Risk A	Assessment)	attached to p	lanning
Total Application	s Decided for Ward: 39					
WARD: Stroud	Green					
CLDE Applicat	tions Decided: 2					
Application No:	HGY/2021/0838	Officer:	Mercy Oruwari			
Decision:	GTD		Dec	sision Date:	26/04/2021	
Location:	Flat 1 3 Scarborough Road N4	4LX				
Proposal:	Certificate of lawfulness for the ex	kisting use o	of a 3-6 person HMC) in Flat 1.		
Application No:	HGY/2021/0839	Officer:	Mercy Oruwari			
Decision:	GTD		Dec	sision Date:	26/04/2021	
Location:	Flats 3 and 4 3 Scarborough Ro	ad N4 4LX				
Proposal:	Certificate of lawfulness for the ex	cisting use o	of flats 3 and 4 as se	elf-contained	units.	
CLUP Applicat	ions Decided: 2					
Application No:	HGY/2021/0995	Officer:	Neil McClellan			
Decision:	PERM DEV		Dec	sision Date:	07/04/2021	
Location:	44 Nelson Road N8 9RU					
Proposal:	Certificate of Lawfulness for a pro the installation of four new roofligl			ng a dormer	extension to t	he rear and
Application No:	HGY/2021/1011	Officer:	Neil McClellan			
Decision:	PERM DEV		Dec	sision Date:	08/04/2021	
Location:	117 Mayfield Road N8 9LN					
Proposal:	Certificate of Lawfulness for the p main rear roof and outrigger and t					is to the
FUL Applicat	ions Decided: 13					
Application No:	HGY/2021/0601	Officer:	Samuel Uff			
Decision:	REF		Dec	sision Date:	13/04/2021	
Location:	The Heights Mount View Road	N4 4JU				
Proposal:	Roof extension to create a one be forecourt.	edroom flat,	in conjunction with a	alterations to	existing build	ling and

	F	Page 2	18	
London Borough of H List of applications de	laringey ecided under delegated powers between	05/04/	2021 and 21/05/2021	Page 40 of 55
Application No:	HGY/2021/0639	Officer:	Tania Skelli	
Decision:	GTD		Decision Da	te: 20/04/2021
Location:	18 Cornwall Road N4 4PH			
Proposal:	Erection of side and rear ground fl	oor extens	ions	
Application No:	HGY/2021/0641	Officer:	Tania Skelli	
Decision:	GTD		Decision Da	te: 20/04/2021
Location:	18 Cornwall Road N4 4PH			
Proposal:	Formation of two dormers to rear r	oofslope		
Application No:	HGY/2021/0675	Officer:	Matthew Gunning	
Decision:	GTD		Decision Da	te: 29/04/2021
Location:	Flat A 86 Ferme Park Road N8 9)SD		
Proposal:	Ground floor rear and side extensi	on and inte	ernal alterations.	
Application No:	HGY/2021/0728	Officer:	Kwaku Bossman-Gyamera	
Decision:	GTD		Decision Da	te: 26/04/2021
Location:	Ground Floor Flat A 43 Mount Ple	easant Villa	as N4 4HA	
Proposal:	Formation of rear outbuilding (sma	all timber g	arden office/studio)	
Application No:	HGY/2021/0770	Officer:	Mercy Oruwari	
Decision:	GTD		Decision Da	te: 23/04/2021
Location:	Flat A 87 Woodstock Road N4 3	EU		
Proposal:	Replacement of timber framed win rear of the upper floor maisonette	ndows for r	ew timber framed double-gla	zed windows to the front and
Application No:	HGY/2021/0808	Officer:	Laurence Ackrill	
Decision:	GTD		Decision Da	te: 06/05/2021
Location:	60 Victoria Road N4 3SL			
Proposal:	Construction of a single storey rea	ir extensio	n and associated roof terrace	at first floor.
Application No:	HGY/2021/0812	Officer:	Tania Skelli	
Decision:	REF		Decision Da	te: 04/05/2021
Location:	31 Ferme Park Road N4 4EB			
Proposal:	External and internal alterations to flats.	facilitate t	he conversion of single dwell	ing into 5 x self-contained
Application No:	HGY/2021/0922	Officer:	Samuel Uff	
Decision:	GTD		Decision Da	te: 10/05/2021
Location:	Flat A 20 Nelson Road N8 9RU			
Proposal:	Erection of single storey rear exter	nsion.		
Application No:	HGY/2021/0937	Officer:	Matthew Gunning	
Decision:	GTD		Decision Da	te: 13/05/2021
Location:	137 Mount View Road N4 4JH			
Proposal:	Attic conversion with associated re to the rear elevaiton.	ear dormer	s and rooflights and ground f	loor exension and alterations

		Page	e 219		
London Borough of H List of applications de	laringey ecided under delegated powers between	05/04/2	2021 and 21/05/20	021	Page 41 of 55
Application No:	HGY/2021/0942	Officer:	Matthew Gun	ning	
Decision:	GTD			Decision Date:	10/05/2021
Location:	86 Upper Tollington Park N4 4N	۱B			
Proposal:	Side and rear extensions to grour associated internal and external a		involving remov	val of existing rear	r extension with
Application No:	HGY/2021/1018	Officer:	Samuel Uff		
Decision:	GTD			Decision Date:	18/05/2021
Location:	45 Lancaster Road N4 4PJ				
Proposal:	Erection of a ground floor rear ext	ension and	raised terrace		
Application No:	HGY/2021/1062	Officer:	Laurence Ack	crill	
Decision:	GTD			Decision Date:	18/05/2021
Location:	40 Ferme Park Road N4 4ED				
Proposal:	Installation of solar panels, enlarg bicycle store and bin enclosure.	ement of re	ear dormer, inst	tallation of 2no.roo	oflights, construction of
ION Applicat	ions Decided: 2				
Application No:	HGY/2021/1109	Officer:	Tania Skelli		
Decision:	GTD			Decision Date:	12/05/2021
Location:	Flat A 109 Mount View Road N4	4JH			
Proposal:	Non-material amendment to plann removal of existing conservatory a side of the existing outrigger exter of exisitng outrigger and alteration addition of second new side windo	and side/reansion. Erections to rear el	ar wall and repl tion of addtiona evation openin	ace with pitched r al pitched roof side gs. Retention of e	oof rear extension to the e extension to other side xisting side window and
Application No:	HGY/2021/1267	Officer:	Laurence Ack	krill	
Decision:	GTD			Decision Date:	12/05/2021
Location:	76 Stapleton Hall Road N4 4QA	4			
Proposal:	Non-material amendment followin existing openings on the top floor, merging two existing windows into	, enlarging t	the size of one		
PO Applicat	ions Decided: 5				
Application No:	HGY/2021/0484	Officer:	Janey Zhao		
Decision:	GTD			Decision Date:	09/04/2021
Location:	40 Denton Road N8 9NS				
Proposal:	Rear Garden - Right Hand Side T systemic herbicide to stump to pre				l level as possible. Apply
Application No:	HGY/2021/0588	Officer:	Janey Zhao		
Decision:	GTD			Decision Date:	14/04/2021
Location:	Ground Floor Flat 7 Uplands Roa	ad N8 9NN	l		
Proposal:	Works to tree protected by an Are T1 Oak: prune to shape back and The length of the branches that an on the direction. The crown reduc branches that spread horizontally The requested works include Crow	reduce the re pruned v tion is expe	aries from about ected to be app	rox 1 -1.5m. It is t	he same as pruning

		Page 2	<u> </u>		
London Borough of H List of applications de	laringey ecided under delegated powers between	05/04/2	2021 and 21/05/2021	Page 42 of 5	
Application No:	HGY/2021/0615	Officer:	Janey Zhao		
Decision:	GTD		Decision Da	ate: 26/04/2021	
Location:	52 Denton Road N8 9NT				
Proposal:	T1 Ash Sapling- approximately close to the house.	7 metres in h	eight- Cut to ground level. T	he tree is self seeded and very	
Application No:	HGY/2021/0702	Officer:	Janey Zhao		
Decision:	REF		Decision Da	ate: 16/04/2021	
Location:	22 Denton Road N8 9NS				
Proposal:	Works to tree protected by an Area TPO T1 - Sycamore -Fell due to it having outgrown its position and the applicant being disabled and no longer being able to manage or afford the maintenance of the tree.				
Application No:	HGY/2021/0828	Officer:	Janey Zhao		
Decision:	GTD		Decision Da	ate: 12/05/2021	
Location:	Video Court Mount View Road	d N4 4SJ			
Proposal:	Works to trees protected by a T	PO.			
	(Works to trees 11, 12 and 34x2 s Decided for Ward: 24	2 to be consid	ered separately under a Se	ction 211 Notice)	
WARD: Tottenh	s Decided for Ward: 24 am Green	2 to be consid	ered separately under a Se	ction 211 Notice)	
WARD: Tottenh	s Decided for Ward: 24 am Green ions Decided: 2		· ·		
WARD: Tottenh	s Decided for Ward: 24 am Green ions Decided: 2 HGY/2021/0800		Kwaku Bossman-Gyamera	a	
WARD: Tottenh DV Applicat Application No: Decision:	s Decided for Ward: 24 am Green ions Decided: 2 HGY/2021/0800 GTD	Officer:	Kwaku Bossman-Gyamera Decision Da	a ate: 30/04/2021	
WARD: Tottenh ADV Applicat Application No: Decision: Location:	s Decided for Ward: 24 am Green tions Decided: 2 HGY/2021/0800 GTD Highways Land outside Apex H	Officer: ouse 820 Se	Kwaku Bossman-Gyamera Decision Da even Sisters Road N15 5PC	a ate: 30/04/2021 Q	
WARD: Tottenh DV Applicat Application No: Decision:	s Decided for Ward: 24 am Green ions Decided: 2 HGY/2021/0800 GTD	Officer: ouse 820 Se	Kwaku Bossman-Gyamera Decision Da even Sisters Road N15 5PC	a ate: 30/04/2021 Q	
WARD: Tottenh DV Applicat Application No: Decision: Location:	s Decided for Ward: 24 am Green tions Decided: 2 HGY/2021/0800 GTD Highways Land outside Apex H	Officer: louse 820 Se v screen, one o	Kwaku Bossman-Gyamera Decision Da even Sisters Road N15 5PC	a ate: 30/04/2021 Q	
WARD: Tottenh ADV Applicat Application No: Decision: Location: Proposal:	s Decided for Ward: 24 am Green tions Decided: 2 HGY/2021/0800 GTD Highways Land outside Apex H Two digital 75 inch LCD display	Officer: louse 820 Se v screen, one o	Kwaku Bossman-Gyamera Decision Da even Sisters Road N15 5PC on each side of the amende	a ate: 30/04/2021 Q ed InLink unit	
WARD: Tottenh ADV Applicat Application No: Decision: Location: Proposal: Application No:	s Decided for Ward: 24 am Green tions Decided: 2 HGY/2021/0800 GTD Highways Land outside Apex H Two digital 75 inch LCD display HGY/2021/0910	Officer: ouse 820 Se screen, one o Officer:	Kwaku Bossman-Gyamera Decision Da even Sisters Road N15 5PG on each side of the amende Emily Whittredge	a ate: 30/04/2021 Q ed InLink unit	
WARD: Tottenh ADV Applicat Application No: Decision: Location: Proposal: Application No: Decision:	s Decided for Ward: 24 am Green ions Decided: 2 HGY/2021/0800 GTD Highways Land outside Apex H Two digital 75 inch LCD display HGY/2021/0910 REF	Officer: ouse 820 Se screen, one o Officer: N15 5AA	Kwaku Bossman-Gyamera Decision Da even Sisters Road N15 5PC on each side of the amende Emily Whittredge Decision Da	a ate: 30/04/2021 Q ed InLink unit	
WARD: Tottenh Application No: Decision: Location: Proposal: Application No: Decision: Location: Proposal:	s Decided for Ward: 24 am Green tions Decided: 2 HGY/2021/0800 GTD Highways Land outside Apex H Two digital 75 inch LCD display HGY/2021/0910 REF 120A-122 West Green Road Installation of of 2 no. fascia sig	Officer: ouse 820 Se screen, one o Officer: N15 5AA	Kwaku Bossman-Gyamera Decision Da even Sisters Road N15 5PC on each side of the amende Emily Whittredge Decision Da	a ate: 30/04/2021 Q ed InLink unit	
WARD: Tottenh Application No: Decision: Location: Proposal: Application No: Decision: Location: Proposal: CLUP Applicat	s Decided for Ward: 24 am Green tions Decided: 2 HGY/2021/0800 GTD Highways Land outside Apex H Two digital 75 inch LCD display HGY/2021/0910 REF 120A-122 West Green Road Installation of of 2 no. fascia sig	Officer: ouse 820 Se screen, one o Officer: N15 5AA gns and 1 no.	Kwaku Bossman-Gyamera Decision Da even Sisters Road N15 5PC on each side of the amende Emily Whittredge Decision Da projecting sign.	a ate: 30/04/2021 Q ed InLink unit	
WARD: Tottenh Application No: Decision: Location: Proposal: Application No: Decision: Location: Proposal: CLUP Application No:	s Decided for Ward: 24 am Green tions Decided: 2 HGY/2021/0800 GTD Highways Land outside Apex H Two digital 75 inch LCD display HGY/2021/0910 REF 120A-122 West Green Road Installation of of 2 no. fascia sig	Officer: ouse 820 Se screen, one o Officer: N15 5AA gns and 1 no.	Kwaku Bossman-Gyamera Decision Da even Sisters Road N15 5PG on each side of the amende Emily Whittredge Decision Da projecting sign.	a ate: 30/04/2021 Q ed InLink unit ate: 16/04/2021	
WARD: Tottenh ADV Applicat Application No: Decision: Location: Proposal: Application No: Decision: Location: Proposal: CLUP Applicat Application No: Decision:	s Decided for Ward: 24 am Green ions Decided: 2 HGY/2021/0800 GTD Highways Land outside Apex H Two digital 75 inch LCD display HGY/2021/0910 REF 120A-122 West Green Road Installation of of 2 no. fascia sig	Officer: ouse 820 Se screen, one o Officer: N15 5AA gns and 1 no.	Kwaku Bossman-Gyamera Decision Da even Sisters Road N15 5PC on each side of the amende Emily Whittredge Decision Da projecting sign.	a ate: 30/04/2021 Q ed InLink unit ate: 16/04/2021	
WARD: Tottenh ADV Applicat Application No: Decision: Location: Proposal: Application No: Decision: Location: Proposal: CLUP Applicat Application No: Decision: Location:	s Decided for Ward: 24 am Green tions Decided: 2 HGY/2021/0800 GTD Highways Land outside Apex H Two digital 75 inch LCD display HGY/2021/0910 REF 120A-122 West Green Road Installation of of 2 no. fascia sig	Officer: ouse 820 Se screen, one o Officer: N15 5AA gns and 1 no. Officer:	Kwaku Bossman-Gyamera Decision Da even Sisters Road N15 5PG on each side of the amende Emily Whittredge Decision Da projecting sign. Mercy Oruwari Decision Da	a ate: 30/04/2021 2 ad InLink unit ate: 16/04/2021	
WARD: Tottenh ADV Applicat Application No: Decision: Location: Proposal: Application No: Decision: Location: Proposal: CLUP Applicat Application No: Decision:	s Decided for Ward: 24 am Green ions Decided: 2 HGY/2021/0800 GTD Highways Land outside Apex H Two digital 75 inch LCD display HGY/2021/0910 REF 120A-122 West Green Road Installation of of 2 no. fascia sig	Officer: ouse 820 Se screen, one o Officer: N15 5AA gns and 1 no. Officer:	Kwaku Bossman-Gyamera Decision Da even Sisters Road N15 5PG on each side of the amende Emily Whittredge Decision Da projecting sign. Mercy Oruwari Decision Da	a ate: 30/04/2021 2 ad InLink unit ate: 16/04/2021	
WARD: Tottenh ADV Applicat Application No: Decision: Location: Proposal: Application No: Decision: Location: Proposal: CLUP Applicat Application No: Decision: Location: Proposal:	s Decided for Ward: 24 am Green ions Decided: 2 HGY/2021/0800 GTD Highways Land outside Apex H Two digital 75 inch LCD display HGY/2021/0910 REF 120A-122 West Green Road Installation of of 2 no. fascia sig ions Decided: 1 HGY/2021/1046 PERM DEV 9 Spur Road N15 4AA Certificate of lawfulness for the	Officer: ouse 820 Se screen, one o Officer: N15 5AA gns and 1 no. Officer:	Kwaku Bossman-Gyamera Decision Da even Sisters Road N15 5PG on each side of the amende Emily Whittredge Decision Da projecting sign. Mercy Oruwari Decision Da	a ate: 30/04/2021 2 ad InLink unit ate: 16/04/2021	
WARD: Tottenh DV Applicat Application No: Decision: Location: Proposal: Application No: Decision: Location: Proposal: LUP Applicat Application No: Decision: Location: Proposal:	s Decided for Ward: 24 am Green ions Decided: 2 HGY/2021/0800 GTD Highways Land outside Apex H Two digital 75 inch LCD display HGY/2021/0910 REF 120A-122 West Green Road Installation of of 2 no. fascia sig ions Decided: 1 HGY/2021/1046 PERM DEV 9 Spur Road N15 4AA Certificate of lawfulness for the extension - proposed use	Officer: ouse 820 Se screen, one o Officer: N15 5AA gns and 1 no. Officer: replacment o	Kwaku Bossman-Gyamera Decision Da even Sisters Road N15 5PG on each side of the amende Emily Whittredge Decision Da projecting sign. Mercy Oruwari Decision Da	a ate: 30/04/2021 2 ad InLink unit ate: 16/04/2021	

Location: 37 Roslyn Road N15 5JB

Proposal: Formation of rear roof extension, insertion of a roof window and replacement of roof tiles with traditional slates to front roof slope.

		Page	e 221	
London Borough of H List of applications de	laringey ecided under delegated powers between	05/04/2	2021 and 21/05/2021	Page 43 of 55
Application No:	HGY/2021/0278	Officer:	Gareth Prosser	
Decision:	REF		Decision Date:	14/04/2021
Location:	64 Roslyn Road N15 5ET			
Proposal:	Changes to front elevation and rec	developme	nt of 64 Roslyn Road into two se	eparate dwellings.
Application No:	HGY/2021/0571	Officer:	Kwaku Bossman-Gyamera	
Decision:	GTD		Decision Date:	09/04/2021
Location:	23 Summerhill Road N15 4HF			
Proposal:	Proposed 2nd floor extension abo ground floor side WC with new La side flush conservation roof light. I and replaced with new rendered fi garden.	undry. Lof Existing pe	t conversion to create new Study bble dash finish to rear and side	y/ Snug with associated extension to be removed
Application No:	HGY/2021/0605	Officer:	Mercy Oruwari	
Decision:	GTD		Decision Date:	15/04/2021
Location:	Flat A 10 Grove Park Road N15	4SN		
Proposal:	Erection of a single storey rear ex	tension.		
Application No:	HGY/2021/0711	Officer:	Sarah Madondo	
Decision:	GTD		Decision Date:	20/04/2021
Location:	Flat A 82 Tynemouth Road N15	4AX		
Proposal:	Rear L-shaped dormer with roof lig	ghts on fror	nt slope. No change of use.	
Application No:	HGY/2021/0733	Officer:	Roland Sheldon	
Decision:	REF		Decision Date:	26/04/2021
Location:	Flat A 80 Elmar Road N15 5DJ			
Proposal:	Replacement of existing roof with windows, erection of roof extensio associated increased height of sid	n above ex	kisting two-storey rear wing, rais	
Application No:	HGY/2021/0736	Officer:	Kwaku Bossman-Gyamera	
Decision:	REF		Decision Date:	14/04/2021
Location:	57-59 West Green Road N15 5	DA		
Proposal:	Erection of a single storey ground	floor rear e	extension (Retrospective)	
Application No:	HGY/2021/0744	Officer:	Kwaku Bossman-Gyamera	
Decision:	GTD		Decision Date:	29/04/2021
_ocation:	206 High Road N15 4NP			
Proposal:	Replacement of the property's exis windows.	sting front a	and side elevation windows with	new timber framed
Application No:	HGY/2021/0794	Officer:	Gareth Prosser	
Decision:	GTD		Decision Date:	08/04/2021
_ocation:	77 Elmar Road N15 5DH			
			n to include - Bi-folding doors &	

London Borough of H List of applications de	laringey ecided under delegated powers between	05/04/2	2021 and 21/05/2021	Page 44 of 5
Application No:	HGY/2021/0821	Officer:	Christopher Smith	
Decision:	GTD		Decision Date:	09/04/2021
Location:	65 Braemar Road N15 5HA			
Proposal:	Ground floor rear extension			
Application No:	HGY/2021/0935	Officer:	Gareth Prosser	
Decision:	GTD		Decision Date:	26/04/2021
Location:	Unit 4b Tottenham Hale Retail P	ark Broad L	ane N15 4QD	
Proposal:	The installation of plant equipme	nt to foodsto	re.	
Application No:	HGY/2021/0965	Officer:	Kwaku Bossman-Gyamera	
Decision:	GTD		Decision Date:	17/05/2021
Location:	86 Beaconsfield Road N15 4S	\$J		
Proposal:	Conversion of the existing dwelli including storey side extension 8			ed and 1 x 3 bed
Application No:	HGY/2021/1013	Officer:	Gareth Prosser	
Decision:	GTD		Decision Date:	14/05/2021
Location:	30 Beaconsfield Road N15 4S	\$J		
Proposal:	Erection of single storey rear ext	ension.		
Application No: Decision:	HGY/2021/1055 GTD	Officer:	Christopher Smith Decision Date:	20/05/2021
Decision:	GTD		Decision Date:	20/05/2021
Location:	423-435 West Green Road N	15 3PJ		
Proposal:	Non-material amendment followi elevation of block A to meet acce			/1806 to amend the rear
NC Applicat	ions Decided: 1			
Application No:	HGY/2020/3223	Officer:	Gareth Prosser	
Decision:	PN GRANT		Decision Date:	11/05/2021
Location:	Grove Court 11 Markfield Road	N15 4QA		
Proposal:	Application to determine if prior a blocks of flats.Town and Country amended) - Schedule 2, Part 20,	Planning (G		
ES Applicat	ions Decided: 7			
Application No:	HGY/2020/2755	Officer:	Christopher Smith	
Decision:	GTD		Decision Date:	12/05/2021
Location:	52-68 Stamford Road N15 4P	Z		
Proposal:	Approval of details pursuant to c HGY/2019/1401.	ondition 10 (piling method statement) attache	d to planning permission
Application No:	HGY/2020/2829	Officer:	Gareth Prosser	
	GTD		Decision Date:	14/04/2021
Decision:				
Decision: Location:	Public House 125-127 West Gr	een Road N	15 5DE	

		Pag	e 223	
London Borough of H List of applications de	laringey ecided under delegated powers between	05/04/	2021 and 21/05/2021	Page 45 of 55
Application No:	HGY/2020/3057	Officer:	Mercy Oruwari	
Decision:	GTD		Decision Date:	14/04/2021
Location:	16 Hale Gardens N17 9LY			
Proposal:	Approval of details pursuant to co consent HGY/2019/0167	ndition 5 (C	Contractor's Method Statement) a	attached to planning
Application No:	HGY/2021/0171	Officer:	Mercy Oruwari	
Decision:	GTD		Decision Date:	14/04/2021
Location:	16 Hale Gardens N17 9LY			
Proposal:	Approval of details pursuant to co consent HGY/2019/0167.	ndition 3 (E	Details of all external materials) a	ttached to planning
Application No:	HGY/2021/0672	Officer:	Matthew Gunning	
Decision:	GTD		Decision Date:	23/04/2021
Location:	25 Jansons Road N15 4JU			
Proposal:	Approval of details pursuant to co HGY/2020/2143 & HGY/2019/166	· ·	andscaping) attached to planning	g permission
Application No:	HGY/2021/0673	Officer:	Matthew Gunning	
Decision:	GTD		Decision Date:	23/04/2021
Location:	25 Jansons Road N15 4JU			
Proposal:	Approval of details pursuant to co HGY/2020/2143 & HGY/2019/166		efuse storage) attached to plann	ing permission
Application No:	HGY/2021/0674	Officer:	Matthew Gunning	
Decision:	GTD		Decision Date:	23/04/2021
Location:	25 Jansons Road N15 4JU			
Proposal:	Approval of details pursuant to co HGY/2020/2143 & HGY/2019/166	•	ike storage) attached to planning	g permission

Total Applications Decided for Ward: 25

WARD: Tottenham Hale

ADV Applicati	ions Decided: 2	
Application No:	HGY/2021/0487 Offic	er: Martin Cowie
Decision:	GTD	Decision Date: 08/04/2021
Location:	Ferry Island and North Island Station R	bad N17 9FR
Proposal:		nd the Ferry Island site (Plot B) and land within the adjacent Hale Centre development planning permission (LPA ref:
Application No:	HGY/2021/0596 Offic	er: Martin Cowie
Decision:	GTD	Decision Date: 21/04/2021
Location:	Land adjacent to Watermead Way N17	
Proposal:		lings along Watermead Way frontage of the Ashley Road East n Hale Centre development planning permission (LPA ref:

CLUP Applications Decided: 2

London Borough of H List of applications de	laringey ecided under delegated powers between	05/04/	2021 and 21/05/2021		Page 46 o
Application No:	HGY/2021/1044	Officer:			
Decision:	PERM DEV		De	ecision Date:	14/04/2021
Location:	34 Dowsett Road N17 9DD				
Proposal:	Certificate of lawfulness for the in	stallation of	rear roof light		
Application No:	HGY/2021/1311	Officer:	Emily Whittredge		
Decision:	PERM DEV		De	ecision Date:	12/05/2021
Location:	99 Rosebery Avenue N17 9SE				
Proposal:	Certificate of Lawfulness for the e front roof lights.	erection of r	ear dormer and out	rigger roof ex	tensions and installatior
	ions Decided: 5				
Application No:	HGY/2020/0421	Officer:	Neil McClellan		
Decision:	REF		De	ecision Date:	19/05/2021
Location:	121 Lansdowne Road N17 0NI	N			
Proposal:	Subdivision of the existing proper	ty into 2 fla	S.		
Application No:	HGY/2020/3198	Officer:	Emily Whittredge		
Decision:	GTD		De	ecision Date:	30/04/2021
Location:	39 Argyle Road N17 0BE				
Proposal:	Erection of single storey rear exte	ension (retro	ospective)		
Application No:	HGY/2021/0288	Officer:	Kwaku Bossman-	-Gyamera	
Decision:	GTD		De	ecision Date:	20/04/2021
Location:	474 High Road N17 9JF				
Proposal:	Proposed change of use from sui extraction equipment to rear.	generis be	tting shop to Class	E (b) use toge	ether with siting of
Application No:	HGY/2021/0372	Officer:	Kwaku Bossman-	-Gyamera	
Decision:	GTD		De	ecision Date:	05/05/2021
Location:	12 Fairbanks Road N17 9JH				
Proposal:	Construction of a first floor side a self-contained flats consisting of (2-person flat on the first floor).				
Application No:	HGY/2021/1021	Officer:	Emily Whittredge		
Decision:	GTD		De	ecision Date:	10/05/2021
Location:	99 Rosebery Avenue N17 9SE				
Proposal:	Erection of single storey rear exte	ension and i	nstallation of front	roof lights.	
	ione Decided: 1				
ION Applicat Application No:	ions Decided: 1 HGY/2021/1149	Officer [.]	Martin Cowie		
Decision:	GTD			ecision Date:	21/05/2021
Location:	Strategic Development Partnersh	in (SDP) Si			
Proposal:	East and Ashley Road West Stat Application for non-material amer				
г төрөзаг.	Hale Centre redevelopment plann Amendments include minor extern cladding panels.	ning permis	sion (ref. HGY/2018	8/2223) dated	27 March 2019.

			Page	225	
	Borough of Happlications de	laringey ecided under delegated powers between	05/04/2	2021 and 21/05/2021	Page 47 of 55
PNC	Applicat	ions Decided: 1			
Applic	ation No:	HGY/2021/0909	Officer:	Gareth Prosser	
Decisi	ion:	PN REFUSED		Decision Date:	16/04/2021
Locati	on:	28-39 Bronhill Terrace N17 0	LN		
Propo	sal:	Application to determine if prior buildings in commercial or mixe additional dwellings. Town and 2015 (as amended) - Schedule	d use - Two s Country Plann	torey roof extension above prin ning (General Permitted Develo	cipal building to create 8
PNE	Applicat	ions Decided: 1			
Applic	ation No:	HGY/2021/0650	Officer:	Laina Levassor	
Decisi	ion:	PN NOT REQ		Decision Date:	07/04/2021
Locati	on:	8 Baronet Grove N17 0LX			
Propo	sal:	Erection of a single storey exter for which the maximum height v			
RES	Applicat	ions Decided: 20			
Applic	ation No:	HGY/2020/0883	Officer:	Martin Cowie	
Decisi	ion:	GTD		Decision Date:	14/05/2021
Locati	on:	Hale Wharf Ferry Lane N17			
Propo	sal:	Approval of details pursuant to authorised A3/A4/A5 use) attack discharge.			
Applic	ation No:	HGY/2020/2872	Officer:	Martin Cowie	
Decisi	ion:	GTD		Decision Date:	13/04/2021
Locati	on:	Hale Wharf Ferry Lane N17 S	9NF		
Propo	sal:	Approval of details pursuant to the Hale Wharf Hybrid Planning			
Applic	ation No:	HGY/2020/3062	Officer:	Tobias Finlayson	
Decisi	ion:	GTD		Decision Date:	16/04/2021
Locati	on:	Land north of Monument Way	and South of	Fairbanks Road N17	
Propo	sal:	Approval of details (piling metho permission HGY/2016/2184 and HGY/2018/0050.			
Applic	ation No:	HGY/2021/0346	Officer:	Christopher Smith	
Decisi	ion:	GTD		Decision Date:	09/04/2021
Locati	on:	2 Lansdowne Road N17 9XE	E		
Propo	sal:	Approval of details pursuant to permission HGY/2014/0373	condition 5 (M	lethod of Construction Stateme	nt attached to planning
Applic	ation No:	HGY/2021/0347	Officer:	Christopher Smith	
Decisi	ion:	GTD		Decision Date:	13/04/2021
Locati	on:	2 Lansdowne Road N17 9XE	E		
Propo	sal:	Approval of details pursuant to to planning permission HGY/20		anagement of demolition and c	construction dust) attached

	F	Page 2	26		
London Borough of H List of applications do	laringey ecided under delegated powers between	05/04/	2021 and 21/05/20	21	Page 48 of 55
Application No:	HGY/2021/0474	Officer:	Martin Cowie		
Decision:	GTD			Decision Date:	12/04/2021
Location:	1 Station Square Station Road	N17 9JZ			
Proposal:	Approval of details pursuant to cor permission HGY/2016/3932.	ndition 5 (h	nard and soft lar	ndscape works) a	ttached to planning
Application No:	HGY/2021/0490	Officer:	Philip Elliott		
Decision:	GTD			Decision Date:	20/05/2021
Location:	Berol Yard Ashley Road N17 9L	J			
Proposal:	Approval of details pursuant to Co planning permission ref. HGY/201 ref. HGY/2020/1755				
Application No:	HGY/2021/0492	Officer:	Philip Elliott		
Decision:	GTD			Decision Date:	21/05/2021
Location:	Berol Yard Ashley Road N17 9L	J			
Proposal:	Approval of details pursuant to Co permission ref. HGY/2017/2044 to HGY/2020/1755.				
Application No:	HGY/2021/0496	Officer:	Philip Elliott		
Decision:	GTD			Decision Date:	14/05/2021
Location:	Berol Yard Ashley Road N17 9L	J			
Proposal:	Approval of details pursuant to Co permission ref. HGY/2017/2044 to HGY/2020/1755.				
Application No:	HGY/2021/0501	Officer:	Philip Elliott		
Decision:	GTD			Decision Date:	09/04/2021
Location:	Ashley Gardens Ashley Road N	17 9LJ			
Proposal:	Approval of details pursuant to Co approval of non-material amendme 1 only.				
Application No:	HGY/2021/0502	Officer:	Philip Elliott		
Decision:	GTD			Decision Date:	09/04/2021
Location:	Ashley Gardens Ashley Road N	17 9LJ			
Proposal:	Approval of details pursuant to Co (Landscaping (details) [Berol Link]				
Application No:	HGY/2021/0504	Officer:	Philip Elliott		
Decision:	GTD			Decision Date:	12/04/2021
Location:	Ashley Gardens Ashley Road N	17 9LJ			
Proposal:	Approval of details pursuant to con permission HGY/2019/2804. This				
Application No:	HGY/2021/0729	Officer:	Martin Cowie		
Decision:	GTD			Decision Date:	13/04/2021
Location:	1 Station Square Station Road	N17 9JZ			
Proposal:	Approval of details pursuant to Co planning application reference HG on 10.08.2017				

London Borough of H List of applications de	laringey ecided under delegated powers between	Page	2021 and 21/05/2021	Page 49 of s
Application No:	HGY/2021/0777	Officer:	Martin Cowie	
Decision:	GTD		Decision Date:	12/05/2021
Location:	1 Station Square Station Road			
Proposal:	Approval of details pursuant to Co HGY/2016/3932 relating to develo			
Application No:	HGY/2021/0886	Officer:	Sarah Madondo	
Decision:	GTD		Decision Date:	30/04/2021
Location:	166-168 Shelbourne Road N17	7 9YA		
Proposal:	Approval of details reserved by a application ref: HGY/2020/3093	condition 3	(Method of Construction Statem	nent) attached to planning
Application No:	HGY/2021/0892	Officer:	Kwaku Bossman-Gyamera	
Decision:	GTD		Decision Date:	10/05/2021
Location:	22-24 Scales Road N17 9HA			
Proposal:	Approval of details pursuant to co HGY/2020/1809.	ondition 3 (E	external Materials) attached to pl	anning permission
Application No:	HGY/2021/0966	Officer:	Roland Sheldon	
Decision:	GTD		Decision Date:	13/05/2021
Location:	4-6 Poynton Road N17 9SL			
Proposal:	Details pursuant to conditions 3 (and recycling storage) of planning			6 (landscaping) and 6 was
Application No:	HGY/2021/1150	Officer:	Martin Cowie	
Decision:	GTD		Decision Date:	14/05/2021
Location:	Hale Wharf Ferry Lane N17 9N	IF		
Proposal:	Application for the partial approva Hybrid Planning Permission (HW unit at Block A.			
Application No:	HGY/2021/1167	Officer:	Martin Cowie	
Decision:	GTD		Decision Date:	21/05/2021
Location:	Tottenham Hale Bus Station Fe	rry Lane N ²	17 9FR	
Proposal:	Application for the approval of de Hale Bus Station Planning Permis			
Application No:	HGY/2021/1323	Officer:	Robbie McNaugher	
Decision:	GTD		Decision Date:	18/05/2021
Location:	Premier Inn Station Road N17	9LR		
Proposal:	Approval of details pursuant to co HGY/2014/0498	ondition 12 (BREEAM) attached to planning	permission
otal Application	s Decided for Ward: 32			
WARD: West Gr				
LDE Applicat	ions Decided: 1			
Application No:	HGY/2021/0719	Officer:	Laina Levassor	
Decision:	GTD		Decision Date:	21/04/2021
Location:	11 Crescent Road N15 3LJ			
Proposal:	Certificate of Lawfulness for the e Class C4)	existing use	of 11 Crescent Road as a HMO	for 6 occupants (Use

London Borough of H			001 and 01/05/00	104	Page 50 of 55
List of applications de	ecided under delegated powers between	05/04/2	2021 and 21/05/20	J21	
LUP Applicat	ions Decided: 3				
Application No:	HGY/2021/1005	Officer:	Neil McClella	n	
Decision:	PERM DEV			Decision Date:	08/04/2021
Location:	6 Mannock Road N22 6AA				
Proposal:	Certificate of Lawfulness for the p main rear roof and outrigger and t				
Application No:	HGY/2021/1213	Officer:	Emily Whittre	dge	
Decision:	PERM DEV			Decision Date:	17/05/2021
Location:	31 Waldeck Road N15 3EL				
Proposal:	Certificate of Lawfulness for the e front roof lights.	rection of re	ear dormer and	l outrigger roof ext	ensions and installation of
Application No:	HGY/2021/1336	Officer:	Marco Zanell	i	
Decision:	PERM DEV			Decision Date:	18/05/2021
Location:	59 Mannock Road N22 6AB				
Proposal:	Certificate of lawfulness for the for front roof slope and erection of ou			roof slope, installa	tion of two rooflights in
UL Applicat	ions Decided: 8				
Application No:	HGY/2021/0568	Officer:	Kwaku Bossr	nan-Gyamera	
Decision:	GTD			Decision Date:	06/04/2021
Location:	166 Downhills Park Road N17	6BP			
Proposal:	Proposal is to split the existing pro including the sub-division of the re				and 1 x 3-bedroom,
Application No:	HGY/2021/0622	Officer:	Sarah Mador	ido	
Decision:	GTD			Decision Date:	21/05/2021
Location:	270 Boundary Road N22 6AJ				
Proposal:	Conversion of property into a 7 ro infill, rear and loft extensions.	om/ 11 pers	sons (HMO) ind	cluding erection of	a two-storey side, side
Application No:	HGY/2021/0784	Officer:	Samuel Uff		
Decision:	GTD			Decision Date:	10/05/2021
Location:	1 Wilmot Road N17 6LH				
Proposal:	Single storey rear extension				
Application No:	HGY/2021/0844	Officer:	Mercy Oruwa	ıri	
Decision:	GTD			Decision Date:	06/05/2021
Location:	First Floor Flat 38 Carlingford Ro	ad N15 3E	ΕH		
Proposal:	Erection of a rear dormer and con	struction of	a roof terrace		
Application No:	HGY/2021/0847	Officer:	Mercy Oruwa	ıri	
Decision:	GTD			Decision Date:	10/05/2021
Location:	151 Higham Road N17 6NU				
Proposal:	Replacement of the single door ar and installation of 4 rooflights and				ed sliding/bi-folding doors

London Borough of H List of applications d	Haringey ecided under delegated powers between	05/04/2	2021 and 21/05/2021	Page 51 of
Application No:	HGY/2021/0880	Officer:	Laurence Ackrill	
Decision:	GTD		Decision Date:	21/04/2021
Location:	Ground Floor Flat 1 Rusper Road	1 N22 6QT		
Proposal:	Construction of a single storey gro outbuilding to replace existing.			e storey rear garden
Application No:	HGY/2021/0918	Officer:	Gareth Prosser	
Decision:	GTD		Decision Date:	20/04/2021
Location:	19C Crossfield Road N17 6AY			
Proposal:	The proposed erection of a roof/ lo facing roof-lights and solar panels.		on extension incorporating rear	facing dormers and front
Application No:	HGY/2021/1047	Officer:	Mercy Oruwari	
Decision:	GTD		Decision Date:	19/05/2021
Location:	5A Langham Place N15 3NA			
Proposal:	Installation of timber trellis on top of	of existing l	poundary wall and replacement	of existing gate.
ON Applicat	tions Decided: 1			
Application No:	HGY/2021/0994	Officer:	Emily Whittredge	
Decision:	GTD		Decision Date:	29/04/2021
Location:	211 Downhills Way N17 6AH			
Proposal:	Amendments to windows, doors a	nd externa	materials of the build approved	under HGY/2020/3068.
NE Applicat	tions Decided: 1			
Application No:	HGY/2021/0936	Officer:	Laina Levassor	
Decision:	PN REFUSED		Decision Date:	10/05/2021
Location:	11 Mannock Road N22 6AT			
Proposal:	Erection of single storey extension which the maximum height would l			
ES Applicat	tions Decided: 1			
Application No:	HGY/2021/0891	Officer:	Kwaku Bossman-Gyamera	
	GTD		Decision Date:	10/05/2021
Decision:				
	33 Stanmore Road N15 3PR			
Decision: Location: Proposal:	33 Stanmore Road N15 3PR Approval of details pursuant to cor Management Statement) attached			Condition 5 (Constructior
Location: Proposal:	Approval of details pursuant to cor			Condition 5 (Construction
Location: Proposal: otal Application	Approval of details pursuant to cor Management Statement) attached s Decided for Ward: 15			Condition 5 (Construction
Location: Proposal: otal Application WARD: White H	Approval of details pursuant to cor Management Statement) attached s Decided for Ward: 15			Condition 5 (Construction
Location: Proposal: otal Application WARD: White H	Approval of details pursuant to cor Management Statement) attached s Decided for Ward: 15 lart Lane	to plannin		Condition 5 (Construction
Location: Proposal: otal Application WARD: White H LDE Applicat	Approval of details pursuant to cor Management Statement) attached s Decided for Ward: 15 lart Lane tions Decided: 1	to plannin	g permission HGY/2019/2814.	Condition 5 (Construction
Location: Proposal: Dtal Application WARD: White H LDE Application No:	Approval of details pursuant to cor Management Statement) attached s Decided for Ward: 15 lart Lane tions Decided: 1 HGY/2021/0958	to plannin	g permission HGY/2019/2814.	

London Borough of I	Haringey	Page 2:	2021 and 21/05/2021	Page 52 of 5
List of applications d	lecided under delegated powers between	05/04/2	2021 and 21/05/2021	
Application No:	HGY/2021/0361	Officer:	Emily Whittredge	
Decision:	REF		Decision Date: 09/04	/2021
Location:	1 Mayfair Gardens N17 7LP			
Proposal:	Erection of first floor rear extension	on		
Application No:	HGY/2021/0549	Officer:	Mercy Oruwari	
Decision:	GTD		Decision Date: 06/04	/2021
Location:	4 Fenton Road N17 7JR			
Proposal:	Demolition and replacement of th rear garden.	ie existing si	ngle storey rear extension adjacent to N	lo.2 Fenton Road
Application No:	HGY/2021/0688	Officer:	Emily Whittredge	
Decision:	REF		Decision Date: 19/04	/2021
Location:	11 Balliol Road N17 7NY			
Proposal:			d casement windows with PVCu double Cu doors. Replacement of timber soffits	
Application No:	HGY/2021/0690	Officer:	Emily Whittredge	
Decision:	GTD		Decision Date: 22/04	/2021
Location:	232 Tower Gardens Road N17	7QE		
Proposal:	Erection of a single storey extens	sion, and loft	conversion with rear roof lights	
Application No:	HGY/2021/0720	Officer:	Laina Levassor	
Decision:	REF		Decision Date: 07/04	/2021
Location:	22 Mayfair Gardens N17 7LP			
Proposal:	Construction of rear roof extension	on to facilitat	e loft conversion.	
Application No:	HGY/2021/0914	Officer:	Emily Whittredge	
Decision:	GTD		Decision Date: 30/04	/2021
Location:	7 Morteyne Road N17 7DD			
Proposal:	Erection of single storey rear exte	ension		
Application No:	HGY/2021/1078	Officer:	Emily Whittredge	
Decision:	GTD		Decision Date: 18/05	/2021
Location:	135 Risley Avenue N17 7HN			
Proposal:	Installation of rear roof lights to fa	acilitate loft c	onversion.	
ON Applica	tions Decided: 1			
Application No:	HGY/2021/1067	Officer:	Laurence Ackrill	
Decision:	GTD	-	Decision Date: 27/04	/2021
Location:	555 White Hart Lane N17 7RP)		
Proposal:			planning permission HGY/2020/0635 ir	volvina the

List of applications d	Haringey ecided under delegated powers between	05/04/2	2021 and 21/05/2021	Page 53 of
Application No:	HGY/2021/0775	Officer:	Laurence Ackrill	
Decision:	PN GRANT		Decision Date:	16/04/2021
Location:	Unit 3-5a 550 White Hart Lane 1	N17 7BF		
Proposal:	Prior approval for proposed install	lation of So	lar Photovoltaics (PV) equipme	nt to the roof
RES Applicat	tions Decided: 1			
Application No:	HGY/2021/0677	Officer:	Tobias Finlayson	
Decision:	GTD		Decision Date:	12/05/2021
Location:	500 White Hart Lane N17 7NA			
Proposal:	Approval of details pursuant to co permission HGY/2018/0047	ndition 13 (Biodiversity Enhancement Stra	tegy) attached to planning
	tions Decided: 1			
Application No:	HGY/2021/0895	Officer:	Kwaku Bossman-Gyamera	
Decision:	REF		Decision Date:	12/05/2021
Location:	Corner of Gospatrick Road and	Waltheof G	ardens N17 7EA	
	s Decided for Ward: 12			
WARD: Woodsi				
WARD: Woodsi	ide	Officer:	Mercy Oruwari	
WARD: Woodsi	ide tions Decided: 4	Officer:	Mercy Oruwari Decision Date:	19/04/2021
WARD: Woodsi	ide tions Decided: 4 HGY/2021/0660	Officer:	-	19/04/2021
WARD: Woodsi CLUP Applicat Application No: Decision:	ide tions Decided: 4 HGY/2021/0660 PERM DEV	rmation of a	Decision Date:	
WARD: Woodsi CLUP Applicat Application No: Decision: Location:	ide tions Decided: 4 HGY/2021/0660 PERM DEV 17 Newnham Road N22 5SS Certificate of lawfulness for the fo	rmation of a	Decision Date:	
WARD: Woodsi CLUP Applicat Application No: Decision: Location: Proposal:	ide tions Decided: 4 HGY/2021/0660 PERM DEV 17 Newnham Road N22 5SS Certificate of lawfulness for the fo and Juliet balcony - proposed use	rmation of a	Decision Date: a rear dormer including the inse	rtion of 1 front rooflights
WARD: Woodsi CLUP Applicat Application No: Decision: Location: Proposal: Application No:	ide tions Decided: 4 HGY/2021/0660 PERM DEV 17 Newnham Road N22 5SS Certificate of lawfulness for the fo and Juliet balcony - proposed use HGY/2021/0996	rmation of a e. Officer:	Decision Date: a rear dormer including the inse Samuel Uff Decision Date:	rtion of 1 front rooflights
WARD: Woodsi CLUP Applicat Application No: Decision: Location: Proposal: Application No: Decision:	tions Decided: 4 HGY/2021/0660 PERM DEV 17 Newnham Road N22 5SS Certificate of lawfulness for the fo and Juliet balcony - proposed use HGY/2021/0996 PERM REQ	rmation of a o. Officer: d N22 8HF	Decision Date: a rear dormer including the inse Samuel Uff Decision Date:	rtion of 1 front rooflights
WARD: Woodsi CLUP Applicat Application No: Decision: Location: Proposal: Application No: Decision: Location:	tions Decided: 4 HGY/2021/0660 PERM DEV 17 Newnham Road N22 5SS Certificate of lawfulness for the fo and Juliet balcony - proposed use HGY/2021/0996 PERM REQ Public House 235-239 High Roa	rmation of a Officer: d N22 8HF sed wall an	Decision Date: a rear dormer including the inse Samuel Uff Decision Date:	rtion of 1 front rooflights
WARD: Woodsi CLUP Applicat Application No: Decision: Location: Proposal: Application No: Decision: Location: Proposal:	tions Decided: 4 HGY/2021/0660 PERM DEV 17 Newnham Road N22 5SS Certificate of lawfulness for the fo and Juliet balcony - proposed use HGY/2021/0996 PERM REQ Public House 235-239 High Roa Certificate of lawfulness for propo	rmation of a Officer: d N22 8HF sed wall an	Decision Date: a rear dormer including the inse Samuel Uff Decision Date:	ertion of 1 front rooflights
WARD: Woodsi CLUP Applicat Application No: Decision: Location: Proposal: Application No: Decision: Location: Proposal: Application No:	ide tions Decided: 4 HGY/2021/0660 PERM DEV 17 Newnham Road N22 5SS Certificate of lawfulness for the fo and Juliet balcony - proposed use HGY/2021/0996 PERM REQ Public House 235-239 High Roa Certificate of lawfulness for propo HGY/2021/1041	rmation of a Officer: d N22 8HF sed wall an	Decision Date: a rear dormer including the inse Samuel Uff Decision Date: d railing Emily Whittredge	ertion of 1 front rooflights 19/05/2021
WARD: Woodsi CLUP Applicat Application No: Decision: Location: Proposal: Application No: Decision: Location: Proposal: Application No: Decision:	ide tions Decided: 4 HGY/2021/0660 PERM DEV 17 Newnham Road N22 5SS Certificate of lawfulness for the fo and Juliet balcony - proposed use HGY/2021/0996 PERM REQ Public House 235-239 High Roa Certificate of lawfulness for propo HGY/2021/1041 PERM DEV	rmation of a Officer: d N22 8HF sed wall an Officer:	Decision Date: a rear dormer including the inse Samuel Uff Decision Date: d railing Emily Whittredge Decision Date:	ertion of 1 front rooflights 19/05/2021 14/04/2021
WARD: Woodsi CLUP Applicat Application No: Decision: Location: Proposal: Application No: Decision: Location: Proposal: Application No: Decision: Location: Location:	tions Decided: 4 HGY/2021/0660 PERM DEV 17 Newnham Road N22 5SS Certificate of lawfulness for the fo and Juliet balcony - proposed use HGY/2021/0996 PERM REQ Public House 235-239 High Roa Certificate of lawfulness for propo HGY/2021/1041 PERM DEV 5 Cumberland Road N22 7TD	rmation of a Officer: d N22 8HF sed wall an Officer: dormer loft	Decision Date: a rear dormer including the inse Samuel Uff Decision Date: d railing Emily Whittredge Decision Date:	ertion of 1 front rooflights 19/05/2021 14/04/2021
WARD: Woodsi CLUP Applicat Application No: Decision: Location: Proposal: Application No: Decision: Location: Proposal: Application No: Decision: Location: Proposal: Application No: Decision: Location: Proposal:	tions Decided: 4 HGY/2021/0660 PERM DEV 17 Newnham Road N22 5SS Certificate of lawfulness for the fo and Juliet balcony - proposed use HGY/2021/0996 PERM REQ Public House 235-239 High Roa Certificate of lawfulness for propo HGY/2021/1041 PERM DEV 5 Cumberland Road N22 7TD Certificate of Lawfulness for rear of	rmation of a Officer: d N22 8HF sed wall an Officer: dormer loft	Decision Date: a rear dormer including the inse Samuel Uff Decision Date: d railing Emily Whittredge Decision Date:	ertion of 1 front rooflights 19/05/2021 14/04/2021
WARD: Woodsi CLUP Applicat Application No: Decision: Location: Proposal: Application No: Decision: Location: Proposal: Application No: Decision: Location: Proposal: Application No: Decision:	ide tions Decided: 4 HGY/2021/0660 PERM DEV 17 Newnham Road N22 5SS Certificate of lawfulness for the fo and Juliet balcony - proposed use HGY/2021/0996 PERM REQ Public House 235-239 High Roa Certificate of lawfulness for propo HGY/2021/1041 PERM DEV 5 Cumberland Road N22 7TD Certificate of Lawfulness for rear of HGY/2021/1296	rmation of a Officer: d N22 8HF sed wall an Officer: dormer loft	Decision Date: a rear dormer including the inse Samuel Uff Decision Date: d railing Emily Whittredge Decision Date: conversion with front roof lights Christopher Smith	ertion of 1 front rooflights 19/05/2021 14/04/2021

London Borough of H List of applications de	laringey ecided under delegated powers between	05/04/2	2021 and 21/05/2021	Page 54 o
Application No:	HGY/2021/0570	Officer	Sarah Madondo	
Decision:	REF	Officer.	Decision Date:	14/04/2021
Location:	62 Arcadian Gardens N22 5AD		Decision Date.	14/04/2021
Proposal:	Change of use of property from a		3 use) to an 8 persons house in	multiple occupation (sui
roposal.	generis use) and the construction	• •	, ,	
Application No:	HGY/2021/0652	Officer:	Kwaku Bossman-Gyamera	
Decision:	GTD		Decision Date:	14/04/2021
Location:	38 Ellenborough Road N22 5H	4		
Proposal:	Single storey side extension			
Application No:	HGY/2021/0686	Officer:	Emily Whittredge	
Decision:	GTD		Decision Date:	11/05/2021
Location:	Flat A 26 Park Avenue N22 7EX			
Proposal:	Erection of white UPVC / Aluminiu	ım Lean to	Conservatory to the rear of the	property
Application No:	HGY/2021/0850	Officer:	Tobias Finlayson	
Decision:	GTD		Decision Date:	12/04/2021
_ocation:	9 Park View Gardens White Hart	Lane N22	5SH	
Proposal:	Proposed single storey rear exten	sion		
Application No:	HGY/2021/1179	Officer:	Gareth Prosser	
Decision:	GTD		Decision Date:	19/05/2021
_ocation:	94 Eldon Road N22 5EE			
[⊃] roposal:	Erection of single storey rear exte	nsion		
NE Applicat	ions Decided: 1			
Application No:	HGY/2021/0752	Officer:	Laina Levassor	
Decision:	PN NOT REQ		Decision Date:	21/04/2021
ocation:	12 The Crossway N22 5QS			
Proposal:	Erection of a single storey extensi for which the maximum height wo			
ES Applicat	ions Decided: 2		-	
Application No:	HGY/2021/0576	Officer:	Kwaku Bossman-Gyamera	
Decision:	GTD		Decision Date:	20/04/2021
_ocation:	Woodside House, Woodside Par	k High Roa	ad N22 8JZ	
^o roposal:	Approval of details pursuant to co (Parking Management Plan) attac			
Application No:	HGY/2021/0732		Kwaku Bossman-Gyamera	
Decision:	GTD		Decision Date:	26/04/2021
_ocation:	43 Eldon Road N22 5DX			
				to planning permission

London Borough of H List of applications de	Page 55 of 5		
Application No:	HGY/2021/0964	Officer: Kwaku Bossman-Gyamera	
Decision:	GTD	Decision Date:	13/05/2021
Location:	Elizabeth Blackwell House Prog	ress Way N22 5PB	
Proposal:	cabinets and the removal of 6 No	s and the installation of 6no new antennas, t . existing cabinets (6No. total remaining) and Development by telecoms operators)	
otal Application	s Decided for Ward: 13		

This page is intentionally left blank